









حضرة صاحب السمو امير البلاد الشيخ صباح الأحمد الجابر الصباح حفظه الله





سمو ولي العمد الشيخ نواف الأحمد الجابر الصباح حفظه الله





Contents

Introduction	5
Disclaimer	6
Terms and Definitions	7
Frequency Bands	13
Frequency Allocations	14
National Frequency Allocation & Assignments Table	20
Kuwait Footnotes	97
International Footnotes	115
Useful Abbreviations	208



Introduction

Having the objective to manage radio frequencies effectively and to safeguard their efficient utilization, since radio frequencies are limited natural resources and must be used rationally, efficiently and economically, in conformity with the provisions of Radio Regulations. The Communication and Information Technology Regulatory Authority in accordance with the provision of article (21) of the Constitution, which states that Natural resources and all revenues therefrom are the property of the State. It shall ensure their preservation and proper exploitation due regard being given to the requirements of State security and the national economy. The pursuant to Decree no. 37/2014, and taking into account the obligations arising from the membership of The State of Kuwait in the International Telecommunication Union (ITU), issues the Plan of Frequency Bands Allocations (National Table of Frequency Allocations).

The Radio Frequency Department is issuing the Plan following its approval by the Communication and Information Technology Regulatory Authority and in accordance with the obligations of the State of Kuwait arising from international treaties and from the membership of the State of Kuwait in international organizations.

This National Table of Frequency Allocations will be modified from time to time dependent on the decisions and recommendations made by the International Telecommunication Union (ITU) member states as well as the decisions and recommendations made by the national authorities.



Disclaimer

The information in this document is made available by the Communication and Information Technology Regulatory Authority on the understanding that it is for information purposes only. It is not intended to form the basis of any investment decision and should not be considered as a recommendation by the others to participate in any tender for the allocation of radio spectrum.

Communication and Information Technology Regulatory Authority makes no representation or warranty nor accepts any responsibility as to the accuracy or completeness of the information contained in this document and any liability in respect of any such information or any inaccuracy in, or omission from, this document is hereby expressly disclaimed.

Recipients of this document in any format should obtain their own professional, financial, legal or other advice to make an independent assessment of the potential value of any allocation of radio spectrum by whatever means applicable. The policy of the Communication and Information Technology Regulatory Authority is to correct and update the document at regular intervals.

Any reproduction of all or part of the document for any commercial purpose is forbidden.



Terms and Definitions

For the purposes of the Plan, the following terms shall have the meanings defined below.

These terms and definitions do not, however, necessarily apply for other purposes.

Definitions identical to those contained in the Annex to the Constitution or the Annex to the Convention of the International Telecommunication Union (Geneva, 1992) are marked "(CS)" or "(CV)" respectively.

A. General terms:

- **1- Administration:** Any governmental department or service responsible for discharging the obligations undertaken in the Constitution of the International Telecommunication Union, in the Convention of the International Telecommunication Union and in the Administrative Regulations (CS 1002).
 - **2- Telecommunication:** Any transmission, emission or reception of signs, signals, writings, images and sounds or intelligence of any nature by wire, radio, optical or other electromagnetic systems (CS).
 - **3- Radio:** A general term applied to the use of radio waves.
 - **4- Radio waves or hertzian waves:** Electromagnetic waves of frequencies arbitrarily lower than 3 000 GHz, propagated in space without artificial guide.
 - **5- Radiocommunication:** Telecommunication by means of radio waves (CS) (CV).
 - **Terrestrial radiocommunication:** Any radiocommunication other than space radiocommunication or radio astronomy.
 - **7- Space radiocommunication:** Any radiocommunication involving the use of one or more space stations or the use of one or more reflecting satellites or other objects in space.
 - **8- Radiodetermination:** The determination of the position, velocity and/or other characteristics of an object, or the obtaining of information relating to these parameters, by means of the propagation properties of radio waves.



- **9- Radionavigation:** Radiodetermination used for the purposes of navigation, including obstruction warning.
- **10- Radiolocation:** Radiodetermination used for purposes other than those of radionavigation.
- **11- Radio direction-finding:** Radiodetermination using the reception of radio waves for determining the direction of a station or object.
- **12- Radio astronomy:** Astronomy based on the reception of radio waves of cosmic origin.
- **13- Co-ordinated Universal Time (UTC):** Time scale, based on the second (SI), as defined in ITU-R Recommendation ITU-R TF.460-5. For most practical purposes associated with the RR, UTC is equivalent to mean solar time at the prime meridian (0° longitude), formerly expressed in GMT.
- **14- Industrial, scientific and medical (ISM) applications (of radio frequency energy)**: Operation of equipment or appliances designed to generate and use locally radio frequency energy for industrial, scientific, medical, domestic or similar purposes, excluding applications in the field of telecommunications.

B. Specific terms related to frequency management:

- **1- Allocation** (of a frequency band): Entry in the table of frequency allocations of a given frequency band for its use by one or more terrestrial or space radiocommunication services or the radio astronomy service under specified conditions. This term shall also be applied to the frequency band concerned.
- **2- Allotment** (of a radio frequency or radio frequency channel): Entry of a designated frequency channel in an agreed plan, adopted by a competent conference, for use by one or more administrations for a terrestrial or space radiocommunication service in one or more identified countries or geographical areas and under specified conditions.
- **3- Assignment** (of a radio frequency or radio frequency channel): Authorization given by an administration for a radio station to use a radio frequency or radio frequency channel under specified conditions.



C. Radiocommunication services:

- 1- Radiocommunication service: A service as defined in this Section involving the transmission, emission and/or reception of radio waves for specific telecommunication purposes
- **2- Fixed service:** A radiocommunication service between specified fixed points.
- **3- Fixed-satellite service**: A radiocommunication service between earth stations at given positions, when one or more satellites are used.
- **4- Inter-satellite service**: A radiocommunication service providing links between artificial satellites.
- 5- Space operation service: A radiocommunication service concerned exclusively with the operation of spacecraft, in particular space tracking, space telemetry and space telecommand.
- **6- Mobile service**: A radiocommunication service between mobile and land stations, or between mobile stations.
- **7- Mobile-satellite service**: A radiocommunication service: between mobile earth stations and one or more space stations, or between space stations used by this service; or between mobile earth stations by means of one or more space stations.
- **8-** Land mobile service: A mobile service between base stations and land mobile stations, or between land mobile stations.
- **9- Maritime mobile service:** A mobile service between coast stations and ship stations, or between ship stations, or between associated on-board communication stations; survival craft stations and emergency position-indicating radiobeacon stations may also participate in this service.
- **10-Maritime mobile-satellite service**: A mobile-satellite service in which mobile earth stations are located on board ships; survival craft stations and emergency position-indicating radiobeacon stations may also participate in this service.
- **11-Aeronautical mobile service:** A mobile service between aeronautical stations and aircraft stations, or between aircraft stations, in which survival craft stations may participate; emergency position-indicating radiobeacon stations may also participate in this service on designated distress and emergency frequencies.



- **12-Aeronautical mobile** (**R**) **service**: An aeronautical mobile service reserved for communications relating to safety and regularity of flight, primarily along national or international civil air routes.
- **13-Aeronautical mobile (OR) service**: An aeronautical mobile service intended for communications, including those relating to flight coordination, primarily outside national or international civil air routes.
- **14-Aeronautical mobile-satellite service**: A mobile-satellite service in which mobile earth stations are located on board aircraft; survival craft stations and emergency position-indicating radiobeacon stations may also participate in this service.
- **15-Aeronautical mobile-satellite (R) service:** An aeronautical mobile-satellite service reserved for communications relating to safety and regularity of flights, primarily along national or international civil air routes.
- **16-Aaeronautical mobile-satellite (OR) service**: An aeronautical mobile-satellite service intended for communications, including those relating to flight coordination, primarily outside national and international civil air routes.
- **17-Broadcasting service:** A radiocommunication service in which the transmissions are intended for direct reception by the general public. This service may include sound transmissions, television transmissions or other types of transmission (CS).
- **18-Broadcasting-satellite service**: A radiocommunication service in which signals transmitted or retransmitted by space stations are intended for direct reception by the general public.
- **19-Radiodetermination service:** A radiocommunication service for the purpose of radiodetermination.
- **20-Radiodetermination-satellite service:** A radiocommunication service for the purpose of radiodetermination involving the use of one or more space stations.
- **21-Radionavigation service**: A radiodetermination service for the purpose of radionavigation.
- **22-Radionavigation-satellite service:** A radiodetermination-satellite service used for the purpose of radionavigation.
- **23-Maritime radionavigation service:** A radionavigation service intended for the benefit and for the safe operation of ships.



- **24-Maritime radionavigation-satellite service:** A radionavigation-satellite service in which earth stations are located on board ships.
- **25-Aeronautical radionavigation service**: A radionavigation service intended for the benefit and for the safe operation of aircraft.
- **26-Aeronautical radionavigation-satellite service:** A radionavigation-satellite service in which earth stations are located on board aircraft.
- **27-Radiolocation service**: A radiodetermination service for radiolocation.
- **28-Radiolocation-satellite service**: A radiodetermination-satellite service used for radiolocation.
- **29-Meteorological aids service:** A radiocommunication service used for meteorological, including hydrological, observations and exploration.
- **30-Earth exploration-satellite service**: A radiocommunication service between earth stations and one or more space stations, which may include links between space stations.
- **31-Meteorological-satellite service:** An earth exploration-satellite service for meteorological purposes.
- **32-Standard frequency and time signal service**: A radiocommunication service for scientific, technical and other purposes, providing the transmission of specified frequencies, time signals, or both, of stated high precision, intended for general reception.
- **33-Standard frequency and time signal-satellite service**: A radiocommunication service using space stations on earth satellites for the same purposes as those of the standard frequency and time signal service.
- **34-Space research service:** A radiocommunication service in which spacecraft or other objects in space are used for scientific or technological research purposes.
- **35-Amateur service:** A radiocommunication service for the purpose of self-training, intercommunication and technical investigations carried out by amateurs, that is, by duly authorized persons interested in radio technique solely with a personal aim and without pecuniary interest.
- **36-Amateur-satellite service**: A radiocommunication service using space stations on earth satellites for the same purposes as those of the amateur service.



- **37-Radio astronomy service:** A service involving the use of radio astronomy.
- **38-Safety service:** Any radiocommunication service used permanently or temporarily for the safeguarding of human life and property.
- **39-Special service:** A radiocommunication service, not otherwise defined in this Section, carried on exclusively for specific needs of general utility, and not open to public correspondence.



Frequency Bands

The radio spectrum is subdivided into nine frequency bands - as specified in the international agreement of the International Telecommunication Union -, which is designated by progressive whole numbers in accordance with the following table:

VLF	3 to 30 kHz
LF	30 to 300 kHz
MF	300 to 3 000 kHz
HF	3 to 30 MHz
VHF	30 to 300 MHz
UHF	300 to 3 000 MHz
SHF	3 to 30 GHz
EHF	30 to 300 GHz
THF	300 to 3 000 GHz
	LF MF HF VHF UHF SHF

- 1- The unit of frequency is the hertz (Hz), frequencies shall be expressed:
 - in kilohertz (kHz), up to and including 3 000 kHz;
 - in megahertz (MHz), above 3 MHz, up to and including 3 000 MHz;
 - in gigahertz (GHz), above 3 GHz, up to and including 3 000 GHz.
 - **2-** In the application of the Radio Regulations, Kuwait administration uses the following units according to and as been used by the Radiocommunication Bureau(ITU):
 - kHz for frequencies up to 28 000 kHz inclusive
 - MHz for frequencies above 28 000 kHz up to 10 500 MHz inclusive GHz for frequencies above 10 500 MHz.



Frequency Allocations

Introduction

The following definitions are reported from ITU-RR and are relevant in the context of the Kuwait national frequency table;

allocation (of a frequency band): Entry in the Table of Frequency Allocations of a given frequency band for the purpose of its use by one or more terrestrial or space *radiocommunication services* or the *radio astronomy service* under specified conditions. This term shall also be applied to the frequency band concerned.

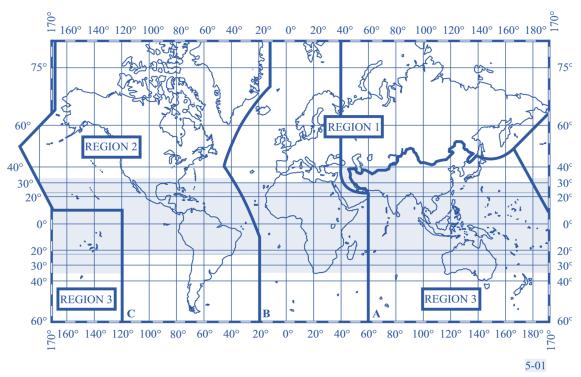
allotment (of a radio frequency or radio frequency channel): Entry of a designated frequency channel in an agreed plan, adopted by a competent conference, for use by one or more administrations for a terrestrial or space *radiocommunication service* in one or more identified countries or geographical areas and under specified conditions.

assignment (of a radio frequency or radio frequency channel): Authorization given by an administration for a radio *station* to use a radio frequency or radio frequency channel under specified conditions.



Regions and areas

For the allocation of frequencies, the world has been divided into three Regions (Kuwait is in Region1) as shown on the following map and described in Nos. 1 to 6:



- 1- Region 1: Region 1 includes the area limited on the east by line A (lines A, B and C are defined below) and on the west by line B, excluding any of the territory of the Islamic Republic of Iran which lies between these limits. It also includes the whole of the territory of Armenia, Azerbaijan, the Russian Federation, Georgia, Kazakhstan, Mongolia, Uzbekistan, Kyrgyzstan, Tajikistan, Turkmenistan, Turkey and Ukraine and the area to the north of Russian Federation which lies between lines A and C.
- **Region 2:** Region 2 includes the area limited on the east by line B and on the west by line C.
- **Region 3:** Region 3 includes the area limited on the east by line C and on the west by line A, except any of the territory of Armenia, Azerbaijan, the Russian Federation, Georgia, Kazakhstan, Mongolia, Uzbekistan, Kyrgyzstan, Tajikistan, Turkmenistan, Turkey and Ukraine and the area to the north of Russian Federation. It also includes that part of the territory of the Islamic Republic of Iran lying outside of those limits.



The lines A, B and C are defined as follows:

- 4- Line A: Line A extends from the North Pole along meridian 40° East of Greenwich to parallel 40° North; thence by great circle arc to the intersection of meridian 60° East and the Tropic of Cancer; thence along the meridian 60° East to the South Pole.
- 5- Line B: Line B extends from the North Pole along meridian 10° West of Greenwich to its intersection with parallel 72° North; thence by great circle arc to the intersection of meridian 50° West and parallel 40° North; thence by great circle arc to the intersection of meridian 20° West and parallel 10° South; thence along meridian 20° West to the South Pole.
- **6- Line C:** Line C extends from the North Pole by great circle arc to the intersection of parallel 65° 30′ North with the international boundary in Bering Strait; thence by great circle arc to the intersection of meridian 165° East of Greenwich and parallel 50° North; thence by great circle arc to the intersection of meridian 170° West and parallel 10° North; thence along parallel 10° North to its intersection with meridian 120° West; thence along meridian 120° West to the South Pole



Categories of Services and Allocations:

A. Primary and secondary services

- 1- Where, in a box of the table, a band is indicated as allocated to more than one service, either on a worldwide or Regional basis, such services are listed in the following order:
- a- If the names of services are printed in **capital characters**, it is called a **primary service**. (example: FIXED).
- b- If the names of services are printed in **small characters**, it is called a **secondary service**. (example: Mobile).
- **2-** Additional remarks shall be printed in normal characters (example: MOBILE except aeronautical mobile).
- 3- Stations of a secondary service
 - a. shall not cause harmful interference to stations of primary service,
 - b. cannot claim protection from harmful interference from stations of primary service and,
 - c. can only claim protection from harmful interference of same or other secondary service(s).
- **4-** Where a band is indicated in a footnote of the table as allocated to a service "on a secondary basis" in an area smaller than a Region, or in a particular country, this is a secondary service.
- 5- Where a band is indicated in a footnote of the Table as allocated to a service "on a primary basis", in an area smaller than a Region, or in a particular country, this is a primary service only in that area or country.



B. Additional allocations

- 1- Where a band is indicated in a footnote of the table as "also allocated" to a service in an area smaller than a Region, or in a particular country, this is an "additional" allocation, i.e. an added allocation in this area or in this country to the service or services which are indicated in the table (see No. 2).
- 2- If the footnote does not include any restriction on the service or services concerned apart from the restriction to operate only in a particular area or country, stations of this service or these services shall have equality of right to operate with stations of the other primary service or services indicated in the table.
- **3-** If restrictions are imposed on an additional allocation in addition to the restriction to operate only in a particular area or country, this is indicated in the footnote of the table.

C. Alternative allocations

- 1- Where a band is indicated in a footnote of the table as "allocated" to one or more services in an area smaller than a Region, or in a particular country, this is an "alternative" allocation, i.e. an allocation which replaces, in this area or in this country, the allocation indicated in the table (see No. 2).
- 2- If the footnote does not include any restriction on stations of the service or services concerned, apart from the restriction to operate only in a particular area or country, these stations of such a service or services shall have an equality of right to operate with stations of the primary service or services, indicated in the table, to which the band is allocated in other areas or countries.
- **3-** If restrictions are imposed on stations of a service to which an alternative allocation is made, in addition to the restriction to operate only in a particular country or area, this is indicated in the footnote.



CONSTRUCTION OF THE TABLE:

The heading of the table includes three columns -as indicated below-, frequency band is indicated in the first column in the left-hand side of the Table, the allocations radiocommunication services according to the ITU Radio Regulations for Region1 is in the second column and the allocations to radiocommunications services in the State of Kuwait is in the third column of the Table. The fourth column is for notes and remarks.

Within each of the categories specified in Nos.A1-a and A1-b, services are listed in alphabetical order. The order of listing does not indicate relative priority within each category.

The footnote references which appear in the table below the allocated service or services apply to more than one of the allocated services, or to the whole of the allocation concerned.

The footnote references which appear to the right of the name of a service are applicable only to that particular service.

Column 1: Frequency Band

Frequency bands from 8.3 kHz to 3000 GHz

Column 2: ITU-RR Region1 allocations and footnotes

Contains the allocations radiocommunication services according to the ITU Radio Regulations for Region 1.

Column 3: Kuwait national frequency allocations

Contains allocations to radiocommunications services in the State of Kuwait

Column 4: Major Utilization

Contains the main utilization in the State of Kuwait

Column 5: Notes & Remarks



National Frequency Allocation & Assignments Table





8.3 - 90 kHz Allocation to services				
Frequency	ITU Region 1 Allocation	Kuwait National Allocation	Major Utilization	Notes & Remarks
Below 8.3	(Not allocated) 5.53 5.54	(Not allocated) 5.53 5.54		
8.3-9	METEOROLOGICAL AIDS 5.54A 5.54B 5.54C	METEOROLOGICAL AIDS RADIONAVIGATION FIXED MOBILE 5.54A 5.54B 5.54C	– SRD Applications	KWT 11
9-11.3	METEOROLOGICAL AIDS 5.54A RADIONAVIGATION	METEOROLOGICAL AIDS 5.54A RADIONAVIGATION	-SRD Applications	KWT 11
11.3-14	RADIONAVIGATION	RADIONAVIGATION	-RADIONAVIGATI- ON	
14-19.95	FIXED MARITIME MOBILE 5.57 5.55 5.56	FIXED MARITIME MOBILE 5.57 5.55 5.56	SRDApplicationsMaritimeapplications	KWT 11
19.95-20.05	STANDARD FREQUENCY AND TIME SIGNAL (20 kHz)	STANDARD FREQUENCY AND TIME SIGNAL (20 kHz)	SRDApplications	KWT 11
20.05-70	FIXED MARITIME MOBILE 5.57 5.56 5.58	FIXED MARITIME MOBILE 5.57 5.56 5.58	SRDApplicationsMaritimeapplications	KWT 11
70-72	RADIONAVIGATION 5.60	RADIONAVIGATION 5.60	– SRD Applications	KWT 11
72-84	FIXED MARITIME MOBILE 5.57 RADIONAVIGATION 5.60 5.56	FIXED MARITIME MOBILE 5.57 RADIONAVIGATION 5.60 5.56	SRDApplicationsMaritimeapplications	KWT 11
84-86	RADIONAVIGATION 5.60	RADIONAVIGATION 5.60	SRDApplications	KWT 11
86-90	FIXED MARITIME MOBILE 5.57 RADIONAVIGATION 5.56	FIXED MARITIME MOBILE 5.57 RADIONAVIGATION 5.56	SRDApplicationsMaritimeapplications	KWT 11



90 - 255 kHz Allocation to services

Frequency	ITU Region 1 Allocation	Kuwait National Allocation	Major Utilization	Notes & Remarks
90-110	RADIONAVIGATION 5.62 Fixed 5.64	RADIONAVIGATION 5.62 Fixed 5.64	-SRD Applications	KWT 11
110-112	FIXED MARITIME MOBILE RADIONAVIGATION 5.64	FIXED MARITIME MOBILE RADIONAVIGATION 5.64	-SRD Applications - Maritime applications	KWT 11
112-115	RADIONAVIGATION 5.60	RADIONAVIGATION 5.60	-SRD Applications - Maritime applications	KWT 11
115-117.6	RADIONAVIGATION 5.60 Fixed Maritime mobile 5.64 5.66	RADIONAVIGATION 5.60 Fixed Maritime mobile 5.64 5.66	-SRD Applications - Maritime applications	KWT 11
117.6-126	FIXED MARITIME MOBILE RADIONAVIGATION 5.60 5.64	FIXED MARITIME MOBILE RADIONAVIGATION 5.60 5.64	-SRD Applications - Maritime applications	KWT 11
126-129	RADIONAVIGATION 5.60	RADIONAVIGATION 5.60	-SRD Applications - Maritime applications	KWT 11
129-130	FIXED MARITIME MOBILE RADIONAVIGATION 5.60 5.64	FIXED MARITIME MOBILE RADIONAVIGATION 5.60 5.64	-SRD Applications - Maritime applications	KWT 11
130-135.7	FIXED MARITIME MOBILE 5.64 5.67	FIXED MARITIME MOBILE 5.64 5.67	-SRD Applications - Maritime applications	KWT 11
135.7-137.8	FIXED MARITIME MOBILE Amateur 5.67A 5.64 5.67 5.67B	FIXED MARITIME MOBILE Amateur 5.67A 5.64 5.67 5.67B	- Amateur applications -SRD Applications - Maritime applications	KWT 11
137.8-148.5	FIXED MARITIME MOBILE 5.64 5.67	FIXED MARITIME MOBILE 5.64 5.67	-SRD Applications - Maritime applications	KWT 11
148.5-255	BROADCASTING 5.68 5.69 5.70	BROADCASTING 5.68 5.69 5.70	-Broadcasting -SRD Applications	KWT 11 KWT 12



		255 - 495 kHz		
	I	Allocation to services		
Frequency	ITU Region 1 Allocation	Kuwait National Allocation	Major Utilization	Notes & Remarks
255-283.5	BROADCASTING AERONAUTICAL RADIONAVIGATION 5.70 5.71	BROADCASTING AERONAUTICAL RADIONAVIGATION 5.70 5.71	- Aeronautical Radio Beacons - Broadcasting -SRD Applications	KWT 11
283.5-315	AERONAUTICAL RADIONAVIGATION MARITIME RADIONAVIGATION (radiobeacons) 5.73 5.74	AERONAUTICAL RADIONAVIGATION MARITIME RADIONAVIGATION (radiobeacons) 5.73 5.74	- Aeronautical Radio Beacons -Maritime Radio Beacons -SRD Applications	KWT 11
315-325	AERONAUTICAL RADIONAVIGATION Maritime radionavigation (radiobeacons) 5.73 5.75	AERONAUTICAL RADIONAVIGATION Maritime radionavigation (radiobeacons) 5.73 5.75	- Aeronautical Radio Beacons -Maritime Radio Beacons	
325-405	AERONAUTICAL RADIONAVIGATION	AERONAUTICAL RADIONAVIGATION	- Aeronautical Radio Beacons	
405-415	RADIONAVIGATION 5.76	RADIONAVIGATION 5.76	 Aeronautical Radio Beacons Maritime Radio Beacons 	KWT 11
415-435	MARITIME MOBILE 5.79 AERONAUTICAL RADIONAVIGATION	MARITIME MOBILE 5.79 AERONAUTICAL RADIONAVIGATION	- Aeronautical Radio Beacons -Maritime Radio Beacons	KWT 11 KWT 7
435-472	MARITIME MOBILE 5.79 Aeronautical radionavigation 5.77 5.82	MARITIME MOBILE 5.79 Aeronautical radionavigation 5.77 5.82	- Maritime applications - Detection of avalanche victims 457kHz	KWT 11 KWT 7
472-479	MARITIME MOBILE 5.79 Amateur 5.80A Aeronautical radionavigation 5.77 5.80 5.80B 5.82	MARITIME MOBILE 5.79 Aeronautical radionavigation 5.77 5.80 5.80B 5.82	-SRD Applications	KWT 11 KWT 7
479-495	MARITIME MOBILE 5.79 5.79A Aeronautical radionavigation 5.77 5.82	MARITIME MOBILE 5.79 5.79A Aeronautical radionavigation 5.77 5.82	-SRD Applications	KWT 11 KWT 7



495 - 2 045 kHz Allocation to services

Frequency	ITU Region 1 Allocation	Kuwait National Allocation	Major Utilization	Notes & Remarks
495- 505	MARITIME MOBILE	MARITIME MOBILE	- Maritime GMDSS -SRD Applications	KWT 11 KWT 7 KWT 9
505-526.5	MARITIME MOBILE 5.79 5.79A 5.84 AERONAUTICAL RADIONAVIGATION	MARITIME MOBILE 5.79 5.79A 5.84 AERONAUTICAL RADIONAVIGATION	- Aeronautical Radio - Maritime applications	KWT 11 KWT 7 KWT 9
526.5-1606.5	BROADCASTING 5.87 5.87A	BROADCASTING 5.87 5.87A	-BROADCASTING -SRD Applications	KWT 11 KWT 12
1606.5-1625	FIXED MARITIME MOBILE 5.90 LAND MOBILE 5.92	FIXED MARITIME MOBILE 5.90 LAND MOBILE 5.92	 Maritime applications Radio-determination applications SRD Applications 	KWT 11
1625-1 635	RADIOLOCATION 5.93	RADIOLOCATION 5.93	 Radio-determination applications SRD Applications 	KWT 11
1635-1800	FIXED MARITIME MOBILE 5.90 LAND MOBILE 5.92 5.96	FIXED MARITIME MOBILE 5.90 LAND MOBILE 5.92 5.96	 Maritime applications Radio-determination applications SRD Applications 	KWT 11
1800-1810	RADIOLOCATION 5.93	RADIOLOCATION 5.93	- Radio-determination applications	KWT 11
1810-1850	AMATEUR 5.98 5.99 5.100	AMATEUR 5.98 5.99 5.100	-AMATEUR -SRD applications	KWT 11
1850-2000	FIXED MOBILE except aeronautical mobile 5.92 5.96 5.103	FIXED MOBILE except aeronautical mobile 5.92 5.96 5.103	- Radio-determination applications -SRD Applications	KWT 11
2000-2025	FIXED MOBILE except aeronautical mobile (R) 5.92 5.103	FIXED MOBILE except aeronautical mobile (R) 5.92 5.103	- Radio-determination applications -SRD Applications	KWT 11
2025-2045	FIXED MOBILE except aeronautical mobile (R) Meteorological aids 5.104 5.92 5.103	FIXED MOBILE except aeronautical mobile (R) Meteorological aids 5.104 5.92 5.103	- Radio-determination applications -SRD Applications	KWT 11



2 045 - 2 650 kHz				
Allocation to services				
Frequency	ITU Region 1 Allocation	Kuwait National Allocation	Major Utilization	Notes & Remarks
2045-2160	FIXED MARITIME MOBILE LAND MOBILE 5.92	FIXED MARITIME MOBILE LAND MOBILE 5.92	-Maritime applications -SRD Applications	KWT 11
2160-2170	RADIOLOCATION 5.93 5.107	RADIOLOCATION 5.93 5.107	Radio- determination applications	KWT 11
2170-2173.5	MARITIME MOBILE	MARITIME MOBILE	-Maritime applications -SRD Applications	KWT 11
2173.5-2190.5	MOBILE (distress and calling) 5.108 5.109 5.110 5.111	MOBILE (distress and calling) 5.108 5.109 5.110 5.111	-Maritime applications	KWT 9 KWT 11
2190.5-2194	MARITIME MOBILE	MARITIME MOBILE	-Maritime applications -SRD Applications	KWT 11
2194-2300	FIXED MOBILE except aeronautical mobile (R) 5.92 5.103 5.112	FIXED MOBILE except aeronautical mobile (R) 5.92 5.103 5.112	-Maritime applications -SRD Applications	KWT 11
2300-2498	FIXED MOBILE except aeronautical mobile (R) BROADCASTING 5.113 5.103	FIXED MOBILE except aeronautical mobile (R) BROADCASTING 5.113 5.103	-Maritime applications -SRD Applications	KWT 11
2498-2501	STANDARD FREQUENCY AND TIME SIGNAL (2 500 kHz)	STANDARD FREQUENCY AND TIME SIGNAL (2 500 kHz)	-SRD Applications STANDARD FREQUENCY AND TIME SIGNAL (2 500 kHz)	KWT 11
2501-2502	STANDARD FREQUENCY AND TIME SIGNAL Space Research	STANDARD FREQUENCY AND TIME SIGNAL Space Research	-SRD Applications STANDARD FREQUENCY AND TIME SIGNAL	KWT 11
2502-2625	FIXED MOBILE except aeronautical mobile (R) 5.92 5.103 5.114	FIXED MOBILE except aeronautical mobile (R) 5.92 5.103 5.114	-FIXED -MOBILE -Maritime applications -SRD Applications	KWT 11 KWT 7
2625-2650	MARITIME MOBILE MARITIME RADIONAVIGATION 5.92	MARITIME MOBILE MARITIME RADIONAVIGATION 5.92	-Maritime applications -SRD Applications	KWT 11



2 650 - 4 000 kHz
Allocation to services

	Allocation to services				
Frequency	ITU Region 1 Allocation	Kuwait National Allocation	Major Utilization	Notes & Remarks	
2650-2850	FIXED MOBILE except aeronautical mobile (R) 5.92 5.103	FIXED MOBILE except aeronautical mobile (R)5.92 5.103	-FIXED -MOBILE except aeronautical mobile (R) -SRD applications	KWT 11	
2850-3025	AERONAUTICAL MOBILE (R) 5.111 5.115	AERONAUTICAL MOBILE (R) 5.111 5.115	-Aeronautical Mobile (R) applications -SAR (communications) -SRD Applications	KWT 11 KWT 9	
3025-3155	AERONAUTICAL MOBILE (OR)	AERONAUTICAL MOBILE (OR)	-Aeronautical Mobile (OR) applications -SRD Applications	KWT 11	
3155-3200	FIXED MOBILE except aeronautical mobile (R) 5.116 5.117	FIXED MOBILE except aeronautical mobile (R) 5.116 5.117	-Fixed -SRD applications -Maritime applications -Mobile	KWT 11	
3200-3230	FIXED MOBILE except aeronautical mobile (R) BROADCASTING 5.113 5.116	FIXED MOBILE except aeronautical mobile (R) BROADCASTING 5.113 5.116	-Fixed Links -SRD applications -Maritime applications	KWT 11	
3230-3400	FIXED MOBILE except aeronautical mobile BROADCASTING 5.113 5.116 5.118	FIXED MOBILE except aeronautical mobile BROADCASTING 5.113 5.116 5.118	-Fixed -Mobile -SRD applications -Maritime applications	KWT 11	
3400-3500	AERONAUTICAL MOBILE (R)	AERONAUTICAL MOBILE (R)	AERONAUTICAL MOBILE (R)		
3500-3800	AMATEUR FIXED MOBILE except aeronautical mobile 5.92	AMATEUR FIXED MOBILE except aeronautical mobile 5.92	SRD applications -AMATEUR -Fixed links -MOBILE	KWT 11	
3800-3900	FIXED AERONAUTICAL MOBILE (OR) LAND MOBILE	FIXED AERONAUTICAL MOBILE (OR) LAND MOBILE	-Fixed -Aeronautical mobile (OR) -Land Mobile SRD applications	KWT 11	
3900-3950	AERONAUTICAL MOBILE (OR) 5.123	AERONAUTICAL MOBILE (OR) 5.123	AERONAUTICAL MOBILE (OR) -SRD applications		
3950-4000	FIXED BROADCASTING	FIXED BROADCASTING	-SRD applications FIXED	KWT 11	



4 000 - 5 250 kHz Allocation to services

Frequency	ITU Region 1 Allocation	Kuwait National Allocation	Major Utilization	Notes & Remarks
4000-4063	FIXED MARITIME MOBILE 5.127 5.126	FIXED MARITIME MOBILE 5.127 5.126	-SRD applications - Maritime applications FIXED	KWT 11
4063-4438	MARITIME MOBILE 5.79A 5.109 5.110 5.130 5.131 5.132 5.128	MARITIME MOBILE 5.79A 5.109 5.110 5.130 5.131 5.132 5.128	-SRD applications - Maritime applications	KWT 7 KWT 11
4438-4488	FIXED MOBILE except aeronautical mobile (R) Radiolocation 5.132A 5.132B	FIXED MOBILE except aeronautical mobile (R) Radiolocation 5.132A 5.132B	-FIXED -MOBILE -SRD applications	KWT 11
4488-4650	FIXED MOBILE except aeronautical mobile (R)	FIXED MOBILE except aeronautical mobile (R)	-FIXED -MOBILE -SRD applications	KWT 11
4650-4700	AERONAUTICAL MOBILE (R)	AERONAUTICAL MOBILE (R)	AERONAUTICAL MOBILE (R) -SRD applications	KWT 11
4700-4750	AERONAUTICAL MOBILE (OR)	AERONAUTICAL MOBILE (OR)	AERONAUTICAL MOBILE (OR) -SRD applications	KWT 11
4750-4850	FIXED AERONAUTICAL MOBILE (OR) LAND MOBILE BROADCASTING 5.113	FIXED AERONAUTICAL MOBILE (OR) LAND MOBILE BROADCASTING 5.113	-FIXED -ERONAUTICAL MOBILE (OR) - MOBILE -SRD applications	KWT 11
4850-4995	FIXED LAND MOBILE BROADCASTING 5.113	FIXED LAND MOBILE BROADCASTING 5.113	-FIXED - MOBILE -SRD applications	KWT 11
4995-5003	STANDARD FREQUENCY AND TIME SIGNAL (5 000 kHz)	STANDARD FREQUENCY AND TIME SIGNAL (5 000 kHz)	STANDARD FREQUENCY AND TIME SIGNAL (5 000 kHz) -SRD applications	KWT 11
5003-5005	STANDARD FREQUENCY AND TIME SIGNAL Space research	STANDARD FREQUENCY AND TIME SIGNAL Space research	STANDARD FREQUENCY AND TIME SIGNAL -SRD applications	KWT 11
5005-5060	FIXED BROADCASTING 5.113	FIXED BROADCASTING 5.113	-FIXED -SRD applications	KWT 11
5060-5250	FIXED Mobile except aeronautical mobile 5.133	FIXED Mobile except aeronautical mobile 5.133	-FIXED - MOBILE -SRD applications	KWT 11



5 250 - 7 000 kHz Allocation to services

Allocation to services				
Frequency	ITU Region 1 Allocation	Kuwait National Allocation	Major Utilization	Notes & Remarks
5250-5275	FIXED MOBILE except aeronautical mobile Radiolocation 5.132A 5.133A	FIXED MOBILE except aeronautical mobile Radiolocation 5.132A 5.133A	-FIXED - MOBILE -SRD applications	KWT 11
5275-5351.5	FIXED MOBILE except aeronautical mobile	FIXED MOBILE except aeronautical mobile	-FIXED - MOBILE -SRD applications	KWT 11
5351.5-5366.5	FIXED MOBILE except aeronautical mobile Amateur 5.133B	FIXED MOBILE except aeronautical mobile Amateur 5.133B	-FIXED - MOBILE -SRD applications	KWT 11 KWT6
5366.5-5450	FIXED MOBILE except aeronautical mobile	FIXED MOBILE except aeronautical mobile	-FIXED - MOBILE -SRD applications	KWT 11
5450-5480	FIXED AERONAUTICAL MOBILE (OR) LAND MOBILE	FIXED AERONAUTICAL MOBILE (OR) LAND MOBILE	-FIXED -AERONAUTICAL MOBILE (OR) -SRD applications	KWT 11
5480-5680	AERONAUTICAL MOBILE (R) 5.111 5.115	AERONAUTICAL MOBILE (R) 5.111 5.115	-AERONAUTICAL MOBILE (R) -SRD applications SAR (communications)	KWT 11 KWT 9
5680-5730	AERONAUTICAL MOBILE (OR) 5.111 5.115	AERONAUTICAL MOBILE (OR) 5.111 5.115	AERONAUTICAL MOBILE (OR) -SRD applications SAR (communications	KWT 11 KWT 9
5730-5900	FIXED LAND MOBILE	FIXED LAND MOBILE	-FIXED - MOBILE -SRD applications	KWT 11
5900-5950	BROADCASTING 5.134 5.136	BROADCASTING 5.134 5.136	BROADCASTING -SRD applications	KWT 11
5950-6200	BROADCASTING	BROADCASTING	BROADCASTING -SRD applications	KWT 11
6200-6525	MARITIME MOBILE 5.109 5.110 5.130 5.132 5.137	MARITIME MOBILE 5.109 5.110 5.130 5.132 5.137	-Maritime applications -SRD applications	KWT 11 KWT 7
6525-6685	AERONAUTICAL MOBILE (R)	AERONAUTICAL MOBILE (R)	AERONAUTICAL MOBILE (R) -SRD applications	KWT 11
6685-6765	AERONAUTICAL MOBILE (OR)	AERONAUTICAL MOBILE (OR)	AERONAUTICAL MOBILE (OR) -SRD applications	KWT 11
6765-7000	FIXED MOBILE except aeronautical mobile (R) 5.138	FIXED MOBILE except aeronautical mobile (R) 5.138	- FIXED - MOBILE -SRD applications -ISM applications	KWT 11 KWT 10



7 000 - 8 965 kHz Allocation to services

Frequency	ITU Region 1 Allocation	Kuwait National Allocation	Major Utilization	Notes & Remarks
7000-7100	AMATEUR AMATEUR-SATELLITE 5.140 5.141 5.141A	AMATEUR AMATEUR-SATELLITE 5.140 5.141 5.141A	-AMATEUR -SRD applications	KWT 11 KWT 6
7100-7200	AMATEUR 5.141A 5.141B	FIXED MOBLE except aeronautical mobile (R) AMATEUR 5.141A 5.141B	-AMATEUR -SRD applications	KWT 11 KWT 6
7200-7300	BROADCASTING	BROADCASTING	BROADCASTING -SRD applications	KWT 11
7300-7400	BROADCASTING 5.134 5.143 5.143A 5.143B 5.143 C 5.143D	BROADCASTING FIXED 5.134 5.143 5.143A 5.143B 5.143C 5.143D	BROADCASTING -SRD applications	KWT 11
7400-7450	BROADCASTING 5.143B 5.143 C	BROADCASTING FIXED 5.143B 5.143 C	BROADCASTING -SRD applications	KWT 11
7450-8100	FIXED MOBILE except aeronautical mobile (R) 5.144	FIXED MOBILE except aeronautical mobile (R) 5.144	FIXED MOBILE -SRD applications	KWT 11
8100-8195	FIXED MARITIME MOBILE	FIXED MARITIME MOBILE	-FIXED -Maritime applications -SRD applications	KWT 11
8195-8815	MARITIME MOBILE 5.109 5.110 5.132 5.145 5.111	MARITIME MOBILE 5.109 5.110 5.132 5.145 5.111	-Maritime applications -SRD applications	KWT 11 KWT 9
8815-8965	AERONAUTICAL MOBILE (R)	AERONAUTICAL MOBILE (R)	-AERONAUTICAL MOBILE (R) -SRD applications	KWT 11



8 965 - 12 050 kHz Allocation to services

Allocation to services					
Frequency	ITU Region 1 Allocation	Kuwait National Allocation	Major Utilization	Notes & Remarks	
8965-9040	AERONAUTICAL MOBILE (OR)	AERONAUTICAL MOBILE (OR)	-AERONAUTICAL MOBILE (OR) -SRD applications	KWT 11	
9040-9305	FIXED	FIXED	-FIXED -SRD applications	KWT 11	
9305-9355	FIXED Radiolocation 5.145A 5.145B	FIXED Radiolocation 5.145A 5.145B	-FIXED -SRD applications	KWT 11	
9355-9400	FIXED	FIXED	-FIXED -SRD applications	KWT 11	
9400-9500	BROADCASTING 5.134 5.146	BROADCASTING 5.134 5.146	-BROADCASTING -SRD applications	KWT 11	
9500-9900	BROADCASTING 5.147	BROADCASTING 5.147	BROADCASTING -SRD applications	KWT 11	
9900-9995	FIXED	FIXED	-FIXED -SRD applications	KWT 11	
9995-10003	STANDARD FREQUENCY AND TIME SIGNAL (10 000 kHz) 5.111	STANDARD FREQUENCY AND TIME SIGNAL (10 000 kHz) 5.111	-STANDARD FREQUENCY AND TIME SIGNAL -SRD applications -SAR communications	KWT 11	
10003-10005	STANDARD FREQUENCY AND TIME SIGNAL Space research 5.111	STANDARD FREQUENCY AND TIME SIGNAL Space research 5.111	STANDARD FREQUENCY AND TIME SIGNAL -SRD applications -SAR communications	KWT 11	
10005-10100	AERONAUTICAL MOBILE (R) 5.111	AERONAUTICAL MOBILE (R) 5.111	-AERONAUTICAL MOBILE (R) -SRD applications -SAR communications	KWT 11	
10100-10150	FIXED Amateur	FIXED Amateur	-SRD applications -Amateur	KWT 11 KWT 6	
10150-11175	FIXED Mobile except aeronautical mobile (R)	FIXED Mobile except aeronautical mobile (R)	-FIXED -SRD applications	KWT 11	
11175-11275	AERONAUTICAL MOBILE (OR)	AERONAUTICAL MOBILE (OR)	AERONAUTICAL MOBILE (OR) -SRD applications	KWT 11	
11275-11400	AERONAUTICAL MOBILE (R)	AERONAUTICAL MOBILE (R)	AERONAUTICAL MOBILE (R) -SRD applications	KWT 11	
11400-11600	FIXED	FIXED	-FIXED -SRD applications	KWT 11	
11600-11650	BROADCASTING 5.134 5.146	BROADCASTING 5.134 5.146	BROADCASTING -SRD applications	KWT 11	
11650-12050	BROADCASTING 5.147	BROADCASTING 5.147	BROADCASTING -SRD applications	KWT 11	



12 050 - 15 005 kHz Allocation to services

Anocation to set vices				
Frequency	ITU Region 1 Allocation	Kuwait National Allocation	Major Utilization	Notes & Remarks
12050-12100	BROADCASTING 5.134 5.146	BROADCASTING 5.134 5.146	-BROADCASTING -SRD applications	KWT 11
12100-12230	FIXED	FIXED	FIXED -SRD applications	KWT 11
12230-13200	MARITIME MOBILE 5.109 5.110 5.132 5.145	MARITIME MOBILE 5.109 5.110 5.132 5.145	-Maritime applications -SRD applications	KWT 11
13200-13260	AERONAUTICAL MOBILE (OR)	AERONAUTICAL MOBILE (OR)	AERONAUTICAL MOBILE (OR) -SRD applications	KWT 11
13260-13360	AERONAUTICAL MOBILE (R)	AERONAUTICAL MOBILE (R)	AERONAUTICAL MOBILE (R) -SRD applications	KWT 11
13360-13410	FIXED RADIO ASTRONOMY 5.149	FIXED RADIO ASTRONOMY 5.149	RADIO ASTRONOMY- SRD applications	KWT 11
13410-13450	FIXED Mobile except aeronautical mobile (R)	FIXED Mobile except aeronautical mobile (R)	FIXED -SRD applications	KWT 11
13450-13550	FIXED Mobile except aeronautical mobile (R) Radiolocation 5.132A 5.149A	FIXED Mobile except aeronautical mobile (R) Radiolocation 5.132A 5.149A	-FIXED -SRD applications -ISM applications	KWT 11 KWT 10
13550-13570	FIXED Mobile except aeronautical mobile (R) 5.150	FIXED Mobile except aeronautical mobile (R) 5.150	-FIXED -SRD applications -ISM applications	KWT 11 KWT 10
13 570 - 13 600	BROADCASTING 5.134 5.151	BROADCASTING 5.134 5.151	-BROADCASTING -SRD applications	KWT 11
13 600 - 13 800	BROADCASTING	BROADCASTING	BROADCASTING -SRD applications	KWT 11
13 800 - 13 870	BROADCASTING 5.134 5.151	BROADCASTING 5.134 5.151	BROADCASTING -SRD applications	KWT 11
13 870 - 14 000	FIXED Mobile except aeronautical mobile (R)	FIXED Mobile except aeronautical mobile (R)	FIXED -SRD applications	KWT 11
14000-14250	AMATEUR AMATEUR-SATELLITE	AMATEUR AMATEUR-SATELLITE	AMATEUR AMATEUR- SATELLITE -SRD applications	KWT6 KWT 11
14250-14350	AMATEUR 5.152	AMATEUR 5.152	AMATEUR -SRD applications	KWT6 KWT 11
14350-14990	FIXED Mobile except aeronautical mobile (R)	FIXED Mobile except aeronautical mobile (R)	-FIXED -SRD applications	KWT 11
14990-15005	STANDARD FREQUENCY AND TIME SIGNAL (15 000 kHz) 5.111	STANDARD FREQUENCY AND TIME SIGNAL (15 000 kHz) 5.111	STANDARD FREQUENCY AND TIME SIGNAL -SRD applications -SAR communications	KWT 11



15 005 – 19 680 kHz Allocation to services

	Allocation to services				
Frequency	ITU Region 1 Allocation	Kuwait National Allocation	Major Utilization	Notes & Remarks	
15005-15010	STANDARD FREQUENCY AND TIME SIGNAL Space research	STANDARD FREQUENCY AND TIME SIGNAL Space research	STANDARD FREQUENCY AND TIME SIGNAL -SRD applications	KWT 11	
15010-15100	AERONAUTICAL MOBILE (OR)	AERONAUTICAL MOBILE (OR)	AERONAUTICAL MOBILE (OR) -SRD applications	KWT 11	
15100-15600	BROADCASTING	BROADCASTING	BROADCASTING -SRD applications	KWT 11	
15600-15800	BROADCASTING 5.134 5.146	BROADCASTING 5.134 5.146	BROADCASTING -SRD applications	KWT 11	
15800-16100	FIXED 5.153	FIXED 5.153	FIXED -SRD applications	KWT 11	
16100-16200	FIXED Radiolocation 5.145A 5.145B	FIXED Radiolocation 5.145A 5.145B	FIXED -SRD applications	KWT 11	
16200-16360	FIXED	FIXED	FIXED -SRD applications	KWT 11	
16360-17410	MARITIME MOBILE 5.109 5.110 5.132 5.145	MARITIME MOBILE 5.109 5.110 5.132 5.145	-SRD applications -Maritime applications	KWT 11	
17410-17480	FIXED	FIXED	FIXED -SRD applications	KWT 11	
17480-17550	BROADCASTING 5.134 5.146	BROADCASTING 5.134 5.146	-SRD applications BROADCASTING	KWT 11	
17550-17900	BROADCASTING	BROADCASTING	-SRD applications BROADCASTING	KWT 11	
17900-17970	AERONAUTICAL MOBILE (R)	AERONAUTICAL MOBILE (R)	AERONAUTICAL MOBILE (R) -SRD applications	KWT 11	
17970-18030	AERONAUTICAL MOBILE (OR)	AERONAUTICAL MOBILE (OR)	AERONAUTICAL MOBILE (OR) -SRD applications	KWT 11	
18030-18052	FIXED	FIXED	FIXED -SRD applications	KWT 11	
18052-18068	FIXED Space research	FIXED Space research	FIXED -SRD applications	KWT 11	
18068-18168	AMATEUR AMATEUR-SATELLITE 5.154	AMATEUR AMATEUR-SATELLITE 5.154	AMATEUR AMATEUR-SAT. SRD applications	KWT 11	
18168-18780	FIXED Mobile except aeronautical mobile	FIXED Mobile except aeronautical mobile	- FIXED -SRD applications	KWT 11	
18780-18900	MARITIME MOBILE	MARITIME MOBILE	-Maritime applications	KWT 11	
18900-19020	BROADCASTING 5.134 5.146	BROADCASTING 5.134 5.146	BROADCASTING SRD applications	KWT 11	
19020-19680	FIXED	FIXED	FIXED -SRD applications	KWT 11	



19 680 - 24 000 kHz Allocation to services

		Anocation to services		
Frequency	ITU Region 1 Allocation	Kuwait National Allocation	Major Utilization	Notes & Remarks
19680-19800	MARITIME MOBILE 5.132	MARITIME MOBILE 5.132	-Maritime applications -SRD applications	KWT 11
19800-19990	FIXED	FIXED	FIXED -SRD applications	KWT 11
19990-19995	STANDARD FREQUENCY AND TIME SIGNAL Space research 5.111	STANDARD FREQUENCY AND TIME SIGNAL Space research 5.111	STANDARD FREQUENCY AND TIME SIGNAL (20 000 kHz -SRD applications	KWT 11
19995-20010	STANDARD FREQUENCY AND TIME SIGNAL (20 000 kHz) 5.111	STANDARD FREQUENCY AND TIME SIGNAL (20 000 kHz) 5.111	STANDARD FREQUENCY AND TIME SIGNAL (20 000 kHz -SRD applications	KWT 11
20010-21000	FIXED Mobile	FIXED Mobile	FIXED -SRD applications	KWT 11
21000-21450	AMATEUR AMATEUR-SATELLITE	AMATEUR AMATEUR-SATELLITE	AMATEUR -SRD applications	KWT 11
21450-21850	BROADCASTING	BROADCASTING	BROADCASTING -SRD applications	KWT 11
21850-21870	FIXED 5.155A 5.155	FIXED 5.155A 5.155	FIXED -SRD applications	KWT 11
21870-21924	FIXED 5.155B	FIXED 5.155B	FIXED -SRD applications	KWT 11
21924-22000	AERONAUTICAL MOBILE (R)	AERONAUTICAL MOBILE (R)	-AERONAUTICAL MOBILE (R) SRD applications	KWT 11
22000-22855	MARITIME MOBILE 5.132 5.156	MARITIME MOBILE 5.132 5.156	-Maritime applications -SRD applications	KWT 11 KWT 7
22855-23000	FIXED 5.156	FIXED 5.156	FIXED -SRD applications	KWT 11
23000-23200	FIXED Mobile except aeronautical mobile (R) 5.156	FIXED Mobile except aeronautical mobile (R) 5.156	FIXED -SRD applications	KWT 11
23200-23350	FIXED 5.156A AERONAUTICAL MOBILE (OR)	FIXED 5.156A AERONAUTICAL MOBILE (OR)	-FIXED -AERONAUTICAL MOBILE (OR) -SRD applications	KWT 11
23350-24000	FIXED MOBILE except aeronautical mobile 5.157	FIXED MOBILE except aeronautical mobile 5.157	FIXED -SRD applications	KWT 11



	24 000 - 27 500 kHz Allocation to services				
Frequency	ITU Region 1 Allocation	Kuwait National Allocation	Major Utilization	Notes & Remarks	
24000-24450	FIXED LAND MOBILE	FIXED LAND MOBILE	FIXED MOBILE -SRD applications	KWT 11	
24450-24600	FIXED LAND MOBILE Radiolocation 5.132A 5.158	FIXED LAND MOBILE Radiolocation 5.132A 5.158	FIXED MOBILE -SRD applications	KWT 11	
24600-24890	FIXED LAND MOBILE	FIXED LAND MOBILE	- FIXED MOBILE -SRD applications	KWT 11	
24890-24990	AMATEUR AMATEUR-SATELLITE	AMATEUR AMATEUR-SATELLITE	-AMATEUR AMATEUR- SATELLITE -SRD applications	KWT 11	
24990-25005	STANDARD FREQUENCY AND TIME SIGNAL (25 000 kHz)	STANDARD FREQUENCY AND TIME SIGNAL (25 000 kHz)	STANDARD FREQUENCY AND TIME SIGNAL -SRD applications	KWT 11	
25005-25010	STANDARD FREQUENCY AND TIME SIGNAL Space research	STANDARD FREQUENCY AND TIME SIGNAL Space research	STANDARD FREQUENCY AND TIME SIGNAL -SRD applications	KWT 11	
25010-25070	FIXED MOBILE except aeronautical mobile	FIXED MOBILE except aeronautical mobile	FIXED MOBILE -SRD applications	KWT 11	
25070-25210	MARITIME MOBILE	MARITIME MOBILE	-Maritime applications -SRD applications	KWT 7 KWT 11	
25210-25550	FIXED MOBILE except aeronautical mobile	FIXED MOBILE except aeronautical mobile	-SRD applications FIXED MOBILE	KWT 11	
25550-25670	RADIO ASTRONOMY 5.149	RADIO ASTRONOMY 5.149	RADIO ASTRONOMY -SRD applications	KWT 11	
25670-26100	BROADCASTING	BROADCASTING	BROADCASTING	KWT 11	
26100-26175	MARITIME MOBILE 5.132	MARITIME MOBILE 5.132	-Maritime applications	KWT 11	
26175-26200	FIXED MOBILE except aeronautical mobile	FIXED MOBILE except aeronautical mobile	FIXED MOBILE -SRD applications	KWT 11	
26200-26350	FIXED MOBILE except aeronautical mobile Radiolocation 5.132A 5.133A	FIXED MOBILE except aeronautical mobile Radiolocation 5.132A 5.133A	FIXED MOBILE -SRD applications	KWT 11	
26350-27500	FIXED MOBILE except aeronautical mobile 5.150	FIXED MOBILE except aeronautical mobile 5.150	-FIXED -MOBILE -C.B -ISM applications -SRD applications	KWT 10 KWT 11	



27.5 - 40.98-MHz Allocation to services					
Frequency	ITU Region 1 Allocation	Kuwait National Allocation	Major Utilization	Notes & Remarks	
27.5-28	METEOROLOGICAL AIDS FIXED MOBILE	METEOROLOGICAL AIDS FIXED MOBILE	FIXED MOBILE -SRD applications	KWT 11	
28-29.7	AMATEUR AMATEUR-SATELLITE	AMATEUR AMATEUR-SATELLITE	AMATEUR AMATEUR- SATELLITE -SRD applications	KWT 4 KWT 11	
29.7-30.005	FIXED MOBILE	FIXED MOBILE	PMR -SRD applications	KWT 11	
30.005-30.01	SPACE OPERATION (satellite identification) FIXED MOBILE SPACE RESEARCH	SPACE OPERATION (satellite identification) FIXED MOBILE SPACE RESEARCH	FIXED MOBILE -SRD applications	KWT 11	
30.01-37.5	FIXED MOBILE	FIXED MOBILE	PMR -SRD applications	KWT 11	
37.5-38.25	FIXED MOBILE Radio astronomy 5.149	FIXED MOBILE Radio astronomy 5.149	PMR -SRD applications	KWT 11	
38.25-39	FIXED MOBILE	FIXED MOBILE	PMR -SRD applications	KWT 11	
39-39.5	FIXED MOBILE Radiolocation 5.132A 5.159	FIXED MOBILE Radiolocation 5.132A 5.159	PMR -SRD applications	KWT 11	
39.5-39.986	FIXED MOBILE	FIXED MOBILE	PMR -SRD applications	KWT 11	
39.986-40.02	FIXED MOBILE Space research	FIXED MOBILE Space research	PMR -SRD applications	KWT 11	
40.02-40.98	FIXED MOBILE 5.150	FIXED MOBILE 5.150	PMR -SRD applications	KWT 11	



40.98 - 87.5 MHz Allocation to services

Frequency	ITU Region 1 Allocation	Kuwait National Allocation	Major Utilization	Notes & Remarks
40.98-41.015	FIXED MOBILE Space research 5.160 5.161	FIXED MOBILE Space research 5.160 5.161	PMR -SRD applications	KWT 11
41.015-42	FIXED MOBILE 5.160 5.161 5.161A	FIXED MOBILE 5.160 5.161 5.161A	PMR -SRD applications	KWT 11
42-42.5	FIXED MOBILE Radiolocation 5.132A 5.160 5.161B	FIXED MOBILE Radiolocation 5.132A 5.160 5.161B	PMR -SRD applications	KWT 11
42.5-44	FIXED MOBILE 5.160 5.161 5.161A	FIXED MOBILE 5.160 5.161 5.161A	PMR -SRD applications	KWT 11
44-47	FIXED MOBILE 5.162 5.162A	FIXED MOBILE 5.162 5.162A	PMR -SRD applications	KWT 11
47-68	BROADCASTING 5.162A 5.163 5.164 5.165 5.169 5.171	BROADCASTING 5.162A 5.163 5.164 5.165 5.169 5.171	Amateur -SRD applications	KWT6 KWT 11
68-74.8	FIXED MOBILE except aeronautical mobile 5.149 5.175 5.177 5.179	FIXED MOBILE except aeronautical mobile 5.149 5.175 5.177 5.179	PMR	
74.8-75.2	AERONAUTICAL RADIONAVIGATION 5.180 5.181	AERONAUTICAL RADIONAVIGATION 5.180 5.181	AERONAUTICAL RADIONAVIG- ATION	
75.2-87.5	FIXED MOBILE except aeronautical mobile 5.175 5.179 5.187	FIXED MOBILE except aeronautical mobile 5.175 5.179 5.187	PMR	



87.5 - 137.175 MHz Allocation to services

Frequency	ITU Region 1 Allocation	Kuwait National Allocation	Major Utilisation	Notes & Remarks
87.5-100	BROADCASTING 5.190	BROADCASTING 5.190	BROADCASTING (FM) -SRD applications	KWT 11 KWT 12
100-108	BROADCASTING 5.192 5.194	BROADCASTING 5.192 5.194	BROADCASTING (FM) -SRD applications	KWT11 KWT 12
108-117.975	AERONAUTICAL RADIONAVIGATION 5.197 5.197A	AERONAUTICAL RADIONAVIGATION 5.197 5.197A	AERONAUTICAL RADIONAVIGAT- ION	
117.975-137	AERONAUTICAL MOBILE (R) 5.111 5.200 5.201 5.202	AERONAUTICAL MOBILE (R) 5.111 5.200 5.201 5.202	AERONAUTICAL MOBILE (R)	
137-137.025	SPACE OPERATION (space-to-Earth) METEOROLOGICAL-SATELLITE (space-to-Earth) MOBILE-SATELLITE (space-to-Earth) 5.208A 5.208B 5.209 SPACE RESEARCH (space-to-Earth) Fixed Mobile except aeronautical mobile (R) 5.204 5.205 5.206 5.207 5.208	SPACE OPERATION (space-to-Earth) METEOROLOGICAL- SATELLITE (space-to-Earth) MOBILE-SATELLITE (space-to-Earth) 5.208A 5.208B 5.209 SPACE RESEARCH (space-to-Earth) FIXED MOBILE except aeronautical mobile (R) 5.204 5.205 5.206 5.207 5.208	-FIXED -MOBILE	
137.025-137.175	SPACE OPERATION (space-to-Earth) METEOROLOGICAL-SATELLITE (space-to-Earth) SPACE RESEARCH (space-to-Earth) Fixed Mobile except aeronautical mobile (R) Mobile-satellite (space-to-Earth) 5.208A 5.208B 5.209 5.204 5.205 5.206 5.207 5.208	SPACE OPERATION (space-to-Earth) METEOROLOGICAL- SATELLITE (space-to-Earth) SPACE RESEARCH (space-to-Earth) FIXED MOBILE except aeronautical mobile (R) Mobile-satellite (space-to-Earth) 5.208A 5.208B 5.209 5.204 5.205 5.206 5.207 5.208	-FIXED -MOBILE	



137.175 - 143.6 MHz Allocation to services				
Frequency	ITU Region 1 Allocation	Kuwait National Allocation	Major Utilisation	Notes & Remarks
137.175-137.825	SPACE OPERATION (space-to-Earth) METEOROLOGICAL- SATELLITE (space-to-Earth) MOBILE-SATELLITE (space-to-Earth) 5.208A 5.208B 5.209 SPACE RESEARCH (space-to-Earth) Fixed Mobile except aeronautical mobile (R) 5.204 5.205 5.206 5.207 5.208	SPACE OPERATION (space-to-Earth) METEOROLOGICAL-SATELLITE (space-to-Earth) MOBILE-SATELLITE (space-to-Earth) 5.208A 5.208B 5.209 SPACE RESEARCH (space-to-Earth) FIXED MOBILE except aeronautical mobile (R) 5.204 5.205 5.206 5.207 5.208	-FIXED -MOBILE	
137.825-138	SPACE OPERATION (space-to-Earth) METEOROLOGICAL- SATELLITE (space to-Earth) SPACE RESEARCH (space-to-Earth) Fixed Mobile except aeronautical mobile (R) Mobile-satellite (space-to- Earth) 5.208A 5.208B 5.209 5.204 5.205 5.206 5.207 5.208	SPACE OPERATION (space-to-Earth) METEOROLOGICAL-SATELLITE (space to-Earth) SPACE RESEARCH (space-to-Earth) FIXED MOBILE except aeronautical mobile (R) Mobile-satellite (space-to-Earth) 5.208A 5.208B 5.209 5.204 5.205 5.206 5.207 5.208	-FIXED -MOBILE	
138-143.6	AERONAUTICAL MOBILE (OR) 5.210 5.211 5.212 5.214	LAND MOBILE AERONAUTICAL MOBILE (OR) MARITIME MOBILE 5.210 5.211 5.212 5.214	LAND MOBILE -SRD applications	KWT 1 KWT 11



	143.6 - 148 MHz Allocation to services				
Frequency	ITU Region 1 Allocation	Kuwait National Allocation	Major Utilisation	Notes & Remarks	
143.6-143.65	AERONAUTICAL MOBILE (OR) SPACE RESEARCH (space-to-Earth) 5.211 5.212 5.214	LAND MOBILE AERONAUTICAL MOBILE (OR) SPACE RESEARCH (space-to-Earth) MARITIME MOBILE 5.211 5.212 5.214	LAND MOBILE	KWT 1	
143.65-144	AERONAUTICAL MOBILE (OR) 5.210 5.211 5.212 5.214	LAND MOBILE MARITIME MOBILE AERONAUTICAL MOBILE (OR) 5.210 5.211 5.212 5.214	LAND MOBILE	KWT 1	
144-146	AMATEUR AMATEUR-SATELLITE 5.216	AMATEUR AMATEUR-SATELLITE 5.216	AMATEUR AMATEUR SAT.	KWT 6	
146-148	FIXED MOBILE except aeronautical mobile (R)	FIXED MOBILE except aeronautical mobile (R)	PMR/PAMR	KWT 2	



	148 - 156.8125 MHz Allocation to services				
Frequency	ITU Region 1 Allocation	Kuwait National Allocation	Major Utilisation	Notes & Remarks	
148-149.9	FIXED MOBILE except aeronautical mobile (R) MOBILE-SATELLITE (Earth-to-space) 5.209 5.218 5.219 5.221	FIXED MOBILE except aeronautical mobile (R) Mobile-satellite (Earth-to- space) 5.209 5.218 5.219 5.221	PMR/PAMR	KWT 1	
149.9-150.05	MOBILE-SATELLITE (Earth-to-space) 5.209 5.220	MOBILE-SATELLITE (Earth- to-space) 5.209 5.220	MOBILE-SATELLITE (Earth-to-space)		
150.05-153	FIXED MOBILE except aeronautical mobile RADIO ASTRONOMY 5.149	FIXED MOBILE except aeronautical mobile RADIO ASTRONOMY 5.149	PMR/PAMR	KWT 2	
153-154	FIXED MOBILE except aeronautical mobile (R) Meteorological aids	FIXED MOBILE except aeronautical mobile (R) Meteorological aids	PMR/PAMR	KWT 1	
154-156.4875	FIXED MOBILE except aeronautical mobile (R) 5.225A 5.226	FIXED MOBILE except aeronautical mobile (R) 5.225A 5.226	PMR/PAMR	KWT 2	
156.4875- 156.5625	MARITIME MOBILE (distress and calling via DSC) 5.111 5.226 5.227	MARITIME MOBILE (distress and calling via DSC) 5.111 5.226 5.227	MARITIME applications	KWT 9	
156.5625-156.7625	FIXED MOBILE except aeronautical mobile (R) 5.226	FIXED MOBILE except aeronautical mobile (R) 5.226	MARITIME applications	KWT 9	
156.7625-156.7875	MARITIME MOBILE Mobile-satellite (Earth-to- space) 5.111 5.226 5.228	MARITIME MOBILE Mobile-satellite (Earth-to- space) 5.111 5.226 5.228	MARITIME applications	KWT 9	
156.7875- 156.8125	MARITIME MOBILE (distress and calling) 5.111 5.226	MARITIME MOBILE (distress and calling) 5.111 5.226	MARITIME applications	KWT 9	



156.8125 - 223 MHz Allocation to services					
Frequency	ITU Region 1 Allocation	Kuwait National Allocation	Major Utilisation	Notes & Remarks	
156.8125-156.8375	MARITIME MOBILE Mobile-satellite (Earth-to- space) 5.111 5.226 5.228	MARITIME MOBILE Mobile-satellite (Earth-to-space) 5.111 5.226 5.228	MARITIME	KWT 9	
156.8375-161.9375	FIXED MOBILE except aeronautical mobile 5.226	FIXED MOBILE except aeronautical mobile 5.226	MARITIME	KWT 9	
161.9375-161.9625	FIXED MOBILE except aeronautical mobile Maritime mobile-satellite (Earth-to-space) 5.228AA 5.226	FIXED MOBILE except aeronautical mobile Maritime mobile-satellite (Earth- to-space) 5.228AA 5.226	MARITIME	KWT 9	
161.9625-161.9875	FIXED MOBILE except aeronautical mobile Mobile-satellite (Earth-to- space) 5.228F 5.226 5.228A 5.228B	FIXED MOBILE except aeronautical mobile Mobile-satellite (Earth-to-space) 5.228F 5.226 5.228A 5.228B	AIS 1	KWT 7	
161.9875-162.0125	FIXED MOBILE except aeronautical mobile Maritime mobile-satellite (Earth-to-space) 5.228AA 5.226 5.229	FIXED MOBILE except aeronautical mobile Maritime mobile-satellite (Earth- to-space) 5.228AA 5.226 5.229	AIS 1	KWT 7	
162.0125-162.0375	FIXED MOBILE except aeronautical mobile Mobile-satellite (Earth-to- space) 5.228F 5.226 5.228A 5.228B 5.229	FIXED MOBILE except aeronautical mobile Mobile-satellite (Earth-to-space) 5.228F 5.226 5.228A 5.228B 5.229	AIS 2 PMR	KWT 2 KWT 7	
162.0375-174	FIXED MOBILE except aeronautical mobile 5.226 5.229	FIXED MOBILE except aeronautical mobile 5.226 5.229	PMR KWT 11	KWT 1 KWT 2 KWT 11	
174-223	BROADCASTING 5.235 5.237 5.243	BROADCASTING 5.235 5.237 5.243	BROADCASTING T-DAB+	KWT 12	



223 - 315 MHz Allocation to services					
Frequency	ITU Region 1 Allocation	Kuwait National Allocation	Major Utilisation	Notes & Remarks	
223-230	BROADCASTING Fixed Mobile 5.243 5.246 5.247	BROADCASTING AERONAUTICAL RADIONAVIGATION Mobile Fixed 5.243 5.246 5.247	BROADCASTING T-DAB+	KWT 12	
230-235	FIXED MOBILE 5.247 5.251 5.252	FIXED MOBILE AERONAUTICAL RADIONAVIGATION 5.247 5.251 5.252	-FIXED -MOBILE -AERONAUTICAL RADIONAVIGATION		
235-267	FIXED MOBILE 5.111 5.252 5.254 5.256 5.256A	FIXED MOBILE 5.111 5.252 5.254 5.256 5.256A	FIXED MOBILE	KWT 9	
267-272	FIXED MOBILE Space operation (space-to-Earth) 5.254 5.257	FIXED MOBILE Space operation (space-to-earth) 5.254 5.257	FIXED MOBILE		
272-273	SPACE OPERATION (space-to- Earth) FIXED MOBILE 5.254	SPACE OPERATION (space-to- Earth) FIXED MOBILE 5.254	FIXED MOBILE		
273-312	FIXED MOBILE 5.254	FIXED MOBILE 5.254	FIXED MOBILE	KWT 2	
312-315	FIXED MOBILE Mobile-satellite (Earth-to-space) 5.254 5.255	FIXED MOBILE Mobile-satellite (Earth-to-space) 5.254 5.255	FIXED MOBILE SRD applications	KWT 2 KWT 11	



315 - 400.15 MHz
Allocation to services

Anocation to services					
Frequency	ITU Region 1 Allocation	Kuwait National Allocation	Major Utilisation	Notes & Remarks	
315-322	FIXED MOBILE 5.254	FIXED MOBILE 5.254	FIXED MOBILE SRD applications	KWT 2 KWT 11	
322-328.6	FIXED MOBILE RADIO ASTRONOMY 5.149	FIXED MOBILE RADIO ASTRONOMY 5.149	FIXED MOBILE	KWT 2	
328.6-335.4	AERONAUTICAL RADIONAVIGATION 5.258 5.259	AERONAUTICAL RADIONAVIGATION 5.258 5.259	AERONAUTICAL RADIONAVIGATI ON		
335.4-387	FIXED MOBILE 5.254	FIXED MOBILE 5.254	PMR/PAMR -TETRA	KWT 2	
387-390	FIXED MOBILE Mobile-satellite (space-to-Earth) 5.208A 5.208B 5.254 5.255	FIXED MOBILE Mobile-satellite (space-to-Earth) 5.208A 5.208B 5.254 5.255	PMR/PAMR -TETRA	KWT 2	
390-399.9	FIXED MOBILE 5.254	FIXED MOBILE 5.254	-TETRA	KWT 2	
399.9-400.05	MOBILE-SATELLITE (Earth-to- space) 5.209 5.220	MOBILE-SATELLITE (Earth-to-space) 5.209 5.220	-MOBILE- SATELLITE (Earth- to-space)		
400.05-400.15	STANDARD FREQUENCY AND TIME SIGNAL SATELLITE (400.1 MHz) 5.261 5.262	STANDARD FREQUENCY AND TIME SIGNAL SATELLITE (400.1 MHz) FIXED MOBILE 5.261 5.262	-LAND MOBILE -STANDARD FREQUENCY AND TIME SIGNAL SATELLITE (400.1 MHz)	KWT 2	



400.15 - 406 MHz Allocation to services

		Anocation to services		
Frequency	ITU Region 1 Allocation	Kuwait National Allocation	Major Utilisation	Notes & Remarks
400.15-401	METEOROLOGICAL AIDS METEOROLOGICAL-SATELLITE (space-to-Earth) MOBILE-SATELLITE (space-to-Earth) 5.208A 5.208B 5.209 SPACE RESEARCH (space-to-Earth) 5.263 Space operation (space-to-Earth) 5.262 5.264	METEOROLOGICAL AIDS METEOROLOGICAL- SATELLITE (space-to-Earth) MOBILE-SATELLITE (space-to-Earth) 5.208A 5.208B 5.209 SPACE RESEARCH (space-to-Earth) 5.263 FIXED MOBILE Space operation (space-to-Earth) 5.262 5.264	LAND MOBILE	KWT 2
401-402	METEOROLOGICAL AIDS SPACE OPERATION (space-to-Earth) EARTH EXPLORATION- SATELLITE (Earth-to space) METEOROLOGICAL-SATELLITE (Earth-to-space) Fixed Mobile except aeronautical mobile	METEOROLOGICAL AIDS SPACE OPERATION (space-to-Earth) EARTH EXPLORATION-SATELLITE (Earth-to space) METEOROLOGICAL-SATELLITE (Earth-to-space) Fixed Mobile except aeronautical mobile	-Meteorological radio sounds -SRD applications	KWT 11
402-403	METEOROLOGICAL AIDS EARTH EXPLORATION- SATELLITE (Earth-to space) METEOROLOGICAL-SATELLITE (Earth-to-space) Fixed Mobile except aeronautical mobile	METEOROLOGICAL AIDS EARTH EXPLORATION- SATELLITE (Earth-to space) METEOROLOGICAL- SATELLITE (Earth-to-space) Fixed Mobile except aeronautical mobile	-Meteorological radio sounds -SRD applications	KWT 11
403-406	METEOROLOGICAL AIDS Fixed Mobile except aeronautical mobile 5.265	METEOROLOGICAL AIDS Fixed Mobile except aeronautical mobile 5.265	-Meteorological radio sounds -SRD applications	KWT 11



		406 - 440 MHz Allocation to services		
Frequency	ITU Region 1 Allocation	Kuwait National Allocation	Major Utilisation	Notes & Remarks
406-406.1	MOBILE-SATELLITE (Earth-to-space) 5.265 5.266 5.267	MOBILE-SATELLITE (Earth-to-space) 5.265 5.266 5.267	Satellite EPIRB	Emergency Position Indicating Radio Beacon (EPIRB)
406.1-410	FIXED MOBILE except aeronautical mobile RADIO ASTRONOMY 5.149 5.265	FIXED MOBILE except aeronautical mobile RADIO ASTRONOMY 5.149 5.265	Analogue and digital land mobile PMR/PAMR	
410-420	FIXED MOBILE except aeronautical mobile SPACE RESEARCH (space-to- space) 5.268	FIXED MOBILE except aeronautical mobile SPACE RESEARCH (space-to- space) 5.268	-TETRA -PMR/PAMR	
420-430	FIXED MOBILE except aeronautical mobile Radiolocation 5.269 5.270 5.271	FIXED MOBILE except aeronautical mobile Radiolocation 5.269 5.270 5.271	-TETRA -PMR/PAMR	KWT 2
430-432	AMATEUR RADIOLOCATION 5.271 5.274 5.275 5.276 5.277	AMATEUR RADIOLOCATION MOBILE except aeronautical mobile FIXED 5.271 5.274 5.275 5.276 5.277	PMR/PAMR	
432-438	AMATEUR RADIOLOCATION Earth exploration-satellite (active) 5.279A 5.138 5.271 5.276 5.277 5.280 5.281 5.282	AMATEUR RADIOLOCATION MOBILE except aeronautical mobile FIXED Earth exploration-satellite (active) 5.279A 5.138 5.271 5.276 5.277 5.280 5.281 5.282	-AMATEUR -SRD applications -ISM band	KWT 6 KWT 10 KWT 11
438-440	AMATEUR RADIOLOCATION 5.271 5.274 5.275 5.276 5.277 5.283	AMATEUR RADIOLOCATION MOBILE except aeronautical mobile FIXED 5.271 5.274 5.275 5.276 5.277 5.283	-PMR/PAMR	



440 - 460 MHz Allocation to services

		Anocation to services	Major	Notes &
Frequency	ITU Region 1 Allocation	Kuwait National Allocation	Utilisation	Remarks
440-450	FIXED MOBILE except aeronautical mobile Radiolocation 5.269 5.270 5.271 5.284 5.285 5.286	FIXED MOBILE except aeronautical mobile Radiolocation 5.269 5.270 5.271 5.284 5.285 5.286	-PMR/PAMR -SRD applications	KWT 2 KWT 11
450-455	FIXED MOBILE 5.286AA 5.209 5.271 5.286 5.286A 5.286B 5.286C 5.286D 5.286E	FIXED MOBILE 5.286AA 5.209 5.271 5.286 5.286A 5.286B 5.286C 5.286D 5.286E	-PMR	KWT 1
455-456	FIXED MOBILE 5.286AA 5.209 5.271 5.286A 5.286B 5.286C 5.286E	FIXED MOBILE 5.286AA 5.209 5.271 5.286A 5.286B 5.286C 5.286E	-PMR	KWT 1
456-459	FIXED MOBILE 5.286AA 5.271 5.287 5.288	FIXED MOBILE 5.286AA 5.271 5.287 5.288	-PMR	KWT 1
459-460	FIXED MOBILE 5.286AA 5.209 5.271 5.286A 5.286B 5.286C 5.286E	FIXED MOBILE 5.286AA 5.209 5.271 5.286A 5.286B 5.286C 5.286E	-PMR	KWT 1



460 - 942 MHz Allocation to services

Frequency	ITU Region 1 Allocation	Kuwait National Allocation	Major Utilisation	Notes & Remarks
460-470	FIXED MOBILE 5.286AA Meteorological-satellite (space-to-Earth) 5.287 5.288 5.289 5.290	FIXED MOBILE 5.286AA Meteorological-satellite (space-to-Earth) 5.287 5.288 5.289 5.290	-PMR	KWT 1
470-694	BROADCASTING 5.149 5.291A 5.294 5.296 5.300 5.304 5.306 5.311A 5.312	BROADCASTING Land Mobile Mobile except aeronautical mobile Fixed 5.149 5.291A 5.294 5.296 5.300 5.304 5.306 5.311A 5.312	BROADCASTING DVB-T	KWT 12
694-790	MOBILE except aeronautical mobile 5.312A 5.317A BROADCASTING 5.300 5.311A 5.312	MOBILE except aeronautical mobile 5.312A 5.317A 5.300 5.311A 5.312	IMT	KWT 4
790-862	FIXED MOBILE except aeronautical mobile 5.316B 5.317A BROADCASTING 5.312 5.319	FIXED MOBILE except aeronautical mobile 5.316B 5.317A 5.312 5.319	IMT	KWT 4
862-890	FIXED MOBILE except aeronautical mobile 5.317A BROADCASTING 5.322 5.319 5.323	FIXED MOBILE except aeronautical mobile 5.317A 5.322 5.319 5.323	-IMT -SRD applications	KWT 4 KWT 11 -GSM-R Railway Systems (876 - 880 MHz paired with 921 - 925 MHz)
890-942	FIXED MOBILE except aeronautical mobile 5.317A BROADCASTING 5.322 Radiolocation 5.323	MOBILE except aeronautical mobile 5.317A 5.322 5.323	IMT -GSM-R Railway Systems (876 – 880 MHz paired with 921 - 925 MHz) -SRD applications	KWT 4 KWT 11



		942 - 1 240 MHz Allocation to services		
Frequency	ITU Region 1 Allocation	Kuwait National Allocation	Major Utilization	Notes & Remarks
942-960	FIXED MOBILE except aeronautical mobile 5.317A BROADCASTING 5.322 5.323	MOBILE except aeronautical mobile 5.317A5.322 5.323	IMT	KWT 4
960-1164	AERONAUTICAL MOBILE (R) 5.327A AERONAUTICAL RADIONAVIGATION 5.328 5.328AA	AERONAUTICAL MOBILE (R) 5.327A AERONAUTICAL RADIONAVIGATION 5.328 5.328AA	NAVIGATION SYSTEMS	
1164-1215	AERONAUTICAL RADIONAVIGATION 5.328 RADIONAVIGATION-SATELLITE (space-to-Earth) (space-to-space) 5.328B 5.328A	AERONAUTICAL RADIONAVIGATION 5.328 RADIONAVIGATION-SATELLITE (space-to-Earth) (space-to-space) 5.328B 5.328A	NAVIGATION SYSTEMS	-GPS - GLONASS -GALILEO
1215-1240	EARTH EXPLORATION- SATELLITE (active) RADIOLOCATION RADIONAVIGATION-SATELLITE (space-to-Earth) (space-to-space) 5.328B 5.329 5.329A SPACE RESEARCH (active) 5.330 5.331 5.332	EARTH EXPLORATION-SATELLITE (active) RADIOLOCATION RADIONAVIGATION-SATELLITE (space-to-Earth) (space-to-space) SPACE RESEARCH (active) RADIONAVIGATION MOBILE FIXED 5.330 5.331 5.332 5.328B 5.329 5.329A	RADIOLOCA- TION AND RADIONAVI- GATION SYSTEMS -SATELLITE NAVIGATION	-GPS - GLONASS



1 240 - 1 427 MHz				
		Allocation to services		
Frequency	ITU Region 1 Allocation	Kuwait National Allocation	Major Utilization	Notes & Remarks
1240-1300	EARTH EXPLORATION- SATELLITE (active) RADIOLOCATION RADIONAVIGATION-SATELLITE (space-to-Earth) (space-to-space) 5.328B 5.329 5.329A SPACE RESEARCH (active) Amateur 5.282 5.330 5.331 5.332 5.335 5.335A	EARTH EXPLORATION- SATELLITE (active) RADIOLOCATION RADIONAVIGATION- SATELLITE (space-to-Earth) (space-to-space) 5.328B 5.329 5.329A SPACE RESEARCH (active) RADIONAVIGATION MOBILE FIXED Amateur 5.282 5.330 5.331 5.332 5.335 5.335A	RADIOLOCATION AND RADIONAVI- GATION SYSTEMS	-GLONASS -GALILEO
1300-1350	RADIOLOCATION AERONAUTICAL RADIONAVIGATION 5.337 RADIONAVIGATION-SATELLITE (Earth-to-space) 5.149 5.337A	RADIOLOCATION AERONAUTICAL RADIONAVIGATION 5.337 RADIONAVIGATION- SATELLITE (Earth-to-space) 5.149 5.337A	RADIOLOCATION AND RADIONAVI- GATION SYSTEMS	
1350-1400	FIXED MOBILE RADIOLOCATION 5.149 5.338 5.338A 5.339	FIXED MOBILE RADIOLOCATION 5.149 5.338 5.338A 5.339	-Radar system	
1400-1427	EARTH EXPLORATION- SATELLITE (passive) RADIO ASTRONOMY SPACE RESEARCH (passive) 5.340 5.341	EARTH EXPLORATION- SATELLITE (passive) RADIO ASTRONOMY SPACE RESEARCH (passive) 5.340 5.341	-Passive application	KWT 8



	1 427 - 1 525 MHz Allocation to services				
Frequency	ITU Region 1 Allocation	Kuwait National Allocation	Major Utilization	Notes & Remarks	
1427-1429	SPACE OPERATION (Earth-to-space) FIXED MOBILE except aeronautical mobile 5.341A 5.341B 5.341C 5.338A 5.341	SPACE OPERATION (Earth-to-space) FIXED MOBILE except aeronautical mobile 5.341A 5.341B 5.341C 5.338A 5.341	IMT	KWT 4	
1429-1452	FIXED MOBILE except aeronautical mobile 5.341A 5.338A 5.341 5.342	FIXED MOBILE except aeronautical mobile 5.341A 5.338A 5.341 5.342	IMT	KWT 4	
1452-1492	FIXED MOBILE except aeronautical mobile 5.346 BROADCASTING BROADCASTING-SATELLITE 5.208B 5.341 5.342 5.345	FIXED MOBILE except aeronautical mobile 5.346 BROADCASTING BROADCASTING-SATELLITE 5.208B 5.341 5.342 5.345	IMT	KWT 4	
1492-1518	FIXED MOBILE except aeronautical mobile 5.341A 5.341 5.342	FIXED MOBILE except aeronautical mobile 5.341A 5.341 5.342	IMT	KWT 4	
1518-1525	FIXED MOBILE except aeronautical mobile MOBILE-SATELLITE (space-to-Earth) 5.348 5.348A 5.348B 5.351A 5.341 5.342	FIXED MOBILE except aeronautical mobile MOBILE-SATELLITE (space to-Earth) 5.348 5.348A 5.348B 5.351A 5.341 5.342	-FIXED -Mobile satellite applications		



1 525 - 1 610 MHz Allocation to services				
Frequency	ITU Region 1 Allocation	Kuwait National Allocation	Major Utilization	Notes & Remarks
1525-1530	SPACE OPERATION (space-to-Earth) FIXED MOBILE-SATELLITE (space-to-Earth) 5.208B 5.351A Earth exploration-satellite Mobile except aeronautical mobile 5.349 5.341 5.342 5.350 5.351 5.352A 5.354	SPACE OPERATION (space-to-Earth) FIXED MOBILE-SATELLITE (space-to-Earth) 5.208B 5.351A Earth exploration-satellite MOBILE except aeronautical mobile 5.349 5.341 5.342 5.350 5.351 5.352A 5.354	-FIXED -Mobile satellite applications	
1530-1535	SPACE OPERATION (space-to-Earth) MOBILE-SATELLITE (space-to-Earth) 5.208B 5.351A 5.353A Earth exploration-satellite Fixed Mobile except aeronautical mobile	SPACE OPERATION (space-to-Earth) MOBILE-SATELLITE (space-to-Earth) 5.208B 5.351A 5.353A Earth exploration-satellite Fixed Mobile except aeronautical mobile	-Mobile satellite applications	KWT 9
1535-1559	MOBILE-SATELLITE (space to-Earth) 5.208B 5.351A 5.341 5.351 5.353A 5.354 5.355 5.356 5.357 5.357A 5.359 5.362A	MOBILE-SATELLITE (space to-Earth) 5.208B 5.351A 5.341 5.351 5.353A 5.354 5.355 5.356 5.357 5.357A 5.359 5.362A	-Mobile satellite applications	KWT 9
1559-1610	AERONAUTICAL RADIONAVIGATION RADIONAVIGATION- SATELLITE (space-to-Earth) (space-to-space) 5.208B 5.328B 5.329A 5.341	AERONAUTICAL RADIONAVIGATION RADIONAVIGATION- SATELLITE (space-to-Earth) (space-to-space) 5.208B 5.328B 5.329A 5.341	-Satellite Navigation	-GPS -GLONASS -GALILEO REC. ITU_R M.1787



1610 - 1626.5 MHz Allocation to services					
Frequency	ITU Region 1 Allocation	Kuwait National Allocation	Major Utilization	Notes & Remarks	
1610-1610.6	MOBILE-SATELLITE (Earth-to-space) 5.351A AERONAUTICAL RADIONAVIGATION 5.341 5.355 5.359 5.364 5.366 5.367 5.368 5.369 5.3715.372	MOBILE-SATELLITE (Earth-to-space) 5.351A AERONAUTICAL RADIONAVIGATION 5.341 5.355 5.359 5.364 5.366 5.367 5.368 5.369 5.371 5.372	-Mobile satellite applications		
1610.6-1613.8	MOBILE-SATELLITE (Earth-to-space) 5.351A RADIO ASTRONOMY AERONAUTICAL RADIONAVIGATION 5.149 5.341 5.355 5.359 5.364 5.366 5.367 5.368 5.369 5.371 5.372	MOBILE-SATELLITE (Earth-to-space) 5.351A RADIO ASTRONOMY AERONAUTICAL RADIONAVIGATION 5.149 5.341 5.355 5.359 5.364 5.366 5.367 5.368 5.369 5.371 5.372	-Mobile satellite applications		
1613.8-1626.5	MOBILE-SATELLITE (Earth-to-space) 5.351A AERONAUTICAL RADIONAVIGATION Mobile-satellite (space to-Earth) 5.208B 5.341 5.355 5.359 5.364 5.365 5.366 5.367 5.368 5.369 5.371 5.372	MOBILE-SATELLITE (Earth-to-space) 5.351A AERONAUTICAL RADIONAVIGATION Mobile-satellite (space to-Earth) 5.208B 5.341 5.355 5.359 5.364 5.365 5.366 5.367 5.368 5.369 5.371 5.372	-Mobile satellite applications		



1626.5 - 1668.4 MHz Allocation to services					
Frequency	ITU Region 1 Allocation	Kuwait National Allocation	Major Utilization	Notes & Remarks	
1626.5-1660	MOBILE-SATELLITE (Earth-to-space) 5.351A 5.341 5.351 5.353A 5.354 5.355 5.357A 5.359 5.362A 5.374 5.375 5.376	MOBILE-SATELLITE (Earth-to-space) 5.351A 5.341 5.351 5.353A 5.354 5.355 5.357A 5.359 5.362A 5.374 5.375 5.376	-Mobile satellite applications - Distress and safety communications	KWT9	
1660-1660.5	MOBILE-SATELLITE (Earth-to-space) RADIO ASTRONOMY 5.351A 5.149 5.341 5.351 5.354 5.362A 5.376A	MOBILE-SATELLITE (Earth-to-space) RADIO ASTRONOMY 5.351A 5.149 5.341 5.351 5.354 5.362A 5.376A	-Mobile satellite applications - Radio Astronomy Applications		
1660.5-1668	RADIO ASTRONOMY SPACE RESEARCH (passive) Fixed Mobile except aeronautical mobile 5.149 5.341 5.379 5.379A	RADIO ASTRONOMY SPACE RESEARCH (passive) Fixed Mobile except aeronautical Mobile 5.149 5.341 5.379 5.379A	- Radio Astronomy Applications	KWT 8	
1668-1668.4	MOBILE-SATELLITE (Earth-to-space) 5.351A 5.379B 5.379C RADIO ASTRONOMY SPACE RESEARCH (passive) Fixed Mobile except aeronautical mobile 5.149 5.341 5.379 5.379A	MOBILE-SATELLITE (Earth-to-space) 5.351A 5.379B 5.379C RADIO ASTRONOMY SPACE RESEARCH (passive) Fixed Mobile except aeronautical mobile 5.149 5.341 5.379 5.379A	- Radio Astronomy Applications	KWT 8	



	Allocation to services					
Frequency	ITU Region 1 Allocation	Kuwait National Allocation	Major Utilization	Notes & Remarks		
1668.4-1670	METEOROLOGICAL AIDS FIXED MOBILE except aeronautical mobile MOBILE-SATELLITE (Earth-to space) 5.351A 5.379B 5.379C RADIO ASTRONOMY 5.149 5.341 5.379D 5.379E	METEOROLOGICAL AIDS FIXED MOBILE except aeronautical mobile MOBILE-SATELLITE (Earth-to space) 5.351A 5.379B 5.379C RADIO ASTRONOMY 5.149 5.341 5.379D 5.379E	Meteorological applications - Radio Astronomy Applications			
1670-1675	METEOROLOGICAL AIDS FIXED METEOROLOGICAL- SATELLITE (space-to-Earth) MOBILE MOBILE-SATELLITE (Earth-to space) 5.351A 5.379B 5.341 5.379D 5.379E 5.380A	METEOROLOGICAL AIDS FIXED METEOROLOGICAL-SATELLITE (space-to-Earth) MOBILE MOBILE-SATELLITE (Earth-to space) 5.351A 5.379B 5.341 5.379D 5.379E 5.380A	Meteorological applications - Radio Astronomy Applications			
1675-1690	METEOROLOGICAL AIDS FIXED METEOROLOGICAL- SATELLITE (space-to-Earth) MOBILE except aeronautical mobile 5.341	METEOROLOGICAL AIDS FIXED METEOROLOGICAL- SATELLITE (space-to-Earth) MOBILE except aeronautical mobile 5.341	Meteorological applications			
1690-1700	METEOROLOGICAL AIDS METEOROLOGICAL- SATELLITE (space-to-Earth) Fixed Mobile except aeronautical mobile 5.289 5.341 5.382	METEOROLOGICAL AIDS METEOROLOGICAL- SATELLITE (space-to-Earth) FIXED MOBILE except aeronautical mobile 5.289 5.341 5.382	Meteorological applications			
1700-1710	FIXED METEOROLOGICAL-SATELLITE (space-to-Earth) MOBILE except aeronautical mobile 5.289 5.341	FIXED METEOROLOGICAL-SATELLITE (space-to-Earth) MOBILE except aeronautical mobile 5.289 5.341	Meteorological applications			

1668.4 - 1 710 MHz



	1 710 - 2 110 MHz Allocation to services			
Frequency	ITU Region 1 Allocation	Kuwait National Allocation	Major Utilization	Notes & Remarks
1710-1930	FIXED MOBILE 5.384A 5.388A 5.388B 5.149 5.341 5.385 5.386 5.387 5.388	FIXED MOBILE 5.384A 5.388A 5.388B 5.149 5.341 5.385 5.386 5.387 5.388	-IMT -DECT -SRD applications	KWT 4 KWT 11
1930-1970	FIXED MOBILE 5.388A 5.388B 5.388	FIXED MOBILE 5.388A 5.388B 5.388	IMT	KWT 4
1970-1980	FIXED MOBILE 5.388A 5.388B 5.388	FIXED MOBILE 5.388A 5.388B 5.388	IMT	KWT 4
1980-2010	FIXED MOBILE MOBILE-SATELLITE (Earth-to-space) 5.351A 5.388 5.389A 5.389B 5.389F	FIXED MOBILE MOBILE-SATELLITE (Earth-to-space) 5.351A 5.388 5.389A 5.389B 5.389F	-IMT Terrestrial -Mobile satellite applications	KWT 4
2010-2025	FIXED MOBILE 5.388A 5.388B 5.388	FIXED MOBILE 5.388A 5.388B 5.388	IMT	KWT 4
2025-2110	SPACE OPERATION (Earth-to-space) (space-to-space) EARTH EXPLORATION-SATELLITE (Earth-to-space) (space-to-space) FIXED MOBILE 5.391 SPACE RESEARCH (Earth-to-space) (space-to-space) 5.392	SPACE OPERATION (Earth-to-space) (space-to-space) EARTH EXPLORATION- SATELLITE (Earth-to-space)	-FIXED -MOBILE	



2 110 - 2 300 MHz Allocation to services

Frequency	ITU Region 1 Allocation	Kuwait National Allocation	Major Utilization	Notes & Remarks	
2110-2120	FIXED MOBILE 5.388A 5.388B SPACE RESEARCH (deep space) (Earth-to-space) 5.388	FIXED MOBILE 5.388A 5.388B SPACE RESEARCH (deep space) (Earth-to-space) 5.388	IMT	KWT 4	
2120-2160	FIXED MOBILE 5.388A 5.388B 5.388	FIXED MOBILE 5.388A 5.388B 5.388	IMT	KWT 4	
2160-2170	FIXED MOBILE 5.388A 5 .388B 5.388	FIXED MOBILE 5.388A 5.388B 5.388	IMT	KWT 4	
2170-2200	FIXED MOBILE MOBILE-SATELLITE (space-to-Earth) 5.351A 5.388 5.389A 5.389F	FIXED MOBILE MOBILE-SATELLITE (space-to-Earth) 5.351A 5.388 5.389A 5.389F	-IMT Terrestrial component -Mobile satellite applications	KWT 4	
2200-2290	SPACE OPERATION (space-to-Earth) (space to-space) EARTH EXPLORATION- SATELLITE (space-to Earth) (space-to-space) FIXED MOBILE 5.391 SPACE RESEARCH (space-to-Earth) (space-to-space) to-space) 5.392	SPACE OPERATION (space-to-Earth) (space to-space) EARTH EXPLORATION- SATELLITE (space-to Earth) (space-to-space) FIXED MOBILE 5.391 SPACE RESEARCH (space-to-Earth) (space-to-space) 5.392	-FIXED -Mobile satellite applications		
2290-2300	FIXED MOBILE except aeronautical mobile SPACE RESEARCH (deep space) (space-to-Earth)	FIXED MOBILE except aeronautical mobile SPACE RESEARCH (deep space) (space-to-Earth)	-Mobile applications		



2 300 - 2 655 MHz Allocation to services

Frequency	ITU Region 1 Allocation	Kuwait National Allocation	Major Utilization	Notes & Remarks
2300-2450	FIXED MOBILE 5.384A Amateur Radiolocation 5.150 5.282 5.395	FIXED MOBILE 5.384A Amateur Radiolocation 5.150 5.282 5.395	-IMT -ISM -SRD applications	KWT 4 KWT 11 KWT 10 -CITRA WIFI Regulation (issue 21/1/2018)
2450-2483.5	FIXED MOBILE Radiolocation 5.150	FIXED MOBILE Radiolocation 5.150	- Amateur applications -ISM -SRD applications	KWT 11 KWT 10 -CITRA WIFI Regulation (issue 21/1/2018)
2483.5-2500	FIXED MOBILE MOBILE-SATELLITE (space-to-Earth) 5.351A RADIODETERMINATION- SATELLITE (space-to-Earth) 5.398 Radiolocation 5.398A 5.150 5.399 5.401 5.402	FIXED MOBILE MOBILE-SATELLITE (space-to-Earth) 5.351A RADIODETERMINATION- SATELLITE (space-to-Earth) 5.398 Radiolocation 5.398A 5.150 5.399 5.401 5.402	-Fixed links - ISM -Mobile satellite applications	KWT 11 KWT 10
2500-2520	FIXED 5.410 MOBILE except aeronautical mobile 5.384A 5.412	FIXED 5.410 MOBILE except aeronautical mobile 5.384A 5.412	IMT	KWT 4
2520-2655	FIXED 5.410 MOBILE except aeronautical mobile 5.384A BROADCASTING-SATELLITE 5.413 5.416 5.339 5.412 5.418B 5.418C	FIXED 5.410 MOBILE except aeronautical mobile 5.384A BROADCASTING-SATELLITE 5.413 5.416 5.339 5.412 5.418B5.418C	IMT	KWT 4



2 655 - 3 100 MHz
Allocation to services

Frequency	ITU Region 1 Allocation	Kuwait National Allocation	Major Utilization	Notes & Remarks
2655-2670	FIXED 5.410 MOBILE except aeronautical mobile 5.384A BROADCASTING-SATELLITE 5.208B 5.413 5.416 Earth exploration-satellite (passive) Radio astronomy Space research (passive) 5.149 5.412	FIXED 5.410 MOBILE except aeronautical mobile 5.384A BROADCASTING-SATELLITE 5.208B 5.413 5.416 Earth exploration-satellite (passive) Radio astronomy Space research (passive) 5.149 5.412	IMT	KWT 4
2670-2690	FIXED 5.410 MOBILE except aeronautical mobile 5.384A Earth exploration-satellite (passive) Radio astronomy Space research (passive) 5.149 5.412	FIXED 5.410 MOBILE except aeronautical mobile 5.384A Earth exploration-satellite (passive) Radio astronomy Space research (passive) 5.149 5.412	IMT	KWT 4
2690-2700	EARTH EXPLORATION SATELLITE (passive) RADIO ASTRONOMY SPACE RESEARCH (passive) 5.340 5.422	FIXED MOBILE except aeronautical mobile 5.422 EARTH EXPLORATION SATELLITE (passive) RADIO ASTRONOMY SPACE RESEARCH (passive) 5.340	-Passive applications	KWT 8
2700-2900	AERONAUTICAL RADIONAVIGATION 5.337 Radiolocation 5.423 5.424	AERONAUTICAL RADIONAVIGATION 5.337 Radiolocation 5.423 5.424	Meteorological radars -Radar and Navigation systems	
2900-3100	RADIOLOCATION 5.424A RADIONAVIGATION 5.426 5.425 5.427	RADIOLOCATION 5.424A RADIONAVIGATION 5.426 5.425 5.427	-Radar and Navigation systems	



3 100 - 4 990 MHz Allocation to services

Frequency	ITU Region 1 Allocation	Kuwait National Allocation	Major Utilization	Notes & Remarks
3100-3300	RADIOLOCATION Earth exploration-satellite (active) Space research (active) 5.149 5.428	RADIOLOCATION Earth exploration-satellite (active) Space research (active) 5.149 5.428	-Radar systems	
3 300-3 400	RADIOLOCATION 5.149 5.429 5.429A 5.429B 5.430	RADIOLOCATION FIXED MOBILE 5.149 5.429 5.429A 5.429B 5.430	-Radar Systems -BWA	
3400-3600	FIXED FIXED-SATELLITE (space-to-Earth) MOBILE except aeronautical mobile 5.430A Radiolocation 5.431	FIXED FIXED-SATELLITE (space-to-Earth) MOBILE except aeronautical mobile 5.430A Radiolocation 5.431	-BWA -IMT	KWT 4
3600-4200	FIXED FIXED-SATELLITE (space-to-Earth) Mobile	FIXED FIXED-SATELLITE (space-to-Earth) Mobile	BWA	KWT 4 -CITRA VSAT Regulation (issue 21/1/2018)
4200-4400	AERONAUTICAL MOBILE (R) 5.436 AERONAUTICAL RADIONAVIGATION 5.438 5.437 5.439 5.440	AERONAUTICAL MOBILE (R) 5.436 AERONAUTICAL RADIONAVIGATION 5.438 5.437 5.439 5.440	AERONAUTICAL MOBILE (R) AERONAUTICAL RADIONAVIGAT- ION	
4400-4500	FIXED MOBILE 5.440A	FIXED MOBILE 5.440A	BWA	
4500-4800	FIXED FIXED-SATELLITE (space-to-Earth) 5.441 MOBILE 5.440A	FIXED FIXED-SATELLITE (space-to-Earth) 5.441 MOBILE 5.440A	FSS	
4800-4990	FIXED MOBILE 5.440A 5.441A 5.441B 5.442 Radio astronomy 5.149 5.339 5.443	FIXED MOBILE 5.440A 5.441A 5.441B 5.442 Radio astronomy 5.149 5.339 5.443	BWA	



4990 - 5 150 MHz				
		Allocation to services		
Frequency	ITU Region 1 Allocation	Kuwait National Allocation	Major Utilization	Notes & Remarks
4990-5000	FIXED MOBILE except aeronautical mobile RADIO ASTRONOMY Space research (passive) 5.149	FIXED MOBILE except aeronautical mobile RADIO ASTRONOMY Space research (passive) 5.149	BWA	
5000-5010	AERONAUTICAL MOBILE SATELLITE (R) 5.443AA AERONAUTICAL RADIONAVIGATION RADIONAVIGATION-SATELLITE (Earth-to-space)	AERONAUTICAL MOBILE SATELLITE (R) 5.443AA AERONAUTICAL RADIONAVIGATION RADIONAVIGATION-SATELLITE (Earth-to-space)	Satellite navigation systems	
5010-5030	AERONAUTICAL MOBILE- SATELLITE (R) 5.443AA AERONAUTICAL RADIONAVIGATION RADIONAVIGATION-SATELLITE (space-to-Earth) (space-to-space) 5.328B 5.443B	AERONAUTICAL MOBILE- SATELLITE (R) 5.443AA AERONAUTICAL RADIONAVIGATION RADIONAVIGATION-SATELLITE (space-to-Earth) (space-to-space) 5.328B 5.443B	Satellite navigation systems	
5030-5091	AERONAUTICAL MOBILE (R) 5.443C AERONAUTICAL MOBILE- SATELLITE (R) 5.443D AERONAUTICAL RADIONAVIGATION 5.444	AERONAUTICAL MOBILE (R) 5.443C AERONAUTICAL MOBILE- SATELLITE (R) 5.443D AERONAUTICAL RADIONAVIGATION 5.444	Aeronautical Radionavigation	
5091-5150	FIXED-SATELLITE (Earth-to-space) 5.444A AERONAUTICAL MOBILE 5.444B AERONAUTICAL MOBILE- SATELLITE (R) 5.443AA AERONAUTICAL RADIONAVIGATION 5.444	FIXED-SATELLITE (Earth-to-space) 5.444A AERONAUTICAL MOBILE 5.444B AERONAUTICAL MOBILE- SATELLITE (R) 5.443AA AERONAUTICAL RADIONAVIGATION 5.444	Aeronautical Radionavigation	



5 150 - 5 470 MHz Allocation to services

Frequency	ITU Region 1 Allocation	Kuwait National Allocation	Major Utilization	Notes & Remarks
5150-5250	FIXED-SATELLITE (Earth-to-space) 5.447A MOBILE except aeronautical mobile 5.446A 5.446B AERONAUTICAL RADIONAVIGATION 5.446 5.446C 5.447 5.447B 5.447C	FIXED-SATELLITE (Earth-to-space) 5.447A MOBILE except aeronautical mobile 5.446A 5.446B AERONAUTICAL RADIONAVIGATION 5.446 5.446C 5.447 5.447B 5.447C	WAS/RLAN -SRD applications	KWT 11 -CITRA WIFI Regulation (issue 21/1/2018)
5250-5255	EARTH EXPLORATION- SATELLITE (active) MOBILE except aeronautical mobile 5.446A 5.447F RADIOLOCATION SPACE RESEARCH 5.447D 5.447E 5.448 5.448A	EARTH EXPLORATION- SATELLITE (active) MOBILE except aeronautical mobile 5.446A 5.447F RADIOLOCATION SPACE RESEARCH 5.447D 5.447E 5.448 5.448A	- Wireless Access Systems -SRD applications	KWT 11 -CITRA WIFI Regulation (issue 21/1/2018)
5255-5350	EARTH EXPLORATION- SATELLITE (active) MOBILE except aeronautical mobile 5.446A 5.447F RADIOLOCATION SPACE RESEARCH (active) 5.447E 5.448 5.448A	EARTH EXPLORATION- SATELLITE (active) MOBILE except aeronautical mobile 5.446A 5.447F RADIOLOCATION SPACE RESEARCH (active) 5.447E 5.448 5.448A	- Wireless Access Systems -SRD applications	KWT 11 -CITRA WIFI Regulation (issue 21/1/2018)
5350-5460	EARTH EXPLORATION- SATELLITE (active) 5.448B RADIOLOCATION 5.448D AERONAUTICAL RADIONAVIGATION 5.449 SPACE RESEARCH (active) 5.448C	EARTH EXPLORATION- SATELLITE (active) 5.448B RADIOLOCATION 5.448D AERONAUTICAL RADIONAVIGATION 5.449 SPACE RESEARCH (active) 5.448C	Wireless Access SystemsSRD applications	
5460-5470	EARTH EXPLORATION- SATELLITE (active) RADIOLOCATION 5.448D RADIONAVIGATION 5.449 SPACE RESEARCH (active) 5.448B	EARTH EXPLORATION- SATELLITE (active) RADIOLOCATION 5.448D RADIONAVIGATION 5.449 SPACE RESEARCH (active) 5.448B	- Wireless Access Systems	



5 470 - 5 850 MHz Allocation to services

Frequency	ITU Region 1 Allocation	Kuwait National Allocation	Major Utilization	Notes & Remarks
5470-5570	EARTH EXPLORATION- SATELLITE (active) MOBILE except aeronautical mobile 5.446A 5.450A RADIOLOCATION 5.450B MARITIME RADIONAVIGATION SPACE RESEARCH (active) 5.448B 5.450 5.451	EARTH EXPLORATION- SATELLITE (active) MOBILE except aeronautical mobile 5.446A 5.450A RADIOLOCATION 5.450B MARITIME RADIONAVIGATION SPACE RESEARCH (active) 5.448B 5.450 5.451	- WAS/RLAN -SRD applications	KWT 11 -CITRA WIFI Regulation (issue 21/1/2018)
5570-5650	MOBILE except aeronautical mobile 5.446A 5.450A RADIOLOCATION 5.450B MARITIME RADIONAVIGATION 5.450 5.451 5.452	MOBILE except aeronautical mobile 5.446A 5.450A RADIOLOCATION 5.450B MARITIME RADIONAVIGATION 5.450 5.451 5.452	- WAS/RLAN -SRD applications	KWT 11 -CITRA WIFI Regulation (issue 21/1/2018)
5650-5725	MOBILE except aeronautical mobile 5.446A 5.450A RADIOLOCATION Amateur Space research (deep space) 5.282 5.451 5.453 5.454 5.455	FIXED MOBILE 5.446A 5.450A RADIOLOCATION Amateur Space research (deep space) 5.282 5.451 5.453 5.454 5.455	-Radars -WAS/RLAN -SRD applications	KWT 11 -CITRA WIFI Regulation (issue 21/1/2018)
5725-5830	FIXED-SATELLITE (Earth-to-space) RADIOLOCATION Amateur 5.150 5.451 5.453 5.455	FIXED-SATELLITE (Earth-to-space) RADIOLOCATION FIXED MOBILE Amateur 5.150 5.451 5.453 5.455	-ISM -SRD applications -WAS/RLAN	KWT 10 KWT 11 -CITRA WIFI Regulation (issue 21/1/2018)
5830-5850	FIXED-SATELLITE (Earth-to-space) RADIOLOCATION Amateur Amateur-satellite (space-to-Earth) 5.150 5.451 5.453 5.455	FIXED-SATELLITE (Earth-to-space) RADIOLOCATION FIXED MOBILE Amateur Amateur-satellite (space-to-Earth) 5.150 5.451 5.453 5.455	-Radars -ISM applications -SRD applications -FWA	KWT 10 KWT 11



5 850 - 7 235 MHz Allocation to services

Frequency	ITU Region 1 Allocation	Kuwait National Allocation	Major Utilization	Notes & Remarks
5850-5925	FIXED FIXED-SATELLITE (Earth-to-space) MOBILE 5.150	FIXED FIXED-SATELLITE (Earth-to-space) MOBILE 5.150	-ISM applications -FSS -Fixed links	KWT 10 KWT 11
5925-6700	FIXED 5.457 FIXED-SATELLITE (Earth-to-space) 5.457A 5.457B MOBILE 5.457C 5.149 5.440 5.458	FIXED 5.457 FIXED-SATELLITE (Earth-to-space)5.457A 5.457B MOBILE 5.457C Maritime mobile-satellite 5.149 5.440 5.458	-FSS -Fixed links -ESV	KWT5 -CITRA VSAT Regulation (issue 21/1/2018)
6700-7075	FIXED FIXED-SATELLITE (Earth-to-space) (space- to-Earth) 5.441 MOBILE 5.458 5.458A 5.458B	FIXED FIXED-SATELLITE (Earth-to-space) (space- to-Earth) 5.441 MOBILE 5.458 5.458A 5.458B	-FSS	
7075-7145	FIXED MOBILE 5.458 5.459	FIXED MOBILE 5.458 5.459	Fixed Links	KWT 3
7145-7190	FIXED MOBILE SPACE RESEARCH (deep space) (Earth-to- space) 5.458 5.459	FIXED MOBILE SPACE RESEARCH (deep space) (Earth-to- space) 5.458 5.459	Fixed Links	KWT 3
7190-7235	EARTH EXPLORATION- SATELLITE (Earth-to-space) 5.460A 5.460B FIXED MOBILE SPACE RESEARCH (Earth-to-space) 5.460 5.458 5.459	EARTH EXPLORATION- SATELLITE (Earth-to-space) 5.460A 5.460B FIXED MOBILE SPACE RESEARCH (Earth-to-space) 5.460 5.458 5.459	Fixed Links	KWT 3



7 235 - 7 750 MHz Allocation to services				
Frequency	ITU Region 1 Allocation	Kuwait National Allocation	Major Utilization	Notes & Remarks
7235-7250	EARTH EXPLORATION- SATELLITE (Earth-to-space) 5.460A FIXED MOBILE 5.458	EARTH EXPLORATION- SATELLITE (Earth-to-space) 5.460A FIXED MOBILE 5.458	Fixed Links	KWT 3
7250-7300	FIXED FIXED-SATELLITE (space-to-Earth) MOBILE 5.461	FIXED FIXED-SATELLITE (space-to-Earth) MOBILE 5.461	-Fixed Links -Mobile Satellite applications	KWT 3
7300-7375	FIXED FIXED-SATELLITE (space-to-Earth) MOBILE except aeronautical mobile 5.461	FIXED FIXED-SATELLITE (space-to-Earth) MOBILE except aeronautical mobile 5.461	-Fixed Links	KWT 3
7375-7450	FIXED FIXED-SATELLITE (space-to-Earth) MOBILE except aeronautical mobile MARITIME MOBILE-SATELLITE (space- to-Earth) 5.461AA 5.461AB	FIXED FIXED-SATELLITE (space-to-Earth) MOBILE except aeronautical mobile MARITIME MOBILE-SATELLITE (space- to-Earth) 5.461AA 5.461AB	Fixed Links	KWT 3
7450-7550	FIXED FIXED-SATELLITE (space-to-Earth) METEOROLOGICAL SATELLITE (space- to-Earth) MOBILE except aeronautical mobile MARITIME MOBILE-SATELLITE (space- to-Earth) 5.461AA 5.461AB 5.461A	FIXED FIXED-SATELLITE (space-to-Earth) METEOROLOGICAL- SATELLITE (space- to-Earth) MOBILE except aeronautical mobile MARITIME MOBILE-SATELLITE (space- to-Earth) 5.461AA 5.461AB 5.461A	-Fixed Links	KWT 3
7550-7750	FIXED FIXED-SATELLITE (space-to-Earth) MOBILE except aeronautical mobile MARITIME MOBILE-SATELLITE (space- to-Earth) 5.461AA 5.461AB	FIXED FIXED-SATELLITE (space-to-Earth) MOBILE except aeronautical mobile MARITIME MOBILE-SATELLITE (space- to-Earth) 5.461AA 5.461AB	Fixed Links	KWT 3



7 750 - 8 500 MHZ Allocation to services

	Allocati	on to services		
Frequency	ITU Region 1 Allocation	Kuwait National Allocation	Major Utilization	Notes & Remarks
7750-7900	FIXED METEOROLOGICAL-SATELLITE (space- to-Earth) 5.461B MOBILE except aeronautical mobile	FIXED METEOROLOGICAL-SATELLITE (space- to-Earth) 5.461B MOBILE except aeronautical mobile	Fixed Links	KWT 3
7900-8025	FIXED FIXED-SATELLITE (Earth-to-space) MOBILE 5.461	FIXED FIXED-SATELLITE (Earth-to-space) MOBILE 5.461	Fixed Links	KWT 3
8025-8175	EARTH EXPLORATION- SATELLITE (space-to-Earth) FIXED FIXED-SATELLITE (Earth-to-space) MOBILE 5.463 5.462A	EARTH EXPLORATION- SATELLITE (space-to-Earth) FIXED FIXED-SATELLITE (Earth-to-space) MOBILE 5.463 5.462A	Fixed Links	KWT 3 KWT 8
8175-8215	EARTH EXPLORATION- SATELLITE (space-to-Earth) FIXED FIXED-SATELLITE (Earth-to-space) METEOROLOGICAL-SATELLITE (Earth- to-space) MOBILE 5.463 5.462A	EARTH EXPLORATION- SATELLITE (space-to-Earth) FIXED FIXED-SATELLITE (Earth-to-space) METEOROLOGICAL-SATELLITE (Earth- to-space) MOBILE 5.463 5.462A	Fixed Links	KWT 3 KWT 8
8215-8400	EARTH EXPLORATION- SATELLITE (space-to-Earth) FIXED FIXED-SATELLITE (Earth-to-space) MOBILE 5.463 5.462A	EARTH EXPLORATION- SATELLITE (space-to-Earth) FIXED FIXED-SATELLITE (Earth-to-space) MOBILE 5.463 5.462A	Fixed Links	KWT 3 KWT 8
8400-8500	FIXED MOBILE except aeronautical mobile SPACE RESEARCH (space-to-Earth) 5.465 5.466	FIXED MOBILE except aeronautical mobile SPACE RESEARCH (space-to-Earth) 5.465 5.466	Fixed Links	KWT 3



8 500 - 9 200 MHz Allocation to services

	7 mocati	on to services		
Frequency	ITU Region 1 Allocation	Kuwait National Allocation	Major Utilization	Notes & Remarks
8500-8550	RADIOLOCATION 5.468 5.469	RADIOLOCATION FIXED MOBILE 5.468 5.469	-Radars applications -SRD applications	KWT 11
8550-8650	EARTH EXPLORATION- SATELLITE (active) RADIOLOCATION SPACE RESEARCH (active) 5.468 5.469 5.469A	EARTH EXPLORATION- SATELLITE (active) RADIOLOCATION SPACE RESEARCH (active) FIXED MOBILE 5.468 5.469 5.469A	-Radars applications -SRD applications	KWT 11
8650-8750	RADIOLOCATION 5.468 5.469	RADIOLOCATION FIXED MOBILE 5.468 5.469	-Radars applications -SRD applications	KWT 11
8750-8850	RADIOLOCATION AERONAUTICAL RADIONAVIGATION 5.470 5.471	RADIOLOCATION AERONAUTICAL RADIONAVIGATION 5.470 5.471	AeronauticalRadionavigationRadarsapplications-SRDapplications	KWT 11
8850-9000	RADIOLOCATION MARITIME RADIONAVIGATION 5.472 5.473	RADIOLOCATION MARITIME RADIONAVIGATION 5.472 5.473	- Aeronautical Radionavigation - Radars applications -SRD applications	KWT 11
9000-9200	RADIOLOCATION AERONAUTICAL RADIONAVIGATION 5.337 5.471 5.473A	RADIOLOCATION AERONAUTICAL RADIONAVIGATION 5.337 5.471 5.473A	- Aeronautical Radionavigation - Radars applications -SRD applications	KWT 11



9 200 - 10 000 MHz Allocation to services				
Frequency	ITU Region 1 Allocation	Kuwait National Allocation	Major Utilization	Notes & Remarks
9200-9300	EARTH EXPLORATION- SATELLITE (active) 5.474A 5.474B 5.474C RADIOLOCATION MARITIME RADIONAVIGATION 5.472 5.473 5.474 5.474D	EARTH EXPLORATION- SATELLITE (active) 5.474A 5.474B 5.474C RADIOLOCATION MARITIME RADIONAVIGATION 5.472 5.473 5.474 5.474D	Radars applications -SRD applications	KWT 11
9300-9500	EARTH EXPLORATION- SATELLITE (active) RADIOLOCATION RADIONAVIGATION SPACE RESEARCH (active) 5.427 5.474 5.475 5.475A 5.475B 5.476A	EARTH EXPLORATION- SATELLITE (active) RADIOLOCATION RADIONAVIGATION SPACE RESEARCH (active) 5.427 5.474 5.475 5.475A 5.475B 5.476A	- Aeronautical Radionavigation - Radars applications -SRD applications	KWT 11
9500-9800	EARTH EXPLORATION- SATELLITE (active) RADIOLOCATION RADIONAVIGATION SPACE RESEARCH (active) 5.476A	EARTH EXPLORATION- SATELLITE (active) RADIOLOCATION RADIONAVIGATION SPACE RESEARCH (active) 5.476A	- Aeronautical Radionavigation - Radars applications -SRD applications	KWT 11
9800-9900	RADIOLOCATION Earth exploration-satellite (active) Fixed Space research (active) 5.477 5.478 5.478A 5.478B	RADIOLOCATION Earth exploration-satellite (active) FIXED Space research (active) 5.477 5.478 5.478A 5.478B	- Aeronautical Radionavigation - Radars applications -SRD applications	KWT 11
9900-10000	EARTH EXPLORATION- SATELLITE (active) 5.474A 5.474B 5.474C RADIOLOCATION Fixed 5.474D 5.477 5.478 5.479	EARTH EXPLORATION- SATELLITE (active) 5.474A 5.474B 5.474C RADIOLOCATION FIXED 5.474D 5.477 5.478 5.479	- Aeronautical Radionavigation - Radars applications -SRD applications	KWT 11



10.55-10.6

10.6-10.68

	F	10 - 10.68 GHz Allocation to services		
Frequency	ITU Region 1 Allocation	Kuwait National Allocation	Major Utilization	Notes & Remarks
10-10.4	EARTH EXPLORATION- SATELLITE (active) 5.474A 5.474B 5.474C FIXED MOBILE RADIOLOCATION Amateur 5.474D 5.479	EARTH EXPLORATION- SATELLITE (active) 5.474A 5.474B 5.474C FIXED MOBILE RADIOLOCATION Amateur 5.474D 5.479	-FWA -Fixed links Amateur -SRD applications	KWT 11
10.4-10.45	FIXED MOBILE RADIOLOCATION Amateur	FIXED MOBILE RADIOLOCATION Amateur	-Fixed links -SRD applications	KWT 11
10.45-10.5	RADIOLOCATION Amateur Amateur-satellite 5.481	RADIOLOCATION Amateur Amateur-satellite 5.481	-Radars -SRD applications	KWT 11
10.5-10.55	FIXED MOBILE Radiolocation	FIXED MOBILE Radiolocation	-FWA -Fixed links -SRD applications	KWT 11

FIXED

Radiolocation

SATELLITE

(passive)

FIXED

RADIO ASTRONOMY

Radiolocation

5.149 **5.482** 5.482A



10.68 - 11.7 GHz Allocation to services						
Frequency	ITU Region 1 Allocation	Kuwait National Allocation	Major Utilization	Notes & Remarks		
10.68-10.7	EARTH EXPLORATION- SATELLITE (passive) RADIO ASTRONOMY SPACE RESEARCH (passive) 5.340 5.483	EARTH EXPLORATION- SATELLITE (passive) RADIO ASTRONOMY SPACE RESEARCH (passive) FIXED MOBILE except aeronautical mobile 5.340 5.483	Passive band	KWT 8		
10.7-10.95	FIXED FIXED-SATELLITE (space-to-Earth) 5.441 (Earth-to-space) 5.484 MOBILE except aeronautical mobile	FIXED FIXED-SATELLITE (space-to-Earth) 5.441 (Earth-to-space) 5.484 MOBILE except aeronautical mobile	-Fixed links -CITRA VSAT Regulation	KWT3		
10.95-11.2	FIXED FIXED-SATELLITE (space-to-Earth) 5.484A 5.484B (Earth-to-space) 5.484 MOBILE except aeronautical mobile	FIXED FIXED-SATELLITE (space-to-Earth) 5.484A 5.484B (Earth-to-space) 5.484 MOBILE except aeronautical mobile	-Fixed links -CITRA VSAT Regulation	KWT3		
11.2-11.45	FIXED FIXED-SATELLITE (space-to-Earth) 5.441 (Earth-to-space) 5.484 MOBILE except aeronautical mobile	FIXED FIXED-SATELLITE (space-to-Earth) 5.441 (Earth-to-space) 5.484 MOBILE except aeronautical mobile	-Fixed links -CITRA VSAT Regulation	KWT3		
11.45-11.7	FIXED FIXED-SATELLITE (space-to-Earth) 5.484A 5.484B (Earth-to-space) 5.484 MOBILE except aeronautical mobile	FIXED FIXED-SATELLITE (space-to-Earth) 5.484A 5.484B (Earth-to-space) 5.484 MOBILE except aeronautical mobile	-Fixed links -CITRA VSAT Regulation	KWT3		



11.7 - 13.4 GHz						
Allocation to services Major Notes &						
Frequency	ITU Region 1 Allocation	Kuwait National Allocation	Major Utilization	Notes & Remarks		
11.7-12.5	FIXED MOBILE except aeronautical mobile BROADCASTING BROADCASTING-SATELLITE 5.492 5.487 5.487A	FIXED MOBILE except aeronautical mobile BROADCASTING BROADCASTING-SATELLITE 5.492 5.487 5.487A	BROADCASTING- SATELLITE			
12.5-12.75	FIXED-SATELLITE (space-to-Earth) 5.484A 5.484B (Earth-to-space) 5.494 5.495 5.496	FIXED-SATELLITE (space-to-Earth) 5.484A 5.484B (Earth-to-space) FIXED MOBILE except aeronautical mobile 5.494 5.495 5.496	FSS			
12.75-13.25	FIXED FIXED-SATELLITE (Earth-to-space) 5.441 MOBILE Space research (deep space) (space-to-Earth)	FIXED FIXED-SATELLITE (Earth-to-space) 5.441 MOBILE Space research (deep space) (space-to-Earth)	-Fixed links	KWT3		
13.25-13.4	EARTH EXPLORATION- SATELLITE (active) AERONAUTICAL RADIONAVIGATION 5.497 SPACE RESEARCH (active) 5.498A 5.499	EARTH EXPLORATION- SATELLITE (active) AERONAUTICAL RADIONAVIGATION 5.497 SPACE RESEARCH (active) 5.498A 5.499	-Radars			



13.4 - 14 GHz Allocation to services				
Frequency	ITU Region 1 Allocation	Kuwait National Allocation	Major Utilization	Notes & Remarks
13.4-13.65	EARTH EXPLORATION- SATELLITE (active) FIXED-SATELLITE (space-to-Earth) 5.499A 5.499B RADIOLOCATION SPACE RESEARCH 5.499C 5.499D Standard frequency and time signal- satellite (Earth-to-space) 5.499 5.499E 5.500 5.501 5.501B	EARTH EXPLORATION- SATELLITE (active) FIXED-SATELLITE (space-to-Earth) 5.499A 5.499B RADIOLOCATION SPACE RESEARCH 5.499C 5.499D FIXED MOBILE Standard frequency and time signal- satellite (Earth-to-space) 5.499 5.499E 5.500 5.501 5.501B	-SRD applications	KWT 11
13.65-13.75	EARTH EXPLORATION- SATELLITE (active) RADIOLOCATION SPACE RESEARCH 5.501A Standard frequency and time signal- satellite (Earth-to-space) 5.499 5.500 5.501 5.501B	EARTH EXPLORATION- SATELLITE (active) RADIOLOCATION SPACE RESEARCH 5.501A FIXED MOBILE Standard frequency and time signal- satellite (Earth-to-space) 5.499 5.500 5.501 5.501B	-Radars -SRD applications	KWT 11
13.75-14	FIXED-SATELLITE (Earth-to-space) 5.484A RADIOLOCATION Earth exploration-satellite Standard frequency and time signal-satellite (Earth-to-space) Space research 5.499 5.500 5.501 5.502 5.503	FIXED-SATELLITE (Earth-to-space) 5.484A RADIOLOCATION FIXED MOBILE Earth exploration-satellite Standard frequency and time signal-satellite (Earth-to-space) Space research 5.499 5.500 5.501 5.502 5.503	-Doppler Navigation aids -Radars -SRD applications	KWT 11



14 - 14.4 GHz						
Allocation to services						
Frequency	ITU Region 1 Allocation	Kuwait National Allocation	Major Utilization	Notes & Remarks		
14-14.25	FIXED-SATELLITE (Earth-to-space) 5.457A 5.457B 5.484A 5.484B 5.506 5.506B RADIONAVIGATION 5.504 Mobile-satellite (Earth-to-space) 5.504B 5.504C 5.506A Space research 5.504A 5.505	FIXED-SATELLITE (Earth-to-space) 5.457A 5.457B 5.484A 5.484B 5.506 5.506B RADIONAVIGATION 5.504 FIXED Mobile-satellite (Earth-to-space) 5.504B 5.504C 5.506A Space research Maritime mobile-satellite 5.504A 5.505	-VSAT	KWT 5 -CITRA VSAT Regulation (issue 21/1/2018)		
14.25-14.3	FIXED-SATELLITE (Earth-to-space) 5.457A 5.457B 5.484A 5.484B 5.506 5.506B RADIONAVIGATION 5.504 Mobile-satellite (Earth-to-space) 5.504B 5.506A 5.508A Space research 5.504A 5.505 5.508	FIXED-SATELLITE (Earth-to-space) 5.457A 5.457B 5.484A 5.484B 5.506 5.506B RADIONAVIGATION 5.504 FIXED Mobile-satellite (Earth-to-space) 5.504B 5.506A 5.508A Space research Maritime mobile-satellite 5.504A 5.505 5.508	-FSS - RADIONAVI- GATION - Mobile satellite (Earth to space) Space research	-CITRA VSAT Regulation (issue 21/1/2018)		
14.3-14.4	FIXED FIXED-SATELLITE (Earth-to-space) 5.457A 5.457B 5.484A 5.484B 5.506 5.506B MOBILE except aeronautical mobile Mobile-satellite (Earth-to-space) 5.504B 5.506A 5.509A Radionavigation-satellite 5.504A	FIXED FIXED-SATELLITE (Earth-to-space) 5.457A 5.457B 5.484A 5.484B 5.506 5.506B MOBILE except aeronautical mobile Mobile-satellite (Earth-to-space) 5.504B 5.506A 5.509A Radionavigation-satellite Maritime mobile-satellite 5.504A	- FSS - ESV -AES -VSAT	KWT 5 -CITRA VSAT Regulation (issue 21/1/2018)		



14.4 - 15.35 GHz Allocation to services

Frequency	ITU Region 1 Allocation	Kuwait National Allocation	Major	Notes &
14.4-14.47	FIXED FIXED-SATELLITE (Earth-to-space) 5.457A 5.457B 5.484A 5.484B 5.506 5.506B MOBILE except aeronautical mobile Mobile-satellite (Earth-to-space) 5.504B 5.506A 5.509A Space research (space-to-Earth) 5.504A	FIXED FIXED-SATELLITE (Earth-to-space) 5.457A 5.457B 5.484A 5.484B 5.506 5.506B MOBILE except aeronautical mobile Mobile-satellite (Earth-to-space) 5.504B 5.506A 5.509A Space research (space-to-Earth) Maritime mobile-satellite 5.504A	-FSS - ESV -AES	KWT 5 -CITRA VSAT Regulation (issue 21/1/2018)
14.47-14.5	FIXED FIXED-SATELLITE (Earth-to-space) 5.457A 5.457B 5.484A 5.506 5.506B MOBILE except aeronautical mobile Mobile-satellite (Earth-to-space) 5.504B 5.506A 5.509A Radio astronomy 5.149 5.504A	FIXED FIXED-SATELLITE (Earth-to-space) 5.457A 5.457B 5.484A 5.506 5.506B MOBILE except aeronautical mobile Maritime mobile-satellite Mobile-satellite (Earth-to-space) 5.504B 5.506A 5.509A Radio astronomy 5.149 5.504A	-FSS - ESV -AES -VSAT	KWT 5 -CITRA VSAT Regulation (issue 21/1/2018)
14.5-14.75	FIXED FIXED-SATELLITE (Earth-to-space) 5.509B 5.509C 5.509D 5.509E 5.509F 5.510 MOBILE Space research 5.509G	FIXED FIXED-SATELLITE (Earth-to-space) 5.509B 5.509C 5.509D 5.509E 5.509F 5.510 MOBILE Space research 5.509G	Fixed links	KWT 3
14.75-14.8	FIXED FIXED-SATELLITE (Earth-to-space) 5.510 MOBILE Space research 5.509G	FIXED FIXED-SATELLITE (Earth-to-space) 5.510 MOBILE Space research 5.509G	Fixed links	KWT 3
14.8-15.35	FIXED MOBILE Space research 5.339	FIXED MOBILE Space research 5.339	Fixed links	KWT 3



15.35 - 17.2 GHz Allocation to services

Main Natas 9				
Frequency	ITU Region 1 Allocation	Kuwait National Allocation	Major Utilization	Notes & Remarks
15.35-15.4	EARTH EXPLORATION- SATELLITE (passive) RADIO ASTRONOMY SPACE RESEARCH (passive) 5.340 5.511	EARTH EXPLORATION- SATELLITE (passive) RADIO ASTRONOMY SPACE RESEARCH (passive) Fixed mobile 5.340 5.511	Passive band	KWT 8
15.4-15.43	RADIOLOCATION 5.511E 5.511F AERONAUTICAL RADIONAVIGATION	RADIOLOCATION 5.511E 5.511F AERONAUTICAL RADIONAVIGATION	-Ground movement radar	
15.43-15.63	FIXED-SATELLITE (Earth-to-space) 5.511A RADIOLOCATION 5.511E 5.511F AERONAUTICAL RADIONAVIGATION 5.511C	FIXED-SATELLITE (Earth-to-space) 5.511A RADIOLOCATION 5.511E 5.511F AERONAUTICAL RADIONAVIGATION 5.511C	-Ground movement radar	
15.63-15.7	RADIOLOCATION 5.511E 5.511F AERONAUTICAL RADIONAVIGATION	RADIOLOCATION 5.511E 5.511F AERONAUTICAL RADIONAVIGATION	-Ground movement radar	
15.7-16.6	RADIOLOCATION 5.512 5.513	RADIOLOCATION FIXED MOBILE 5.512 5.513	-Radars applications	
16.6-17.1	RADIOLOCATION Space research (deep space) (Earth-to-space) 5.512 5.513	RADIOLOCATION FIXED MOBILE Space research (deep space) (Earth-to-space) 5.512 5.513	-Radars applications	
17.1-17.2	RADIOLOCATION 5.512 5.513	RADIOLOCATION FIXED MOBILE 5.512 5.513	-Radars applications -SRD applications	KWT 11



17.2 - 18.6 GHz Allocation to services					
Frequency	ITU Region 1 Allocation	Kuwait National Allocation	Major Utilization	Notes & Remarks	
17.2-17.3	EARTH EXPLORATION- SATELLITE (active) RADIOLOCATION SPACE RESEARCH (active) 5.512 5.513 5.513A	EARTH EXPLORATION- SATELLITE (active) RADIOLOCATION SPACE RESEARCH (active) FIXED MOBILE 5.512 5.513 5.513A	-Radars -SRD applications	KWT 11	
17.3-17.7	FIXED-SATELLITE (Earth-to-space) 5.516 (space-to-Earth) 5.516A 5.516B Radiolocation 5.514	FIXED-SATELLITE (Earth-to-space) 5.516 (space-to-Earth) 5.516A 5.516B Radiolocation Mobile Fixed 5.514	Feeder link plan (Earth - to - space)		
17.7-18.1	FIXED FIXED-SATELLITE (space-to-Earth) 5.484A (Earth-to-space) 5.516 MOBILE	FIXED FIXED-SATELLITE (space-to-Earth) 5.484A (Earth-to-space) 5.516 MOBILE	-Fixed links -Feeder link plan (Earth - to - space)	KWT 3	
18.1-18.4	FIXED FIXED-SATELLITE (space-to-Earth) 5.484A 5.516B (Earth-to-space) 5.520 MOBILE 5.519 5.521	FIXED FIXED-SATELLITE (space-to-Earth) 5.484A 5.516B MOBILE 5.519 5.521	-Fixed links	KWT 3	
18.4-18.6	FIXED FIXED-SATELLITE (space-to-Earth) 5.484A 5.516B MOBILE	FIXED FIXED-SATELLITE (space-to-Earth) 5.484A 5.516B MOBILE	-Fixed links	KWT 3	



18.6 - 20.2 GHz
Allocation to services

Frequency	ITU Region 1 Allocation	Kuwait National Allocation	Major Utilization	Notes & Remarks
18.6-18.8	EARTH EXPLORATION- SATELLITE (passive) FIXED FIXED-SATELLITE (space-to-Earth) 5.522B MOBILE except aeronautical mobile Space research (passive) 5.522A 5.522C	EARTH EXPLORATION- SATELLITE (passive) FIXED FIXED-SATELLITE (space-to-Earth) 5.522B MOBILE except aeronautical mobile Space research (passive) 5.522A 5.522C	-Fixed links	KWT 3
18.8-19.3	FIXED FIXED-SATELLITE (space-to-Earth) 5.516B 5.523A MOBILE	FIXED FIXED-SATELLITE (space-to-Earth) 5.516B 5.523A MOBILE	-Fixed links	KWT 3
19.3-19.7	FIXED FIXED-SATELLITE (space-to-Earth) (Earth-to-space) 5.523B 5.523C 5.523D 5.523E MOBILE	FIXED FIXED-SATELLITE (space-to-Earth) (Earth-to-space) 5.523B 5.523C 5.523D 5.523E MOBILE	-Fixed links	KWT 3
19.7-20.1	FIXED-SATELLITE (space-to-Earth) 5.484A 5.484B 5.516B 5.527A Mobile-satellite (space-to-Earth) 5.524	FIXED-SATELLITE (space-to-Earth) 5.484A 5.484B 5.516B 5.527A FIXED MOBILE MOBILE MOBILE-SATELLITE (space-to-Earth) 5.524	-FSS -MSS	-CITRA VSAT Regulation (issue 21/1/2018)
20.1-20.2	FIXED-SATELLITE (space-to-Earth) 5.484A 5.484B 5.516B 5.527A MOBILE-SATELLITE (space-to-Earth) 5.524 5.525 5.526 5.527 5.528	FIXED-SATELLITE (space-to-Earth) 5.484A 5.484B 5.516B 5.527A MOBILE-SATELLITE (space-to-Earth) FIXED MOBILE 5.524 5.525 5.526 5.527 5.528	-FSS -MSS	-CITRA VSAT Regulation (issue 21/1/2018)



20.2 - 23.15 GHz Allocation to services

	Allocation to services			
Frequency	ITU Region 1 Allocation	Kuwait National Allocation	Major Utilization	Notes & Remarks
20.2-21.2	FIXED-SATELLITE (space-to-Earth) MOBILE-SATELLITE (space-to-Earth) Standard frequency and time signal-satellite (space-to-Earth) 5.524	FIXED-SATELLITE (space-to-Earth) MOBILE-SATELLITE (space-to-Earth) FIXED MOBILE Standard frequency and time signal-satellite (space-to-Earth) 5.524	-FSS -MSS	
21.2-21.4	EARTH EXPLORATION- SATELLITE (passive) FIXED MOBILE SPACE RESEARCH (passive)	EARTH EXPLORATION- SATELLITE (passive) FIXED MOBILE SPACE RESEARCH (passive)	-Fixed links	KWT 3
21.4-22	FIXED MOBILE BROADCASTING-SATELLITE 5.208B 5.530A 5.530B 5.530D	FIXED MOBILE BROADCASTING-SATELLITE 5.208B 5.530A 5.530B 5.530D	-Fixed links	KWT 3
22-22.21	FIXED MOBILE except aeronautical mobile 5.149	FIXED MOBILE except aeronautical mobile 5.149	-Fixed links	KWT 3
22.21-22.5	EARTH EXPLORATION- SATELLITE (passive) FIXED MOBILE except aeronautical mobile RADIO ASTRONOMY SPACE RESEARCH (passive) 5.149 5.532	EARTH EXPLORATION- SATELLITE (passive) FIXED MOBILE except aeronautical mobile RADIO ASTRONOMY SPACE RESEARCH (passive) 5.149 5.532	-Fixed links	KWT 3
22.5-22.55	FIXED MOBILE	FIXED MOBILE	-Fixed links	KWT 3
22.55-23.15	FIXED INTER-SATELLITE 5.338A MOBILE SPACE RESEARCH (Earth-to-space) 5.532A 5.149	FIXED INTER-SATELLITE 5.338A MOBILE SPACE RESEARCH (Earth-to-space) 5.532A 5.149	-Fixed links	KWT 3



23.15 - 25.5 GHz Allocation to services

Amocation to set vices				
Frequency	ITU Region 1 Allocation	Kuwait National Allocation	Major Utilization	Notes & Remarks
23.15-23.55	FIXED INTER-SATELLITE 5.338A MOBILE	FIXED INTER-SATELLITE 5.338A MOBILE	-Fixed links	KWT 3
23.55-23.6	FIXED MOBILE	FIXED MOBILE	-Fixed links	KWT 3
23.6-24	EARTH EXPLORATION- SATELLITE (passive) RADIO ASTRONOMY SPACE RESEARCH (passive) 5.340	EARTH EXPLORATION- SATELLITE (passive) RADIO ASTRONOMY SPACE RESEARCH (passive) 5.340	Passive band	KWT 8
24-24.05	AMATEUR AMATEUR-SATELLITE 5.150	AMATEUR AMATEUR-SATELLITE 5.150	AMATEUR - SRD applications	KWT 6 KWT 11
24.05-24.25	RADIOLOCATION Amateur Earth exploration-satellite (active) 5.150	RADIOLOCATION Amateur Earth exploration-satellite (active) 5.150	- ISM - SRD applications - Automotive SRR	KWT10 KWT 11
24.25-24.45	FIXED	FIXED	-Fixed links -SRD applications	KWT3 KWT 11
24.45-24.65	FIXED INTER-SATELLITE	FIXED INTER-SATELLITE	-Fixed links -SRD applications	KWT3 KWT 11
24.65-24.75	FIXED FIXED-SATELLITE (Earth-to-space) 5.532B INTER-SATELLITE	FIXED FIXED-SATELLITE (Earth-to-space) 5.532B INTER-SATELLITE	-Fixed links -SRD applications	KWT3 KWT 11
24.75-25.25	FIXED FIXED-SATELLITE (Earth-to-space) 5.532B	FIXED FIXED-SATELLITE (Earth-to-space) 5.532B	-Fixed links -SRD applications	KWT3 KWT 11
25.25-25.5	FIXED INTER-SATELLITE 5.536 MOBILE Standard frequency and time signal- satellite (Earth-to-space)	FIXED INTER-SATELLITE 5.536 MOBILE Standard frequency and time signal-satellite (Earth-to-space)	-Fixed links -SRD applications	KWT3 KWT 11



25.5 - 29.5 GHz Allocation to services

Anocation to services				
Frequency	ITU Region 1 Allocation	Kuwait National Allocation	Major Utilization	Notes & Remarks
25.5-27	EARTH EXPLORATION- SATELLITE (space-to Earth) 5.536B FIXED INTER-SATELLITE 5.536 MOBILE SPACE RESEARCH (space-to-Earth) 5.536C Standard frequency and time signal-satellite (Earth-to-space) 5.536A	FIXED INTER-SATELLITE 5.536 MOBILE Earth Exploration-Satellite (space-to Earth) 5.536B Space Research (space-to-Earth) 5.536C Standard frequency and time signal-satellite (Earth-to-space) 5.536A	-Fixed links -SRD applications	KWT 3 KWT 11
27-27.5	FIXED INTER-SATELLITE 5.536 MOBILE	FIXED INTER-SATELLITE 5.536 MOBILE	-FIXED -INTER- SATELLITE MOBILE	
27.5-28.5	FIXED 5.537A FIXED-SATELLITE (Earth-to-space) 5.484A 5.516B 5.539 MOBILE 5.538 5.540	FIXED 5.537A FIXED-SATELLITE (Earth-to-space) 5.484A 5.516B 5.539 MOBILE 5.538 5.540	-Fixed links -FWA	KWT 3
28.5-29.1	FIXED FIXED-SATELLITE (Earth-to-space) 5.484A 5.516B 5.523A 5.539 MOBILE Earth exploration-satellite (Earth-to-space) 5.541 5.540	FIXED FIXED-SATELLITE (Earth-to-space) 5.484A 5.516B 5.523A 5.539 MOBILE Earth exploration-satellite (Earth-to-space) 5.541 5.540	-Fixed links -FWA	KWT 3
29.1-29.5	FIXED FIXED-SATELLITE (Earth-to-space) 5.516B 5.523C 5.523E 5.535A 5.539 5.541A MOBILE Earth exploration-satellite (Earth-to-space) 5.541 5.540	FIXED FIXED-SATELLITE (Earth-to-space) 5.516B 5.523C 5.523E 5.535A 5.539 5.541A MOBILE Earth exploration-satellite (Earth-to-space) 5.541 5.540	-Fixed links -FWA	KWT 3



29.5 - 31.3 GHz Allocation to services					
Frequency	ITU Region 1 Allocation	Kuwait National Allocation	Major Utilization	Notes & Remarks	
29.5-29.9	FIXED-SATELLITE (Earth-to-space) 5.484A 5.484B 5.516B 5.527A 5.539 Earth exploration-satellite (Earth-to-space) 5.541 Mobile-satellite (Earth-to-space) 5.540 5.542	FIXED-SATELLITE (Earth-to-space) 5.484A 5.484B 5.516B 5.527A 5.539 Earth exploration-satellite (Earth-to-space) 5.541 Mobile-satellite (Earth-to-space) Fixed Mobile 5.540 5.542	-FSS -MSS	-CITRA VSAT Regulation (issue 21/1/2018)	
29.9-30	FIXED-SATELLITE (Earth-to-space) 5.484A 5.484B 5.516B 5.527A 5.539 MOBILE-SATELLITE (Earth-to-space) Earth exploration-satellite (Earth-to-space) 5.541 5.543 5.525 5.526 5.527 5.538 5.540 5.542	FIXED-SATELLITE (Earth-to-space) 5.484A 5.484B 5.516B 5.527A 5.539 MOBILE-SATELLITE (Earth-to-space) Earth exploration-satellite (Earth-to-space) Fixed Mobile 5.541 5.543 5.525 5.526 5.527 5.538 5.540 5.542	-FSS -MSS	-CITRA VSAT Regulation (issue 21/1/2018)	
30-31	FIXED-SATELLITE (Earth-to-space) 5.338A MOBILE-SATELLITE (Earth-to-space) Standard frequency and time signal-satellite (space-to-Earth) 5.542	FIXED-SATELLITE (Earth-to-space) 5.338A MOBILE-SATELLITE (Earth-to-space) Standard frequency and time signal-satellite (space-to-Earth) Fixed mobile 5.542	-FSS -MSS		
31-31.3	FIXED 5.338A 5.543A MOBILE Standard frequency and time signal- satellite (space-to-Earth) Space research 5.544 5.545 5.149	FIXED 5.338A 5.543A MOBILE Standard frequency and time signal- satellite (space-to-Earth) Space research 5.544 5.545 5.149	-Fixed links		



31.3 - 34.2 GHz	
Allocation to services	

Frequency	ITU Region 1 Allocation	Kuwait National Allocation	Major	Notes &
	110 Region 1 Anocation	Ruwait National Anocation	Utilization	Remarks
31.3-31.5	EARTH EXPLORATION- SATELLITE (passive) RADIO ASTRONOMY SPACE RESEARCH (passive) 5.340	EARTH EXPLORATION- SATELLITE (passive) RADIO ASTRONOMY SPACE RESEARCH (passive) 5.340	- Passive Band	KWT 8
31.5-31.8	EARTH EXPLORATION- SATELLITE (passive) RADIO ASTRONOMY SPACE RESEARCH (passive) Fixed Mobile except aeronautical mobile 5.149 5.546	EARTH EXPLORATION- SATELLITE (passive) RADIO ASTRONOMY SPACE RESEARCH (passive) FIXED MOBILE except aeronautical mobile 5.149 5.546		
31.8-32	FIXED 5.547A RADIONAVIGATION SPACE RESEARCH (deep space) (space-to-Earth) 5.547 5.547B 5.548	FIXED 5.547A RADIONAVIGATION SPACE RESEARCH (deep space) (space-to-Earth) 5.547 5.547B 5.548	FIXED	
32-32.3	FIXED 5.547A RADIONAVIGATION SPACE RESEARCH (deep space) (space-to-Earth) 5.547 5.547C 5.548	FIXED 5.547A RADIONAVIGATION SPACE RESEARCH (deep space) (space-to-Earth) 5.547 5.547C 5.548	FIXED	
32.3-33	FIXED 5.547A INTER-SATELLITE RADIONAVIGATION 5.547 5.547D 5.548	FIXED 5.547A INTER-SATELLITE RADIONAVIGATION 5.547 5.547D 5.548	FIXED	
33-33.4	FIXED 5.547A RADIONAVIGATION 5.547 5.547E	FIXED 5.547A RADIONAVIGATION 5.547 5.547E	FIXED	
33.4-34.2	RADIOLOCATION 5.549	RADIOLOCATION FIXED MOBILE 5.549	-Radar applications	



34.2 - 37.5 GHz
Allocation to services

		inocation to services	Major	Notes &
Frequency	ITU Region 1 Allocation	Kuwait National Allocation	Major Utilization	Remarks
34.2-34.7	RADIOLOCATION SPACE RESEARCH (deep space) (Earth-to-space) 5.549	RADIOLOCATION SPACE RESEARCH (deep space) (Earth-to-space) FIXED MOBILE 5.549	-Radars systems	
34.7-35.2	RADIOLOCATION Space research 5.550 5.549	RADIOLOCATION FIXED MOBILE Space research 5.550 5.549	-Radars systems	
35.2-35.5	METEOROLOGICAL AIDS RADIOLOCATION 5.549	METEOROLOGICAL AIDS RADIOLOCATION FIXED MOBILE 5.549		
35.5-36	METEOROLOGICAL AIDS EARTH EXPLORATION- SATELLITE (active) RADIOLOCATION SPACE RESEARCH (active) 5.549 5.549A	METEOROLOGICAL AIDS EARTH EXPLORATION- SATELLITE (active) RADIOLOCATION SPACE RESEARCH (active) FIXED MOBILE 5.549 5.549A		
36-37	EARTH EXPLORATION- SATELLITE (passive) FIXED MOBILE SPACE RESEARCH (passive) 5.149 5.550A	EARTH EXPLORATION- SATELLITE (passive) FIXED MOBILE SPACE RESEARCH (passive) 5.149 5.550A	-Fixed links	KWT 3
37-37.5	FIXED MOBILE except aeronautical mobile SPACE RESEARCH (space-to-Earth) 5.547	FIXED MOBILE except aeronautical mobile SPACE RESEARCH (space-to-Earth) 5.547	-Fixed links	KWT 3



37.5 - 40.5 GHz	
Allocation to services	:

		on to services		
Frequency	ITU Region 1 Allocation	Kuwait National Allocation	Major Utilization	Notes & Remarks
37.5-38	FIXED FIXED-SATELLITE (space-to-Earth) MOBILE except aeronautical mobile SPACE RESEARCH (space-to-Earth) Earth exploration-satellite (space-to-Earth) 5.547	FIXED FIXED-SATELLITE (space-to-Earth) MOBILE except aeronautical mobile SPACE RESEARCH (space-to-Earth) Earth exploration-satellite (space-to-Earth) 5.547	-Fixed links	KWT 3
38-39.5	FIXED FIXED-SATELLITE (space-to-Earth) MOBILE Earth exploration-satellite (space-to-Earth) 5.547	FIXED FIXED-SATELLITE (space-to-Earth) MOBILE Earth exploration-satellite (space-to-Earth) 5.547	-Fixed links	KWT 3
39.5-40	FIXED FIXED-SATELLITE (space-to-Earth) 5.516B MOBILE MOBILE-SATELLITE (space-to-Earth) Earth exploration-satellite (space-to-Earth) 5.547	FIXED FIXED-SATELLITE (space-to-Earth) 5.516B MOBILE MOBILE MOBILE-SATELLITE (space-to-Earth) Earth exploration-satellite (space-to-Earth) 5.547	-Fixed links	KWT 3
40-40.5	EARTH EXPLORATION- SATELLITE (Earth-to-space) FIXED FIXED-SATELLITE (space-to-Earth) 5.516B MOBILE MOBILE-SATELLITE (space-to-Earth) SPACE RESEARCH (Earth-to-space) Earth exploration-satellite (space-to-Earth)	EARTH EXPLORATION- SATELLITE (Earth-to-space) FIXED FIXED-SATELLITE (space-to-Earth) 5.516B MOBILE MOBILE-SATELLITE (space-to-Earth) SPACE RESEARCH (Earth-to-space) Earth exploration-satellite (space-to-Earth)	-Fixed links	KWT 3



		40.5 - 47.5 GHz			
	Allocation to services				
Frequency	ITU Region 1 Allocation	Kuwait National Allocation	Major Utilization	Notes & Remarks	
40.5-41	FIXED FIXED-SATELLITE (space-to-Earth) BROADCASTING BROADCASTING-SATELLITE Mobile 5.547	FIXED FIXED-SATELLITE (space-to-Earth) BROADCASTING BROADCASTING-SATELLITE Mobile 5.547	-FSS applications -Multimedia Wireless Systems (MWS)		
41-42.5	FIXED FIXED-SATELLITE (space-to-Earth) 5.516B BROADCASTING BROADCASTING-SATELLITE Mobile 5.547 5.551F 5.551H 5.551I	FIXED FIXED-SATELLITE (space-to-Earth) 5.516B BROADCASTING BROADCASTING-SATELLITE Mobile 5.547 5.551F 5.551H 5.551I	-FSS applications -Multimedia Wireless Systems (MWS)		
42.5-43.5	FIXED FIXED-SATELLITE (Earth-to-space) 5.552 MOBILE except aeronautical mobile RADIO ASTRONOMY 5.149 5.547	FIXED FIXED-SATELLITE (Earth-to-space) 5.552 MOBILE except aeronautical mobile RADIO ASTRONOMY 5.149 5.547	-Broadband mobile systems -FSS applications -Multimedia Wireless Systems (MWS)		
43.5-47	MOBILE 5.553 MOBILE-SATELLITE RADIONAVIGATION RADIONAVIGATION-SATELLITE 5.554	MOBILE 5.553 MOBILE-SATELLITE RADIONAVIGATION RADIONAVIGATION-SATELLITE 5.554	-Mobile applications -MSS		
47-47.2	AMATEUR AMATEUR-SATELLITE	AMATEUR AMATEUR-SATELLITE	-AMATEUR -Amateur Satellite applications		
47.2-47.5	FIXED FIXED-SATELLITE (Earth-to-space) 5.552 MOBILE 5.552A	FIXED FIXED-SATELLITE (Earth-to-space) 5.552 MOBILE 5.552A			



47.5 - 51.4 GHz
Allocation to services

			3.5	NI - O
Frequency	ITU Region 1 Allocation	Kuwait National Allocation	Major Utilization	Notes & Remarks
47.5-47.9	FIXED FIXED-SATELLITE (Earth-to-space) 5.552 (space-to-Earth) 5.516B 5.554A MOBILE	FIXED FIXED-SATELLITE (Earth-to-space) 5.552 (space-to-Earth) 5.516B 5.554A MOBILE	-FSS -Feeder Links	
47.9-48.2	FIXED FIXED-SATELLITE (Earth-to-space) 5.552 MOBILE 5.552A	FIXED FIXED-SATELLITE (Earth-to-space) 5.552 MOBILE 5.552A	-FSS -Feeder Links	
48.2-48.54	FIXED FIXED-SATELLITE (Earth-to-space) 5.552 (space-to-Earth) 5.516B 5.554A 5.555B MOBILE	FIXED FIXED-SATELLITE (Earth-to-space) 5.552 (space-to-Earth) 5.516B 5.554A 5.555B MOBILE	-FSS -Feeder Links	
48.54-49.44	FIXED FIXED-SATELLITE (Earth-to-space) 5.552 MOBILE 5.149 5.340 5.555	FIXED FIXED-SATELLITE (Earth-to-space) 5.552 MOBILE 5.149 5.340 5.555	Passive band	KWT 8
49.44-50.2	FIXED FIXED-SATELLITE (Earth-to-space) 5.338A 5.552 (space-to-Earth) 5.516B 5.554A 5.555B MOBILE	FIXED FIXED-SATELLITE (Earth-to-space) 5.338A 5.552 (space-to-Earth) 5.516B 5.554A 5.555B MOBILE	-FSS -Feeder Links	
50.2-50.4	EARTH EXPLORATION- SATELLITE (passive) SPACE RESEARCH (passive) 5.340	EARTH EXPLORATION- SATELLITE (passive) SPACE RESEARCH (passive) 5.340	Passive band	KWT 8
50.4-51.4	FIXED FIXED-SATELLITE (Earth-to-space) 5.338A MOBILE Mobile-satellite (Earth-to-space)	FIXED FIXED-SATELLITE (Earth-to-space) 5.338A MOBILE Mobile-satellite (Earth-to-space)		



51.4 - 58.2 GHz Allocation to services				
Frequency	ITU Region 1 Allocation	Kuwait National Allocation	Major Utilization	Notes & Remarks
51.4-52.6	FIXED 5.338A MOBILE 5.547 5.556	FIXED 5.338A MOBILE 5.547 5.556	Fixed Links	
52.6-54.25	EARTH EXPLORATION- SATELLITE (passive) SPACE RESEARCH (passive) 5.340 5.556	EARTH EXPLORATION- SATELLITE (passive) SPACE RESEARCH (passive) 5.340 5.556	Passive band	KWT 8
54.25-55.78	EARTH EXPLORATION- SATELLITE (passive) INTER-SATELLITE 5.556A SPACE RESEARCH (passive) 5.556B	EARTH EXPLORATION- SATELLITE (passive) INTER-SATELLITE 5.556A SPACE RESEARCH (passive) 5.556B	Passive Band	
55.78-56.9	EARTH EXPLORATION- SATELLITE (passive) FIXED 5.557A INTER-SATELLITE 5.556A MOBILE 5.558 SPACE RESEARCH (passive) 5.547 5.557	EARTH EXPLORATION- SATELLITE (passive) FIXED 5.557A INTER-SATELLITE 5.556A MOBILE 5.558 SPACE RESEARCH (passive) 5.547 5.557	Fixed Links	KWT 3
56.9-57	EARTH EXPLORATION- SATELLITE (passive) FIXED INTER-SATELLITE 5.558A MOBILE 5.558 SPACE RESEARCH (passive) 5.547 5.557	EARTH EXPLORATION- SATELLITE (passive) FIXED INTER-SATELLITE 5.558A MOBILE 5.558 SPACE RESEARCH (passive) 5.547 5.557	Fixed Links	KWT 3
57-58.2	EARTH EXPLORATION- SATELLITE (passive) FIXED INTER-SATELLITE 5.556A MOBILE 5.558 SPACE RESEARCH (passive) 5.547 5.557	EARTH EXPLORATION- SATELLITE (passive) FIXED INTER-SATELLITE 5.556A MOBILE 5.558 SPACE RESEARCH (passive) 5.547 5.557	-SRD applications -Fixed Links	KWT 11 KWT 3



58.2 - 71 GHz
Allocation to services

	rinocati	on to services		
Frequency	ITU Region 1 Allocation	Kuwait National Allocation	Major Utilization	Notes & Remarks
58.2-59	EARTH EXPLORATION- SATELLITE (passive) FIXED MOBILE SPACE RESEARCH (passive) 5.547 5.556	EARTH EXPLORATION- SATELLITE (passive) FIXED MOBILE SPACE RESEARCH (passive) 5.547 5.556	-Fixed links -SRD applications	KWT 11 KWT 3
59-59.3	EARTH EXPLORATION- SATELLITE (passive) FIXED INTER-SATELLITE 5.556A MOBILE 5.558 RADIOLOCATION 5.559 SPACE RESEARCH (passive)	EARTH EXPLORATION- SATELLITE (passive) FIXED INTER-SATELLITE 5.556A MOBILE 5.558 RADIOLOCATION 5.559 SPACE RESEARCH (passive)	-Fixed links -SRD applications	KWT 11 KWT 3
59.3-64	FIXED INTER-SATELLITE MOBILE 5.558 RADIOLOCATION 5.559 5.138	FIXED INTER-SATELLITE MOBILE 5.558 RADIOLOCATION 5.559 5.138	-Fixed links -SRD applications	KWT 11 KWT 3
64-65	FIXED INTER-SATELLITE MOBILE except aeronautical mobile 5.547 5.556	FIXED INTER-SATELLITE MOBILE except aeronautical mobile 5.547 5.556	-Fixed links -SRD applications	KWT 11 KWT 3
65-66	EARTH EXPLORATION- SATELLITE FIXED INTER-SATELLITE MOBILE except aeronautical mobile SPACE RESEARCH 5.547	EARTH EXPLORATION- SATELLITE FIXED INTER-SATELLITE MOBILE except aeronautical mobile SPACE RESEARCH 5.547	-Fixed links -SRD applications	KWT 11 KWT 3
66-71	INTER-SATELLITE MOBILE 5.553 5.558 MOBILE-SATELLITE RADIONAVIGATION RADIONAVIGATION-SATELLITE 5.554	INTER-SATELLITE MOBILE 5.553 5.558 MOBILE-SATELLITE RADIONAVIGATION RADIONAVIGATION-SATELLITE 5.554		



71 - 81 GHz
Allocation to services

Affocation to services				
Frequency	ITU Region 1 Allocation	Kuwait National Allocation	Major Utilization	Notes & Remarks
71-74	FIXED FIXED-SATELLITE (space-to-Earth) MOBILE MOBILE-SATELLITE (space-to-Earth)	FIXED FIXED-SATELLITE (space-to-Earth) MOBILE MOBILE-SATELLITE (space-to-Earth)	-Fixed links	KWT3
74-76	FIXED FIXED-SATELLITE (space-to-Earth) MOBILE BROADCASTING BROADCASTING-SATELLITE Space research (space-to-Earth) 5.561	FIXED FIXED-SATELLITE (space-to-Earth) MOBILE BROADCASTING BROADCASTING-SATELLITE Space research (space-to-Earth) 5.561	-Fixed links -SRD applications	KWT3 KWT 11
76-77.5	RADIO ASTRONOMY RADIOLOCATION Amateur Amateur-satellite Space research (space-to-Earth) 5.149	RADIO ASTRONOMY RADIOLOCATION Amateur Amateur-satellite Space research (space-to-Earth) 5.149	-Amateur applications -Amateur Satellite applications -Radar applications -Radio astronomy applications - RTTT	KWT 11
77.5-78	AMATEUR AMATEUR-SATELLITE RADIOLOCATION 5.559B Radio astronomy Space research (space-to-Earth) 5.149	AMATEUR AMATEUR-SATELLITE RADIOLOCATION 5.559B Radio astronomy Space research (space-to-Earth) 5.149	AMATEUR -automotive SRR (RTTT) -SRD applications	KWT 11
78-79	RADIOLOCATION Amateur Amateur-satellite Radio astronomy Space research (space-to-Earth) 5.149 5.560	RADIOLOCATION Amateur Amateur-satellite Radio astronomy Space research (space-to-Earth) 5.149 5.560	- Radio astronomy applications -Radiolocation services -SRD applications	KWT 11
79-81	RADIO ASTRONOMY RADIOLOCATION Amateur Amateur-satellite Space research (space-to-Earth) 5.149	RADIO ASTRONOMY RADIOLOCATION Amateur Amateur-satellite Space research (space-to-Earth) 5.149	- Radio astronomy applications -Radiolocation services -SRD applications	KWT 11



81 - 94.1 GHz Allocation to services

	Anocation to services				
Frequency	ITU Region 1 Allocation	Kuwait National Allocation	Major Utilization	Notes & Remarks	
81-84	FIXED 5.338A FIXED-SATELLITE (Earth-to-space) MOBILE MOBILE-SATELLITE (Earth-to-space) RADIO ASTRONOMY Space research (space-to-Earth) 5.149 5.561A	FIXED 5.338A FIXED-SATELLITE (Earth-to-space) MOBILE MOBILE-SATELLITE (Earth-to-space) RADIO ASTRONOMY Space research (space-to-Earth) 5.149 5.561A	Fixed links -SRD applications	KWT3 KWT 11	
84-86	FIXED 5.338A FIXED-SATELLITE (Earth-to-space) 5.561B MOBILE RADIO ASTRONOMY 5.149	FIXED 5.338A FIXED-SATELLITE (Earth-to-space) 5.561B MOBILE RADIO ASTRONOMY 5.149	-Fixed links -SRD applications	KWT3 KWT 11	
86-92	EARTH EXPLORATION- SATELLITE (passive) RADIO ASTRONOMY SPACE RESEARCH (passive) 5.340	EARTH EXPLORATION- SATELLITE (passive) RADIO ASTRONOMY SPACE RESEARCH (passive) 5.340	Passive band	KWT 8	
92-94	FIXED 5.338A MOBILE RADIO ASTRONOMY RADIOLOCATION 5.149	FIXED 5.338A MOBILE RADIO ASTRONOMY RADIOLOCATION 5.149	Fixed Links	KWT 3	
94-94.1	EARTH EXPLORATION- SATELLITE (active) RADIOLOCATION SPACE RESEARCH (active) Radio astronomy 5.562 5.562A	EARTH EXPLORATION- SATELLITE (active) RADIOLOCATION SPACE RESEARCH (active) Radio astronomy 5.562 5.562A			



94.1 - 111.8 GHz Allocation to services				
Frequency	ITU Region 1 Allocation Kuwait National Allocation		Major Utilization	Notes & Remarks
94.1-95	FIXED MOBILE RADIO ASTRONOMY RADIOLOCATION 5.149	FIXED MOBILE RADIO ASTRONOMY RADIOLOCATION 5.149		
95-100	FIXED MOBILE RADIO ASTRONOMY RADIOLOCATION RADIONAVIGATION RADIONAVIGATION-SATELLITE 5.149 5.554	FIXED MOBILE RADIO ASTRONOMY RADIOLOCATION RADIONAVIGATION RADIONAVIGATION-SATELLITE 5.149 5.554		
100-102	EARTH EXPLORATION- SATELLITE (passive) RADIO ASTRONOMY SPACE RESEARCH (passive) 5.340 5.341	EARTH EXPLORATION- SATELLITE (passive) RADIO ASTRONOMY SPACE RESEARCH (passive) 5.340 5.341	Passive band	KWT 8
102-105	FIXED MOBILE RADIO ASTRONOMY 5.149 5.341	FIXED MOBILE RADIO ASTRONOMY 5.149 5.341		
105-109.5	FIXED MOBILE RADIO ASTRONOMY SPACE RESEARCH (passive) 5.562B 5.149 5.341	FIXED MOBILE RADIO ASTRONOMY SPACE RESEARCH (passive) 5.562B 5.149 5.341		
109.5-111.8	EARTH EXPLORATION- SATELLITE (passive) RADIO ASTRONOMY SPACE RESEARCH (passive) 5.340 5.341	EARTH EXPLORATION- SATELLITE (passive) RADIO ASTRONOMY SPACE RESEARCH (passive) 5.340 5.341	Passive band	KWT 8



151.5-155.5

130 - 155.5 GHz Allocation to services				
Frequency	ITU Region 1 Allocation	Kuwait National Allocation	Major Utilization	Notes & Remarks
130-134	EARTH EXPLORATION- SATELLITE (active) 5.562E FIXED INTER-SATELLITE MOBILE 5.558 RADIO ASTRONOMY 5.149 5.562A	EARTH EXPLORATION- SATELLITE (active) 5.562E FIXED INTER-SATELLITE MOBILE 5.558 RADIO ASTRONOMY 5.149 5.562A		
134-136	AMATEUR AMATEUR-SATELLITE Radio astronomy	AMATEUR AMATEUR-SATELLITE Radio astronomy	AMATEUR	
136-141	RADIO ASTRONOMY RADIOLOCATION Amateur Amateur-satellite 5.149	RADIO ASTRONOMY RADIOLOCATION Amateur Amateur-satellite 5.149		
141-148.5	FIXED MOBILE RADIO ASTRONOMY RADIOLOCATION 5.149	FIXED MOBILE RADIO ASTRONOMY RADIOLOCATION 5.149		
148.5-151.5	EARTH EXPLORATION- SATELLITE (passive) RADIO ASTRONOMY SPACE RESEARCH (passive) 5.340	EARTH EXPLORATION- SATELLITE (passive) RADIO ASTRONOMY SPACE RESEARCH (passive) 5.340	Passive band	KWT 8
151 5 155 5	FIXED MOBILE	FIXED MOBILE		

RADIO ASTRONOMY

RADIOLOCATION

5.149

RADIO ASTRONOMY

RADIOLOCATION

5.149



155.5 - 185 GHz
Allocation to services

	Anotation to services				
Frequency	ITU Region 1 Allocation	Kuwait National Allocation	Major Utilization	Notes & Remarks	
155.5-158.5	EARTH EXPLORATION- SATELLITE (passive) FIXED MOBILE RADIO ASTRONOMY SPACE RESEARCH (passive) 5.562B 5.149 5.562F 5.562G	EARTH EXPLORATION- SATELLITE (passive) FIXED MOBILE RADIO ASTRONOMY SPACE RESEARCH (passive) 5.562B 5.149 5.562F 5.562G			
158.5-164	FIXED FIXED-SATELLITE (space-to-Earth) MOBILE MOBILE-SATELLITE (space-to-Earth)	FIXED FIXED-SATELLITE (space-to-Earth) MOBILE MOBILE-SATELLITE (space-to-Earth)			
164-167	EARTH EXPLORATION- SATELLITE (passive) RADIO ASTRONOMY SPACE RESEARCH (passive) 5.340	EARTH EXPLORATION- SATELLITE (passive) RADIO ASTRONOMY SPACE RESEARCH (passive) 5.340	Passive band	KWT 8	
167-174.5	FIXED FIXED-SATELLITE (space-to-Earth) INTER-SATELLITE MOBILE 5.558 5.149 5.562D	FIXED FIXED-SATELLITE (space-to-Earth) INTER-SATELLITE MOBILE 5.558 5.149 5.562D			
174.5-174.8	FIXED INTER-SATELLITE MOBILE 5.558	FIXED INTER-SATELLITE MOBILE 5.558			
174.8-182	EARTH EXPLORATION- SATELLITE (passive) INTER-SATELLITE 5.562H SPACE RESEARCH (passive)	EARTH EXPLORATION- SATELLITE (passive) INTER-SATELLITE 5.562H SPACE RESEARCH (passive)			
182-185	EARTH EXPLORATION- SATELLITE (passive) RADIO ASTRONOMY SPACE RESEARCH (passive) 5.340	EARTH EXPLORATION- SATELLITE (passive) RADIO ASTRONOMY SPACE RESEARCH (passive) 5.340	Passive band	KWT 8	



185 - 226 GHz
Allocation to services

Affocation to services				
Frequency	ITU Region 1 Allocation	Kuwait National Allocation	Major Utilization	Notes & Remarks
185-190	EARTH EXPLORATION- SATELLITE (passive) INTER-SATELLITE 5.562H SPACE RESEARCH (passive)	EARTH EXPLORATION- SATELLITE (passive) INTER-SATELLITE 5.562H SPACE RESEARCH (passive)		
190-191.8	EARTH EXPLORATION- SATELLITE (passive) SPACE RESEARCH (passive) 5.340	EARTH EXPLORATION- SATELLITE (passive) SPACE RESEARCH (passive) 5.340	Passive band	KWT 8
191.8-200	FIXED INTER-SATELLITE MOBILE 5.558 MOBILE-SATELLITE RADIONAVIGATION RADIONAVIGATION-SATELLITE 5.149 5.341 5.554	FIXED INTER-SATELLITE MOBILE 5.558 MOBILE-SATELLITE RADIONAVIGATION RADIONAVIGATION-SATELLITE 5.149 5.341 5.554		
200-209	EARTH EXPLORATION- SATELLITE (passive) RADIO ASTRONOMY SPACE RESEARCH (passive) 5.340 5.341 5.563A	EARTH EXPLORATION- SATELLITE (passive) RADIO ASTRONOMY SPACE RESEARCH (passive) 5.340 5.341 5.563A	Passive band	KWT 8
209-217	FIXED FIXED-SATELLITE (Earth-to-space) MOBILE RADIO ASTRONOMY 5.149 5.341	FIXED FIXED-SATELLITE (Earth-to-space) MOBILE RADIO ASTRONOMY 5.149 5.341		
217-226	FIXED FIXED-SATELLITE (Earth-to-space) MOBILE RADIO ASTRONOMY SPACE RESEARCH (passive) 5.562B 5.149 5.341	FIXED FIXED-SATELLITE (Earth-to-space) MOBILE RADIO ASTRONOMY SPACE RESEARCH (passive) 5.562B 5.149 5.341		



226 - 248 GHz					
	Allocation to services				
Frequency	ITU Region 1 Allocation	Kuwait National Allocation	Major Utilization	Notes & Remarks	
226-231.5	EARTH EXPLORATION- SATELLITE (passive) RADIO ASTRONOMY SPACE RESEARCH (passive) 5.340	EARTH EXPLORATION- SATELLITE (passive) RADIO ASTRONOMY SPACE RESEARCH (passive) 5.340	Passive band	KWT 8	
231.5-232	FIXED MOBILE Radiolocation	FIXED MOBILE Radiolocation			
232-235	FIXED FIXED-SATELLITE (space-to-Earth) MOBILE Radiolocation	FIXED FIXED-SATELLITE (space-to-Earth) MOBILE Radiolocation			
235-238	EARTH EXPLORATION- SATELLITE (passive) FIXED-SATELLITE (space-to-Earth) SPACE RESEARCH (passive) 5.563A 5.563B	EARTH EXPLORATION- SATELLITE (passive) FIXED-SATELLITE (space-to-Earth) SPACE RESEARCH (passive) 5.563A 5.563B			
238-240	FIXED FIXED-SATELLITE (space-to-Earth) MOBILE RADIOLOCATION RADIONAVIGATION RADIONAVIGATION-SATELLITE	FIXED FIXED-SATELLITE (space-to-Earth) MOBILE RADIOLOCATION RADIONAVIGATION RADIONAVIGATION-SATELLITE			
240-241	FIXED MOBILE RADIOLOCATION	FIXED MOBILE RADIOLOCATION			
241-248	RADIO ASTRONOMY RADIOLOCATION Amateur Amateur-satellite 5.138 5.149	RADIO ASTRONOMY RADIOLOCATION Amateur Amateur-satellite 5.138 5.149	-ISM -SRD applications	KWT 11 KWT 10	



265-275

275-3000

248 - 3 000 GHz Allocation to services Notes & Major Frequency **ITU Region 1 Allocation Kuwait National Allocation** Utilization Remarks **AMATEUR** AMATEUR **AMATEUR** AMATEUR-SATELLITE AMATEUR-SATELLITE AMATEUR-248-250 KWT 6 Radio astronomy Radio astronomy **SATELLITE** 5.149 5.149 EARTH EXPLORATION-EARTH EXPLORATION-Passive band SATELLITE (passive) SATELLITE (passive) KWT8 250-252 RADIO ASTRONOMY RADIO ASTRONOMY SPACE RESEARCH (passive) SPACE RESEARCH (passive) 5.340 5.563A 5.340 5.563A **FIXED FIXED MOBILE MOBILE** MOBILE-SATELLITE (Earth-to-MOBILE-SATELLITE (Earth-tospace) space) 252-265 RADIO ASTRONOMY RADIO ASTRONOMY RADIONAVIGATION RADIONAVIGATION

RADIONAVIGATION-SATELLITE

5.149 5.554

FIXED
FIXED-SATELLITE (Earth-to-space)

MOBILE

RADIO ASTRONOMY

5.149 5.563A

(Not allocated) 5.565

RADIONAVIGATION-SATELLITE

5.149 5.554

FIXED


FIXED-SATELLITE (Earth-to-space)

MOBILE

RADIO ASTRONOMY

5.149 5.563A

(Not allocated) 5.565





KWT 1:

Land Mobile Duplex (VHF)

138.000-139.000 MHz paired with 142.100-143.100 MHz,

139.000-139.475 MHz paired with 143.100-143.575 MHz,

148.000-149.900 MHz paired with 153.000-154.900 MHz,

150.050-151.000 MHz paired with 155.050-156.000 MHz,

164.500-166.500 MHz paired with 169.500-171.500 MHz,

Land Mobile Duplex (UHF)

335.400-338.400 MHz paired with 340.900-343.900 MHz,

351.400-355.400 MHz paired with 357.400-361.400 MHz,

367.900-371.000 MHz paired with 371.900-375.000 MHz

450.000-455.000 MHz paired with 460.000-465.000 MHz,

455.000-460.000 MHz paired with 465.000-470.000 MHz

KWT 2:

Land Mobile Simplex (VHF)

139.475-140.750 MHz, 140.750-142.100 MHz,

143.575-144 MHz, 146-148.000 MHz,

151-153 MHz, 154.900-155.050 MHz,

162.025-164.500 MHz, 166.500-169.500 MHz,

171.500-173.800 MHz, 230-235 MHz,

235-300 MHz

Land Mobile Simplex (UHF)

300-322MHz,	322-328.600 MHz,
338.400-340.900 MHz,	343.900-351.400 MHz,
355.400-357.400 MHz,	361.400-367.900 MHz,
371-371.900 MHz,	375-383 MHz,
387-389 MHz,	393-399.900 MHz,
400.050-400.150 MHz,	400.150-401.000 MHz,
423-430 MHz,	440-450 MHz



KWT 3: Fixed

2400 - 2483.5 MHz*	
3400 - 3600 MHz	ITU-R F.1488
4400 - 5000 MHz	ITU-R F.1099
5650 - 5725 MHz*	
5725 - 5925 MHz*	
5.925 - 6.425 GHz	ITU-R F.383
6.425 - 7.11 GHz	ITU-R F.384
7.11 - 7.725 GHz	ITU-R F.385
7.725 - 8.725 GHz	ITU-R F.386
10.7 - 11.7 GHz	ITU-R F.387
12.75 - 13.25 GHz	ITU-R F.497
14.4 - 15.35 GHz	ITU-R F.636
17.7 - 19.7 GHz	ITU-R F595
21.2 - 23.6 GHz	ITU-R F.637
24.25 - 29.5 GHz	ITU-R F.748
36.0 - 40.5 GHz	ITU-R F.749
51.4 - 52.6 GHz	ITU-R F.1496
55.78 - 66 GHz	ITU-R F.1497
71 - 76 GHz /81-86 GHz	ITU-R F.2006
92 - 94 GHz	ITU-R F.2004
ΨΩ 1 1 '	

^{*} Secondary basis



KWT 4: International Mobile Telecommunication (IMT)

```
694 – 790 MHz
791 – 862 MHz
880 – 960 MHz
1427 – 1518 MHz
1710 – 1785 MHz / 1805 – 1880 MHz
1920 – 1980 MHz / 2110 – 2170 MHz
1980 – 2010MHz/ 2170–2200MHz (terrestrial component of IMT)
2300 – 2400 MHz
2500 – 2690 MHz
3400 – 3800 MHz
```

KWT 5: Earth Stations

Very Small Aperture Terminal (VSAT)

Frequency ranges in C-Band

```
3 800 – 4 200 MHz (space-to-Earth)
4 500 – 4 800 MHz (space-to-Earth)
5 150 – 5 250 MHz (Earth-to-space)
5 725 – 6 725 MHz (Earth-to-space)
```

Frequency ranges in Ku – Band

```
10.7 – 11.7 GHz (space-to-Earth) / (Earth-to-space)
12.5 – 13.25 GHz (space-to-Earth) / (Earth-to-space)
13.75 –14.5 GHz (Earth-to-space)
```

Frequency ranges in Ka-Band

```
19.7 – 21.2 GHz (space-to-Earth)
27.5 – 31 GHz (Earth-to-space)
```



Digital Satellite News Gathering (DSNG)

Frequency ranges in Ku – Band

10.7 – 11.7 GHz (space-to-Earth) / (Earth-to-space)

12.5 – 13.25 GHz (space-to-Earth) / (Earth-to-space)

13.75 –14.8 GHz (Earth-to-space)

Frequency ranges in Ka–Band

19.7 – 21.2 GHz (space-to-Earth)

27.5 – 31 GHz (Earth-to-space)

Earth Station installed on Vessel (ESV)

Frequency Ranges in L-Band

1 518 – 1 559 MHz

1 626.5 – 1 660.5 MHz

1 668 – 1 675 MHz

Frequency Ranges in C-Band

3 800 – 4 200 MHz (space-to-Earth)

5 925 – 6 425 MHz (Earth-to-space)

Frequency Ranges in Ku – Band

10.70 – 12.75 GHz (space-to-Earth)

14.0 –14.5 GHz (Earth-to-space)

Frequency Ranges in Ka – Band

19.7–20.2 GHz (space-to-Earth)

29.5–30.0 GHz (Earth-to-space)



Earth Station installed on Aircraft (ESA)

Frequency Ranges in L-Band

1 518 – 1 559 MHz

1 626.5 – 1 660.5 MHz

1 668 – 1 675 MHz

Frequency Ranges in Ka - Band

19.7–20.2 GHz (space-to-Earth)

29.5-30.0 GHz (Earth-to-space)

Mobile Satellite Service (MSS)

Frequency Ranges in L – Band

1 518-1 525 MHz (space-to-Earth)

1 525-1 559 MHz (space-to-Earth)

1 626.5-1 660.5 MHz (space-to-Earth)

1 668-1 675 MHz (Earth-to-space)

1 980- 2010 MHz (Earth-to-space)

KWT 6: Amateur

135.7 – 137.8 kHz*	21 000 – 21 450 kHz	77.5 – 78 GHz
1 810 – 1 850 kHz	24 890 – 24 990 kHz	78 – 81 GHz*
1850 – 2000 kHz*	28 – 29.7 MHz	122.25 – 123 GHz*
3 500 – 3 800 kHz	50-52 MHz*	134 – 136 GHz
5 351.5 – 5 366.5 kHz*	144 – 146 MHz	136 – 141 GHz*
7 000 – 7 200 kHz	435 – 438 MHz	241 – 248 GHz*
10 100 – 10 150 kHz*	24 – 24.05 GHz	248 – 250 GHz
14 000 – 14 350 kHz	47 – 47.2 GHz	
18 068 – 18 168 kHz	76 – 77.5 GHz*	

^{*} secondary basis



KWT 7: Maritime

415 – 526.5 kHz	406 – 406.1 MHz	5 460 – 5 650 MHz
1.6 – 30 MHz	457.5125 – 457.5875 MHz	9 200 – 9 500 MHz
121.5/123.1 MHz	467.5125 – 467.5875 MHz	13.4 – 14 GHz
156 –162.025 MHz	2 900 – 3 100 MHz	

KWT 8: Prohibited ranges for transmitting

To protect the passive services, all emissions are prohibited in the following bands:

1 400 – 1 427 MHz	
2 690 – 2 700 MHz 5.422	except those provided for by ITU Radio Regulation Article
10.68 – 10.7 GHz 5.483	except those provided for by ITU Radio Regulation Article
15.35 – 15.4 GHz 5.511	except those provided for by ITU Radio Regulation Article
23.6 – 24 GHz	
31.3 – 31.5 GHz	
48.94 – 49.04 GHz	from airborne stations
50.2 - 50.4 GHz	
52.6 – 54.25 GHz	
86 – 92 GHz	
100 – 102 GHz	
109.5 – 111.8 GHz	
114.25 – 116 GHz	
148.5 – 151.5 GHz	
164 – 167 GHz	
182 – 185 GHz	
190 – 191.8 GHz	
200 – 209 GHz	
226 – 231.5 GHz 250 – 252 GHz	
230 – 232 GHZ	

Refer to ITU Radio Regulation Article 5.340 Aircraft transmissions are prohibited in the following bands:

1 664.4 – 1 668.4 MHz for air to ground transmissions (ITU Radio Regulation Article 5.379A) 8 025 – 8 400 MHz (ITU Radio Regulation Article 5.463)



KWT 9: Distress and emergency frequencies

a) 490 kHz 518 kHz 4 209.5 kHz

For NAVTEX in GMDSS (Refer to ITU Radio Regulations Articles 5.79A and 5.84)

b) 490 kHz 4 209.5 kHz

Used exclusively for the transmission by coast stations of navigational and meteorological warnings and urgent information to ships, by means of narrow band direct printing telegraphy. (Refer to ITU Radio Regulations Articles 5.82 and 5.131)

c) 518 kHz

Supplementary frequency for Maritime Mobile Service (Refer to ITU Radio Regulations Articles 5.84, 33, 51, 52 and Appendix 15).

d) 2 182 kHz

International distress and calling frequency for radiotelephony are prescribed in ITU Radio Regulations Articles 5.108, 28, 30, 32, 51, 52 and 57.

e) 2 187.5 kHz 4 207.5 kHz 6 312 kHz 8 414.5 kHz 12 577 kHz 16 804.5 kHz

156.525 MHz

International distress frequencies for digital selective calling (refer to ITU Radio Regulations Articles 5.109 and 5.110)

f) 2 174.5 kHz 4 177.5 kHz 6 268 kHz 8 376.5 kHz 12 520 kHz 16 695 kHz

International distress frequencies for narrow–band direct–printing telegraphy. (Refer to ITU Radio Regulations Article 5.110)

g) 2 182 kHz 3 023 kHz 5 680 kHz 8 364 kHz 10 003 kHz 14 993 kHz

19 993 kHz

The frequencies 121.5 MHz, 156.525 MHz, 156.8 MHz and 243 MHz may also be used, for search and rescue operations concerning manned space vehicles (Refer to ITU Radio Regulations Article 5.111)

h) 3 023 kHz 4 125 kHz 5 680 kHz 6 215 kHz 8 291 kHz 12 290 kHz 16 420 kHz

These frequencies may also be used, by stations of the Maritime Mobile Service engaged in coordinated search and rescue operations (Refer to ITU Radio Regulations Articles 5.115, 5.130 and 5.145)

I) 4 210 kHz 6 314 kHz 8 416.5 kHz 12 579 kHz 16 806.5 kHz 19 680.5 kHz 22 376 kHz 26 100.5 kHz

The international frequencies for the transmission of Maritime Safety Information (MSI) (Refer to ITU Radio Regulations Article 5.132)

j) 121.5 MHz

Is aeronautical emergency frequency and 123.1 MHz is the auxiliary to 121.5 MHz, Mobile Stations of the Maritime Mobile Service may communicate on these frequencies for distress and safety purposes with stations of the Aeronautical Mobile Service. (Refer to ITU Radio Regulation Article 5.200)

k) 156.8 MHz

International distress, safety and calling frequency for the maritime mobile VHF radiotelephone service



1) 243 MHz

The frequency for use by survival craft stations and equipment used for survival purposes (Refer to ITU Radio Regulations Article 5.256)

m) 406 - 406.1 MHz

Used by the Mobile Satellite Service is limited to low power satellite Emergency Position—Indicating Radio-beacons (EPIRB) (Refer to ITU Radio Regulations Articles 5.266 and 5.267)

m) 406 - 406.1 MHz

Used by the Mobile Satellite Service is limited to low power satellite Emergency Position—Indicating Radio-beacons (EPIRB) (Refer to ITU Radio Regulations Articles 5.266 and 5.267) n) 1 530–1 544 MHz 1 626.5 – 1 645.5 MHz

These Bands shall have priority to accommodate the spectrum requirements for Maritime Mobile–Satellite distress, urgency and safety communications of the Global Maritime Distress and Safety System (GMDSS). (Refer to ITU Radio Regulations Article 5.353A) o) $1\,544-1\,545\,\mathrm{MHz}$

Used by the Mobile–Satellite Service (space–to–earth) is limited to distress and safety communications (Refer to ITU Radio Regulations Article 5.356).

p) 1 645.5 – 1 646.5 MHz

Used by the Mobile–Satellite Service (Earth–to–space) and for inter–satellite links is limited to distress and safety communications. (Refer to ITU Radio Regulations Article 5.375) q) 9 200 – 9 500 MHz

For Search and Rescue Transponders (SART) may be used. (Refer to ITU Radio Regulations Article 5.474)

KWT 10: The following frequency bands are allocated for Industrial, Scientific and Medical use (ISM) applications, according to conditions set by the Communication and Information Technology Regulatory Authority:

6765-6795 kHz (center frequency 6 780 kHz)

433.05-434.79 MHz (center frequency 433.92 MHz)

61-61.5 GHz (center frequency 61.25 GHz)

122-123 GHz (center frequency 122.5 GHz)

244-246 GHz (center frequency 245 GHZ)

(RR5.138)

13 553-13 567 kHz (center frequency 13 560 kHz)

26 957-27 283 kHz (center frequency 27 120 kHz)

40.66-40.70 MHz (center frequency 40.68 MHz)

2 400-2500 MHz (center frequency 2 450 MHz)

24-24.25 GHz (center frequency 24.125 GHz)

ISM equipment operating in these bands is subject to the provisions of No. 15.13.

(RR5.150)



KWT 11: Ultra-Wide Band (UWB) and Short-Range Devices (SRD)

These frequency ranges apply to technical conditions according to ITU-R SM.1896, ITU-R M.1033, ITU-R M.2057:

9 kHz - 59.75 kHz	Inductive applications	EN 300 330
59.75 kHz - 60.25 kHz	Inductive applications	EN 300 330
60.25 kHz - 90 kHz	Inductive applications	EN 300 330
9 kHz - 315 kHz	Active Medical Implants and their associated peripherals	EN 302 195
90 kHz - 140 kHz	Inductive applications	EN 300 330
140 kHz - 148.5 kHz	Inductive applications	EN 300 330
148.5 kHz - 5000 kHz	Inductive applications	EN 300 330
315 kHz- 600 kHz	Active Medical Implants and their associated peripherals	EN 302 536
400 kHz - 600 kHz	Inductive applications	EN 300 330
456.9 kHz - 457.1 kHz	Tracking, tracing and data acquisition	EN 300 718
984 kHz - 7484 kHz	Railway applications	EN 302 608
3155 kHz - 3400 kHz	Inductive applications	EN 300 330
5000 kHz - 30 MHz	Inductive applications	EN 300 330
6765 kHz - 6795 kHz	Non-specific	EN 300 330
7300 kHz - 23000 kHz	Railway applications	EN 302 609
7400 kHz - 8800 kHz	Inductive applications	EN 300 330
10200 kHz - 11000 kHz	Inductive applications	EN 300 330
11810 kHz - 12660 kHz	Inductive applications	EN 300 330
12500 kHz - 20000 kHz	Active Medical Implants and their associated peripherals	EN 300 330
13553 kHz - 13567 kHz	Non-specific RFID and EAS	EN 300 330



13567 kHz - 13660 kHz	Inductive applications	EN 300 330
13660 kHz - 13710 kHz	Inductive applications	EN 300 330
13710 kHz - 14010 kHz	Inductive applications	EN 300 330
14010 kHz - 14460 kHz	Inductive applications	EN 300 330
14460 kHz - 15310 kHz	Inductive applications	EN 300 330
26957 kHz - 27283 kHz	Non-specific	EN 300 330
26995, 27045, 27095, 27145, 27195 kHz	Non-specific	EN 300 220
29.7 MHz - 47.0 MHz	Radio microphone applications	EN 300 422
30 MHz - 37.5 MHz	Active Medical Implants and their associated peripherals	EN 302 510
34.995 MHz - 35.225 MHz	Model control	EN 300 220
40.66 MHz - 40.7 MHz	Non-specific	EN 300 220
40.665, 40.675, 40.685, 40,695 MHz	Model control	EN 300 220
72 MHz - 72.25 MHz	Model control	EN 300 220
87.5 MHz - 108 MHz	Wireless audio applications	EN 301 357
138.2 MHz - 138.45 MHz	Non-specific	EN 300 220
169.4 MHz - 169.475 MHz	Non-specific Tracking, tracing and data acquisition Aids for the hearing impaired	EN 300 220 EN 300 220 EN 300 422
169.475 MHZ - 169.4875 MHZ	Non-specific Aids for the hearing impaired	EN 300 220 EN 300 422
169.4875 MHz - 169.5875 MHz	Non-specific Aids for the hearing impaired	EN 300 220 EN 300 422
169.5875 MHz - 169.8125 MHz	Non-specific Aids for the hearing impaired	EN 300 220 EN 300 422
169.4 MHz - 174 MHz	Aids for the hearing impaired	EN 300 422
312 MHz - 315 MHz	Keyless car entry	EN 300 220
401 MHz - 402 MHz	Active Medical Implants and their associated peripherals	EN 302 537



402 MHz - 405 MHz	Active Medical Implants and their associated peripherals	EN 301 839
405 MHz - 406 MHz	Active Medical Implants and their associated peripherals	EN 302 537
433.05 MHz - 434.79 MHz	Non-specific, LPD 433	EN 300 220
863 MHz - 870 MHz	Non-specific, SRD860	EN 300 220
868.7 MHz - 869.2 MHz	Automatic Meter Reading	EN 300 220
869.4 MHz - 869.65 MHz	Non-specific	EN 300 220
865 MHz - 865.6 MHz	RFID	EN 300 208
865.6 MHz - 867.6 MHz	RFID	EN 300 208
867.6 MHz - 868 MHz	RFID	EN 300 208
870 MHz - 875.4 MHz	Non-specific	EN 300 220
870 MHz - 875.8 MHz	Non-specific	EN 300 220
870 MHz - 876 MHz	Non-specific	EN 300 220
870 MHz - 875.6 MHz	Tracking, tracing and data acquisition	EN 303 204
870 MHz - 875.8 MHz	Transport and traffic telematics	EN 300 200
915 MHz - 918 MHz	Non-specific	EN 300 220
918 MHz - 921 MHz	Non-specific	EN 300 220
916.1 - 920.1 MHz	Radio microphone applications including aids for the hearing impaired	EN 300 422
915 - 921 MHz	RFID	EN 302 220
1785 - 1804.8 MHz	Radio microphone applications	EN 300 220
1795 - 1800 MHz	Wireless audio applications	EN 300 220
1880 MHz - 1900 MHz	DECT applications including Cordless Telephony	EN 300 220
2400 MHz - 2483.5 MHz	Wideband data transmission (e.g. WLAN, PMR over WLAN)	EN 300 228
	Radiodetermination applications	EN 300 440



2446 MHz - 2454 MHz	RFID	EN 300 761 EN 300 440
2483.5 MHz - 2500 MHz	Active Medical Implants	EN 301 559
4500 MHz - 7000 MHz	Tank level probing radar	EN 302 372
5150 MHz - 5875 MHz	Indoor conference systems. Indoor only	
5150 MHz - 5250 MHz	Broadband Radio Access Networks (e.g. RLAN). Indoor only	EN 301 893
5250 MHz - 5350 MHz	Broadband Radio Access Networks (e.g. RLAN). Indoor only	EN 301 893
5470 MHz - 5725 MHz	Broadband Radio Access Networks (e.g. RLAN)	EN 301 893
5725 MHz - 5925 MHz	Broadband Radio Access Networks (e.g. RLAN)	EN 301 893
5725 MHz - 5875 MHz	Non-specific Tracking, tracing and data acquisition	EN 300 440 EN 303 258
5795 MHz - 5815 MHz	Transport and traffic telematics	EN 300 674
8500 MHz - 10.6 GHz	Tank level probing radar	EN 302 372
9200 MHz - 9975 MHz	Radiodetermination applications	EN 300 440
10.5 GHz - 10.6 GHz	Radiodetermination applications	EN 300 440
13.4 GHz - 14 GHz	Non-specific	EN 300 440
17.1 GHz - 17.3 GHz	Non-specific Radiodetermination applications	EN 300 440
24 GHz - 24.25 GHz	Non-specific	EN 300 440
24.05 GHz - 27 GHz	Tank level probing radar	EN 302 858
57 GHz - 64 GHz	Non-specific Tank level probing radar	EN 305 550 EN 302 372
57 GHz - 66 GHz	Broadband Radio Access Networks (e.g. RLAN)	EN 302 567



75 GHz - 85 GHz	Tank level probing radar Radiodetermination applications	EN 302 372 EN 302 729
76 GHz - 77 GHz		
	Railway applications and Transport and traffic telematics	EN 301 091
77.5 - 78 GHz	Ground based short range radar including automotive radars	ITU-R M.2057
122 GHz - 123 GHz	Non-specific	EN 305 550
244 GHz - 246 GHz	Non-specific	EN 305 550



KWT 12: Broadcasting

Terrestrial broadcasting plans

Kuwait is signatory of number of ITU-R regional agreements and assigns the frequencies in accordance with the associated plans. Current recorded/coordinated Broadcasting plan/frequencies with respect to their associated agreements are as follows:

GE-75 Agreement

Regional Agreement concerning the use by the Broadcasting Service of frequencies in the Medium Frequency bands in Regions 1 and 3 and in the Low Frequency bands in Region 1.

LF: 150-285 kHz MF: 525-1605 kHz

GE-75 planning area shown in the map below.



GE-75 Recorded Assignments for the State of Kuwait:

Frequency Assignment (kHz)	
540	
630	
963	
1134	
1269	
1341	
1485	
1548	
1602	
1530	



GE-84 Agreement

It is related to the Use of the Band 87.5 - 108 MHz for FM Sound Broadcasting and includes the countries of Region 1 as defined in No. 393 of the Radio Regulations along with the Democratic Republic of Afghanistan and the Islamic Republic of Iran. The plan includes assignment in VHF-FM band i.e. Band II: 87.5-108 MHz



GE-84 Recorded FM Assignments for the State of Kuwait:

ū
Frequency Assignment (MHz)
89.3
88.8
96.9
103.8
99.1
97.5
89
107.4
98.6
98.9
98.4
100.2
90.4
107.7
100
90.1
87.9
104.2
99.7
88.1
104
97.7
89.5
107.9
100.5
103.7

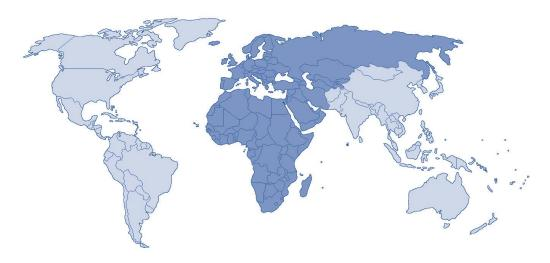


GE-06 Agreement

Covers

Band III: 174-230 MHz Band IV: 470-582 MHz Band V: 582-862 MHz

in ITU-R Region 1 (those parts of Region 1, as defined in No. 5.3 of the Radio Regulations, situated to the west of meridian 170° E and to the north of parallel 40° S, except the territories of Mongolia) and the Islamic Republic of Iran.



The following frequencies are assigned

Champal	Fragues av Assignment (MILIT)
Channel	Frequency Assignment (MHz)
11A	216.928
11B	218.64
11D	222.064
12A	223.936
12C	227.36
5	177.5
5	177.5
6	184.5
7	191.5
8	198.5
9	205.5
10	212.5

Channel	Frequency Assignment (MHz)
21	474
24	498
27	522
29	538
30	546
31	554
32	562
34	578
36	594
39	618
41	634
44	658
46	674



KWT 13: AERONAUTICAL MOBILE

The following frequencies are assigned for aeronautical mobile in Kuwait:

Frequency	purpose
118.15	*GP
118.225	GP
118.3	GP
118.5	GP
120.125	GP
121.3	GP
121.5	GP
121.7	GP
121.775	GP
121.8	GP
121.9	GP
121.975	GP
123.05	GP
123.825	GP
124.8	GP
125.2	GP
125.3	GP
126.225	GP
126.625	GP
127.15	GP
127.55	GP
127.7	GP
131.15	GP
131.175	GP
131.225	GP
131.5	GP
131.6	GP
131.625	GP
131.675	GP
131.725	GP
132	GP
132.025	GP
132.1	GP
132.6	GP
135.5	GP
135.85	GP
136.775	GP

^{*}GP General purpose



INTERNATIONAL FOOTNOTES





- **5.53** Administrations authorizing the use of frequencies below 8.3 kHz shall ensure that no harmful interference is caused to services to which the bands above 8.3 kHz are allocated. (WRC-12)
- 5.54 Administrations conducting scientific research using frequencies below 8.3 kHz are urged to advise other administrations that may be concerned in order that such research may be afforded all practicable protection from harmful interference. (WRC-12)
- 5.54A Use of the 8.3-11.3 kHz frequency band by stations in the meteorological aids service is limited to passive use only. In the band 9-11.3 kHz, meteorological aids stations shall not claim protection from stations of the radionavigation service submitted for notification to the Bureau prior to 1 January 2013. For sharing between stations of the meteorological aids service and stations in the radionavigation service submitted for notification after this date, the most recent version of Recommendation ITU-R RS.1881 should be applied. (WRC-12)
- **5.54B** *Additional allocation:* in Algeria, Saudi Arabia, Bahrain, Egypt, the United Arab Emirates, the Russian Federation, Iran (Islamic Republic of), Iraq, **Kuwait**, Lebanon, Morocco, Qatar, the Syrian Arab Republic, Sudan and Tunisia, the frequency band 8.3-9 kHz is also allocated to the radionavigation, fixed and mobile services on a primary basis. (WRC-15)
- **5.54C** Additional allocation: in China, the frequency band 8.3-9 kHz is also allocated to the maritime radionavigation and maritime mobile services on a primary basis. (WRC-12)
- **5.55** Additional allocation: in Armenia, the Russian Federation, Georgia, Kyrgyzstan, Tajikistan and Turkmenistan, the frequency band 14-17 kHz is also allocated to the radionavigation service on a primary basis. (WRC-15)
- The stations of services to which the bands 14-19.95 kHz and 20.05-70 kHz and in Region 1 also the bands 72-84 kHz and 86-90 kHz are allocated may transmit standard frequency and time signals. Such stations shall be afforded protection from harmful interference. In Armenia, Azerbaijan, Belarus, the Russian Federation, Georgia, Kazakhstan, Kyrgyzstan, Tajikistan and Turkmenistan, the frequencies 25 kHz and 50 kHz will be used for this purpose under the same conditions. (WRC-12)
- 5.57 The use of the bands 14-19.95 kHz, 20.05-70 kHz and 70-90 kHz (72-84 kHz and 86-90 kHz in Region 1) by the maritime mobile service is limited to coast radiotelegraph stations (A1A and F1B only). Exceptionally, the use of class J2B or J7B emissions is authorized subject to the necessary bandwidth not exceeding that normally used for class A1A or F1B emissions in the band concerned.
- **5.58** *Additional allocation:* in Armenia, Azerbaijan, the Russian Federation, Georgia, Kazakhstan, Kyrgyzstan, Tajikistan and Turkmenistan, the band 67-70 kHz is also allocated to the radionavigation service on a primary basis. (WRC-2000)



- **5.59** Different category of service: in Bangladesh and Pakistan, the allocation of the bands 70-72 kHz and 84-86 kHz to the fixed and maritime mobile services is on a primary basis (see No. **5.33**). (WRC-2000)
- **5.60** In the bands 70-90 kHz (70-86 kHz in Region 1) and 110-130 kHz (112-130 kHz in Region 1), pulsed radionavigation systems may be used on condition that they do not cause harmful interference to other services to which these bands are allocated.
- In Region 2, the establishment and operation of stations in the maritime radionavigation service in the bands 70-90 kHz and 110-130 kHz shall be subject to agreement obtained under No. **9.21** with administrations whose services, operating in accordance with the Table, may be affected. However, stations of the fixed, maritime mobile and radiolocation services shall not cause harmful interference to stations in the maritime radionavigation service established under such agreements.
- **5.62** Administrations which operate stations in the radionavigation service in the band 90-110 kHz are urged to coordinate technical and operating characteristics in such a way as to avoid harmful interference to the services provided by these stations.
- **5.63** (SUP WRC-97)
- 5.64 Only classes A1A or F1B, A2C, A3C, F1C or F3C emissions are authorized for stations of the fixed service in the bands allocated to this service between 90 kHz and 160 kHz (148.5 kHz in Region 1) and for stations of the maritime mobile service in the bands allocated to this service between 110 kHz and 160 kHz (148.5 kHz in Region 1). Exceptionally, class J2B or J7B emissions are also authorized in the bands between 110 kHz and 160 kHz (148.5 kHz in Region 1) for stations of the maritime mobile service.
- **5.65** Different category of service: in Bangladesh, the allocation of the bands 112-117.6 kHz and 126-129 kHz to the fixed and maritime mobile services is on a primary basis (see No. **5.33**). (WRC-2000)
- **5.66** Different category of service: in Germany, the allocation of the band 115-117.6 kHz to the fixed and maritime mobile services is on a primary basis (see No. **5.33**) and to the radionavigation service on a secondary basis (see No. **5.32**).
- **5.67** Additional allocation: in Mongolia, Kyrgyzstan and Turkmenistan, the band 130-148.5 kHz is also allocated to the radionavigation service on a secondary basis. Within and between these countries this service shall have an equal right to operate. (WRC-07)
- **5.67A** Stations in the amateur service using frequencies in the band 135.7-137.8 kHz shall not exceed a maximum radiated power of 1 W (e.i.r.p.) and shall not cause harmful interference to stations of the radionavigation service operating in countries listed in No. **5.67**. (WRC-07)
- 5.67B The use of the band 135.7-137.8 kHz in Algeria, Egypt, Iran (Islamic Republic of), Iraq, Lebanon, Syrian Arab Republic, Sudan, South Sudan and Tunisia is limited to the fixed and maritime mobile services. The amateur service shall not be used in the above-mentioned countries in the band 135.7-137.8 kHz, and this should be taken into account by the countries authorizing such use. (WRC-12)



- **5.68** Alternative allocation: in Congo (Rep. of the), the Dem. Rep. of the Congo and South Africa, the frequency band 160-200 kHz is allocated to the fixed service on a primary basis. (WRC-15)
- **5.69** Additional allocation: in Somalia, the band 200-255 kHz is also allocated to the aeronautical radionavigation service on a primary basis.
- 5.70 Alternative allocation: in Angola, Botswana, Burundi, the Central African Rep., Congo (Rep. of the), Ethiopia, Kenya, Lesotho, Madagascar, Malawi, Mozambique, Namibia, Nigeria, Oman, the Dem. Rep. of the Congo, South Africa, Swaziland, Tanzania, Chad, Zambia and Zimbabwe, the band 200-283.5 kHz is allocated to the aeronautical radionavigation service on a primary basis. (WRC-12)
- **5.71** Alternative allocation: in Tunisia, the band 255-283.5 kHz is allocated to the broadcasting service on a primary basis.
- **5.72** (SUP WRC-12)
- 5.73 The band 285-325 kHz (283.5-325 kHz in Region 1) in the maritime radionavigation service may be used to transmit supplementary navigational information using narrow-band techniques, on condition that no harmful interference is caused to radiobeacon stations operating in the radionavigation service. (WRC-97)
- **5.74** Additional Allocation: in Region 1, the frequency band 285.3-285.7 kHz is also allocated to the maritime radionavigation service (other than radiobeacons) on a primary basis.
- 5.75 Different category of service: in Armenia, Azerbaijan, Belarus, the Russian Federation, Georgia, Moldova, Kyrgyzstan, Tajikistan, Turkmenistan, Ukraine and the Black Sea areas of Romania, the allocation of the band 315-325 kHz to the maritime radionavigation service is on a primary basis under the condition that in the Baltic Sea area, the assignment of frequencies in this band to new stations in the maritime or aeronautical radionavigation services shall be subject to prior consultation between the administrations concerned. (WRC-07)
- 5.76 The frequency 410 kHz is designated for radio direction-finding in the maritime radionavigation service. The other radionavigation services to which the band 405-415 kHz is allocated shall not cause harmful interference to radio direction-finding in the band 406.5-413.5 kHz.
- 5.77 Different category of service: in Australia, China, the French overseas communities of Region 3, Korea (Rep. of), India, Iran (Islamic Republic of), Japan, Pakistan, Papua New Guinea and Sri Lanka, the allocation of the frequency band 415-495 kHz to the aeronautical radionavigation service is on a primary basis. In Armenia, Azerbaijan, Belarus, the Russian Federation, Kazakhstan, Latvia, Uzbekistan and Kyrgyzstan, the allocation of the frequency band 435-495 kHz to the aeronautical radionavigation service is on a primary basis. Administrations in all the aforementioned countries shall take all practical steps necessary to ensure that aeronautical radionavigation stations in the frequency band 435-495 kHz do not cause interference to reception by coast stations of transmissions from ship stations on frequencies designated for ship stations on a worldwide basis. (WRC-12)



- 5.78 Different category of service: in Cuba, the United States of America and Mexico, the allocation of the band 415-435 kHz to the aeronautical radionavigation service is on a primary basis.
- 5.79 The use of the bands 415-495 kHz and 505-526.5 kHz (505-510 kHz in Region 2) by the maritime mobile service is limited to radiotelegraphy.
- **5.79A** When establishing coast stations in the NAVTEX service on the frequencies 490 kHz, 518 kHz and 4 209.5 kHz, administrations are strongly recommended to coordinate the operating characteristics in accordance with the procedures of the International Maritime Organization (IMO) (see Resolution **339** (**Rev.WRC-07**)). (WRC-07)
- **5.80** In Region 2, the use of the band 435-495 kHz by the aeronautical radionavigation service is limited to non-directional beacons not employing voice transmission.
- 5.80A The maximum equivalent isotropically radiated power (e.i.r.p.) of stations in the amateur service using frequencies in the band 472-479 kHz shall not exceed 1 W. Administrations may increase this limit of e.i.r.p. to 5 W in portions of their territory which are at a distance of over 800 km from the borders of Algeria, Saudi Arabia, Azerbaijan, Bahrain, Belarus, China, Comoros, Djibouti, Egypt, United Arab Emirates, the Russian Federation, Iran (Islamic Republic of), Iraq, Jordan, Kazakhstan, Kuwait, Lebanon, Libya, Morocco, Mauritania, Oman, Uzbekistan, Qatar, Syrian Arab Republic, Kyrgyzstan, Somalia, Sudan, Tunisia, Ukraine and Yemen. In this frequency band, stations in the amateur service shall not cause harmful interference to, or claim protection from, stations of the aeronautical radionavigation service. (WRC-12)
- 5.80B The use of the frequency band 472-479 kHz in Algeria, Saudi Arabia, Azerbaijan, Bahrain, Belarus, China, Comoros, Djibouti, Egypt, United Arab Emirates, the Russian Federation, Iraq, Jordan, Kazakhstan, Kuwait, Lebanon, Libya, Mauritania, Oman, Uzbekistan, Qatar, Syrian Arab Republic, Kyrgyzstan, Somalia, Sudan, Tunisia and Yemen is limited to the maritime mobile and aeronautical radionavigation services. The amateur service shall not be used in the above-mentioned countries in this frequency band, and this should be taken into account by the countries authorizing such use. (WRC-12)
- **5.81** (SUP WRC-2000)
- 5.82 In the maritime mobile service, the frequency 490 kHz is to be used exclusively for the transmission by coast stations of navigational and meteorological warnings and urgent information to ships, by means of narrow-band direct-printing telegraphy. The conditions for use of the frequency 490 kHz are prescribed in Articles 31 and 52. In using the frequency band 415-495 kHz for the aeronautical radionavigation service, administrations are requested to ensure that no harmful interference is caused to the frequency 490 kHz. In using the frequency band 472-479 kHz for the amateur service, administrations shall ensure that no harmful interference is caused to the frequency 490 kHz. (WRC-12)
- **5.82A** (SUP WRC-12)
- **5.82B** (SUP WRC-12)
- **5.83** (SUP WRC-07)



- 5.84 The conditions for the use of the frequency 518 kHz by the maritime mobile service are prescribed in Articles 31 and 52. (WRC-07)
- 5.85 Not used.
- **5.86** In Region 2, in the band 525-535 kHz the carrier power of broadcasting stations shall not exceed 1 kW during the day and 250 W at night.
- **5.87** Additional allocation: in Angola, Botswana, Lesotho, Malawi, Mozambique, Namibia, Niger and Swaziland, the band 526.5-535 kHz is also allocated to the mobile service on a secondary basis. (WRC-12)
- **5.87A** Additional allocation: in Uzbekistan, the band 526.5-1 606.5 kHz is also allocated to the radionavigation service on a primary basis. Such use is subject to agreement obtained under No. **9.21** with administrations concerned and limited to ground-based radiobeacons in operation on 27 October 1997 until the end of their lifetime. (WRC-97)
- **5.88** *Additional allocation:* in China, the band 526.5-535 kHz is also allocated to the aeronautical radionavigation service on a secondary basis.
- **5.89** In Region 2, the use of the band 1 605-1 705 kHz by stations of the broadcasting service is subject to the Plan established by the Regional Administrative Radio Conference (Rio de Janeiro, 1988).

The examination of frequency assignments to stations of the fixed and mobile services in the band 1 625-1 705 kHz shall take account of the allotments appearing in the Plan established by the Regional Administrative Radio Conference (Rio de Janeiro, 1988).

- **5.90** In the band 1 605-1 705 kHz, in cases where a broadcasting station of Region 2 is concerned, the service area of the maritime mobile stations in Region 1 shall be limited to that provided by ground-wave propagation.
- **5.91** Additional allocation: in the Philippines and Sri Lanka, the band 1 606.5-1 705 kHz is also allocated to the broadcasting service on a secondary basis. (WRC-97)
- 5.92 Some countries of Region 1 use radiodetermination systems in the bands 1 606.5-1 625 kHz, 1 635-1 800 kHz, 1 850-2 160 kHz, 2 194-2 300 kHz, 2 502-2 850 kHz and 3 500-3 800 kHz, subject to agreement obtained under No. 9.21. The radiated mean power of these stations shall not exceed 50 W.
- 5.93 Additional allocation: in Armenia, Azerbaijan, Belarus, the Russian Federation, Georgia, Hungary, Kazakhstan, Latvia, Lithuania, Mongolia, Nigeria, Uzbekistan, Poland, Kyrgyzstan, Slovakia, Tajikistan, Chad, Turkmenistan and Ukraine, the frequency bands 1 625-1 635 kHz, 1 800-1 810 kHz and 2 160-2 170 kHz are also allocated to the fixed and land mobile services on a primary basis, subject to agreement obtained under No. 9.21. (WRC-15)

5.94 and 5.95 Not used.



- In Germany, Armenia, Austria, Azerbaijan, Belarus, Croatia, Denmark, Estonia, the Russian Federation, Finland, Georgia, Hungary, Ireland, Iceland, Israel, Kazakhstan, Latvia, Liechtenstein, Lithuania, Malta, Moldova, Norway, Uzbekistan, Poland, Kyrgyzstan, Slovakia, the Czech Rep., the United Kingdom, Sweden, Switzerland, Tajikistan, Turkmenistan and Ukraine, administrations may allocate up to 200 kHz to their amateur service in the frequency bands 1 715-1 800 kHz and 1 850-2 000 kHz. However, when allocating the frequency bands within this range to their amateur service, administrations shall, after prior consultation with administrations of neighbouring countries, take such steps as may be necessary to prevent harmful interference from their amateur service to the fixed and mobile services of other countries. The mean power of any amateur station shall not exceed 10 W. (WRC-15)
- 5.97 In Region 3, the Loran system operates either on 1 850 kHz or 1 950 kHz, the bands occupied being 1 825-1 875 kHz and 1 925-1 975 kHz respectively. Other services to which the band 1 800-2 000 kHz is allocated may use any frequency therein on condition that no harmful interference is caused to the Loran system operating on 1 850 kHz or 1 950 kHz.
- 5.98 Alternative allocation: in Armenia, Azerbaijan, Belarus, Belgium, Cameroon, Congo (Rep. of the), Denmark, Egypt, Eritrea, Spain, Ethiopia, the Russian Federation, Georgia, Greece, Italy, Kazakhstan, Lebanon, Lithuania, the Syrian Arab Republic, Kyrgyzstan, Somalia, Tajikistan, Tunisia, Turkmenistan and Turkey, the frequency band 1 810-1 830 kHz is allocated to the fixed and mobile, except aeronautical mobile, services on a primary basis. (WRC-15)
- **5.99** Additional allocation: in Saudi Arabia, Austria, Iraq, Libya, Uzbekistan, Slovakia, Romania, Slovenia, Chad, and Togo, the band 1 810-1 830 kHz is also allocated to the fixed and mobile, except aeronautical mobile, services on a primary basis. (WRC-12)
- 5.100 In Region 1, the authorization to use the band 1 810-1 830 kHz by the amateur service in countries situated totally or partially north of 40° N shall be given only after consultation with the countries mentioned in Nos. 5.98 and 5.99 to define the necessary steps to be taken to prevent harmful interference between amateur stations and stations of other services operating in accordance with Nos. 5.98 and 5.99.
- **5.101** (SUP WRC-12)
- **5.102** Alternative allocation: in Bolivia, Chile, Paraguay and Peru, the frequency band 1 850-2 000 kHz is allocated to the fixed, mobile except aeronautical mobile, radiolocation and radionavigation services on a primary basis. (WRC-15)
- 5.103 In Region 1, in making assignments to stations in the fixed and mobile services in the bands 1 850-2 045 kHz, 2 194-2 498 kHz, 2 502-2 625 kHz and 2 650-2 850 kHz, administrations should bear in mind the special requirements of the maritime mobile service.
- **5.104** In Region 1, the use of the band 2 025-2 045 kHz by the meteorological aids service is limited to oceanographic buoy stations.
- 5.105 In Region 2, except in Greenland, coast stations and ship stations using radiotelephony in the band 2 065-2 107 kHz shall be limited to class J3E emissions and to a peak envelope power not exceeding



1 kW. Preferably, the following carrier frequencies should be used: 2 065.0 kHz, 2 079.0 kHz, 2 082.5 kHz, 2 086.0 kHz, 2 093.0 kHz, 2 096.5 kHz, 2 100.0 kHz and 2 103.5 kHz. In Argentina and Uruguay, the carrier frequencies 2 068.5 kHz and 2 075.5 kHz are also used for this purpose, while the frequencies within the band 2 072-2 075.5 kHz are used as provided in No. **52.165**.

- 5.106 In Regions 2 and 3, provided no harmful interference is caused to the maritime mobile service, the frequencies between 2 065 kHz and 2 107 kHz may be used by stations of the fixed service communicating only within national borders and whose mean power does not exceed 50 W. In notifying the frequencies, the attention of the Bureau should be drawn to these provisions.
- **5.107** *Additional allocation:* in Saudi Arabia, Eritrea, Ethiopia, Iraq, Libya, Somalia and Swaziland, the band 2 160-2 170 kHz is also allocated to the fixed and mobile, except aeronautical mobile (R), services on a primary basis. The mean power of stations in these services shall not exceed 50 W. (WRC-12)
- 5.108 The carrier frequency 2 182 kHz is an international distress and calling frequency for radiotelephony. The conditions for the use of the band 2 173.5-2 190.5 kHz are prescribed in Articles 31 and 52. (WRC-07)
- **5.109** The frequencies 2 187.5 kHz, 4 207.5 kHz, 6 312 kHz, 8 414.5 kHz, 12 577 kHz and 16 804.5 kHz are international distress frequencies for digital selective calling. The conditions for the use of these frequencies are prescribed in Article **31**.
- 5.110 The frequencies 2 174.5 kHz, 4 177.5 kHz, 6 268 kHz, 8 376.5 kHz, 12 520 kHz and 16 695 kHz are international distress frequencies for narrow-band direct-printing telegraphy. The conditions for the use of these frequencies are prescribed in Article 31.
- 5.111 The carrier frequencies 2 182 kHz, 3 023 kHz, 5 680 kHz, 8 364 kHz and the frequencies 121.5 MHz, 156.525 MHz, 156.8 MHz and 243 MHz may also be used, in accordance with the procedures in force for terrestrial radiocommunication services, for search and rescue operations concerning manned space vehicles. The conditions for the use of the frequencies are prescribed in Article 31.

The same applies to the frequencies 10 003 kHz, 14 993 kHz and 19 993 kHz, but in each of these cases emissions must be confined in a band of \square 3 kHz about the frequency. (WRC-07)

- **5.112** Alternative allocation: in Denmark and Sri Lanka, the band 2 194-2 300 kHz is allocated to the fixed and mobile, except aeronautical mobile, services on a primary basis. (WRC-12)
- **5.113** For the conditions for the use of the bands 2 300-2 495 kHz (2 498 kHz in Region 1), 3 200-3 400 kHz, 4 750-4 995 kHz and 5 005-5 060 kHz by the broadcasting service, see Nos. **5.16** to **5.20**, **5.21** and **23.3** to **23.10**.
- **5.114** Alternative allocation: in Denmark and Iraq, the band 2 502-2 625 kHz is allocated to the fixed and mobile, except aeronautical mobile, services on a primary basis. (WRC-12)



- **5.115** The carrier (reference) frequencies 3 023 kHz and 5 680 kHz may also be used, in accordance with Article **31**, by stations of the maritime mobile service engaged in coordinated search and rescue operations. (WRC-07)
- **5.116** Administrations are urged to authorize the use of the band 3 155-3 195 kHz to provide a common worldwide channel for low power wireless hearing aids. Additional channels for these devices may be assigned by administrations in the bands between 3 155 kHz and 3 400 kHz to suit local needs.

It should be noted that frequencies in the range 3 000 kHz to 4 000 kHz are suitable for hearing aid devices which are designed to operate over short distances within the induction field.

- **5.117** Alternative allocation: in Côte d'Ivoire, Denmark, Egypt, Liberia, Sri Lanka and Togo, the band 3 155-3 200 kHz is allocated to the fixed and mobile, except aeronautical mobile, services on a primary basis. (WRC-12)
- **5.118** Additional allocation: in the United States, Mexico, Peru and Uruguay, the band 3 230-3 400 kHz is also allocated to the radiolocation service on a secondary basis. (WRC-03)
- **5.119** Additional allocation: in Peru, the frequency band 3 500-3 750 kHz is also allocated to the fixed and mobile services on a primary basis. (WRC-15)
- **5.120** (SUP WRC-2000)
- **5.121** Not used.
- 5.122 Alternative allocation: in Bolivia, Chile, Ecuador, Paraguay and Peru, the frequency band 3 750-4 000 kHz is allocated to the fixed and mobile, except aeronautical mobile, services on a primary basis. (WRC-15)
- **5.123** *Additional allocation:* in Botswana, Lesotho, Malawi, Mozambique, Namibia, South Africa, Swaziland, Zambia and Zimbabwe, the band 3 900-3 950 kHz is also allocated to the broadcasting service on a primary basis, subject to agreement obtained under No. **9.21**.
- **5.124** (SUP WRC-2000)
- **5.125** Additional allocation: in Greenland, the band 3 950-4 000 kHz is also allocated to the broadcasting service on a primary basis. The power of the broadcasting stations operating in this band shall not exceed that necessary for a national service and shall in no case exceed 5 kW.
- **5.126** In Region 3, the stations of those services to which the band 3 995-4 005 kHz is allocated may transmit standard frequency and time signals.
- 5.127 The use of the band 4 000-4 063 kHz by the maritime mobile service is limited to ship stations using radiotelephony (see No. 52.220 and Appendix 17).



- 5.128 Frequencies in the bands 4 063-4 123 kHz and 4 130-4 438 kHz may be used exceptionally by stations in the fixed service, communicating only within the boundary of the country in which they are located, with a mean power not exceeding 50 W, on condition that harmful interference is not caused to the maritime mobile service. In addition, in Afghanistan, Argentina, Armenia, Azerbaijan, Belarus, Botswana, Burkina Faso, the Central African Rep., China, the Russian Federation, Georgia, India, Kazakhstan, Mali, Niger, Pakistan, Kyrgyzstan, Tajikistan, Chad, Turkmenistan and Ukraine, in the bands 4 063-4 123 kHz, 4 130-4 133 kHz and 4 408-4 438 kHz, stations in the fixed service, with a mean power not exceeding 1 kW, can be operated on condition that they are situated at least 600 km from the coast and that harmful interference is not caused to the maritime mobile service. (WRC-12)
- **5.129** (SUP WRC-07)
- **5.130** The conditions for the use of the carrier frequencies 4 125 kHz and 6 215 kHz are prescribed in Articles **31** and **52**. (WRC-07)
- **5.131** The frequency 4 209.5 kHz is used exclusively for the transmission by coast stations of meteorological and navigational warnings and urgent information to ships by means of narrow-band direct-printing techniques. (WRC-97)
- 5.132 The frequencies 4 210 kHz, 6 314 kHz, 8 416.5 kHz, 12 579 kHz, 16 806.5 kHz, 19 680.5 kHz, 22 376 kHz and 26 100.5 kHz are the international frequencies for the transmission of maritime safety information (MSI) (see Appendix 17).
- 5.132A Stations in the radiolocation service shall not cause harmful interference to, or claim protection from, stations operating in the fixed or mobile services. Applications of the radiolocation service are limited to oceanographic radars operating in accordance with Resolution 612 (Rev.WRC-12). (WRC-12)
- **5.132B** Alternative allocation: in Armenia, Belarus, Moldova, Uzbekistan and Kyrgyzstan, the frequency band 4 438-4 488 kHz is allocated to the fixed and mobile, except aeronautical mobile (R), services on a primary basis. (WRC-15)
- **5.133** *Different category of service:* in Armenia, Azerbaijan, Belarus, the Russian Federation, Georgia, Kazakhstan, Latvia, Lithuania, Niger, Uzbekistan, Kyrgyzstan, Tajikistan, Turkmenistan and Ukraine, the allocation of the band 5 130-5 250 kHz to the mobile, except aeronautical mobile, service is on a primary basis (see No. **5.33**). (WRC-12)
- **5.133A** Alternative allocation: in Armenia, Belarus, Moldova, Uzbekistan and Kyrgyzstan, the frequency bands 5 250-5 275 kHz and 26 200-26 350 kHz are allocated to the fixed and mobile, except aeronautical mobile, services on a primary basis. (WRC-15)
- 5.133B Stations in the amateur service using the frequency band 5 351.5-5 366.5 kHz shall not exceed a maximum radiated power of 15 W (e.i.r.p.). However, in Region 2 in Mexico, stations in the amateur service using the frequency band 5 351.5-5 366.5 kHz shall not exceed a maximum radiated power of 20 W (e.i.r.p.). In the following Region 2 countries: Antigua and Barbuda, Argentina, Bahamas, Barbados, Belize, Bolivia, Brazil, Chile, Colombia, Costa Rica, Cuba, Dominican Republic, Dominica, El Salvador, Ecuador,



Grenada, Guatemala, Guyana, Haiti, Honduras, Jamaica, Nicaragua, Panama, Paraguay, Peru, Saint Lucia, Saint Kitts and Nevis, Saint Vincent and the Grenadines, Suriname, Trinidad and Tobago, Uruguay, Venezuela, as well as the overseas territories of the Netherlands in Region 2, stations in the amateur service using the frequency band 5 351.5-5 366.5 kHz shall not exceed a maximum radiated power of 25 W (e.i.r.p.). (WRC-15)

5.134 The use of the bands 5 900-5 950 kHz, 7 300-7 350 kHz, 9 400-9 500 kHz, 11 600-11 650 kHz, 12 050-12 100 kHz, 13 570-13 600 kHz, 13 800-13 870 kHz, 15 600-15 800 kHz, 17 480-17 550 kHz and 18 900-19 020 kHz by the broadcasting service is subject to the application of the procedure of Article 12. Administrations are encouraged to use these bands to facilitate the introduction of digitally modulated emissions in accordance with the provisions of Resolution 517 (Rev.WRC-07)^{i*}. (WRC-07)

5.135 (SUP - WRC-97)

5.136 Additional allocation: frequencies in the band 5 900-5 950 kHz may be used by stations in the following services, communicating only within the boundary of the country in which they are located: fixed service (in all three Regions), land mobile service (in Region 1), mobile except aeronautical mobile (R) service (in Regions 2 and 3), on condition that harmful interference is not caused to the broadcasting service. When using frequencies for these services, administrations are urged to use the minimum power required and to take account of the seasonal use of frequencies by the broadcasting service published in accordance with the Radio Regulations. (WRC-07)

5.137 On condition that harmful interference is not caused to the maritime mobile service, the bands 6 200-6 213.5 kHz and 6 220.5-6 525 kHz may be used exceptionally by stations in the fixed service, communicating only within the boundary of the country in which they are located, with a mean power not exceeding 50 W. At the time of notification of these frequencies, the attention of the Bureau will be drawn to the above conditions.

5.138 The following bands:

6 765-6 795 kHz	(centre frequency 6 780 kHz),
433.05-434.79 MHz	(centre frequency 433.92 MHz) in Region 1 except in the countries mentioned in No. 5.280 ,
61-61.5 GHz	(centre frequency 61.25 GHz),
122-123 GHz	(centre frequency 122.5 GHz), and
244-246 GHz	(centre frequency 245 GHz)

are designated for industrial, scientific and medical (ISM) applications. The use of these frequency bands for ISM applications shall be subject to special authorization by the administration concerned, in agreement with other administrations whose radiocommunication services might be affected. In applying this provision, administrations shall have due regard to the latest relevant ITU-R Recommendations.



5.138A (SUP - WRC-12)

5.139 (SUP - WRC-12)

- **5.140** Additional allocation: in Angola, Iraq, Somalia and Togo, the frequency band 7 000-7 050 kHz is also allocated to the fixed service on a primary basis. (WRC-15)
- **5.141** *Alternative allocation:* in Egypt, Eritrea, Ethiopia, Guinea, Libya, Madagascar and Niger, the band 7 000-7 050 kHz is allocated to the fixed service on a primary basis. (WRC-12)
- 5.141A Additional allocation: in Uzbekistan and Kyrgyzstan, the bands 7 000-7 100 kHz and 7 100-7 200 kHz are also allocated to the fixed and land mobile services on a secondary basis. (WRC-03)
- **5.141B** *Additional allocation:* in Algeria, Saudi Arabia, Australia, Bahrain, Botswana, Brunei Darussalam, China, Comoros, Korea (Rep. of), Diego Garcia, Djibouti, Egypt, United Arab Emirates, Eritrea, Guinea, Indonesia, Iran (Islamic Republic of), Japan, Jordan, **Kuwait**, Libya, Mali, Morocco, Mauritania, Niger, New Zealand, Oman, Papua New Guinea, Qatar, the Syrian Arab Republic, Singapore, Sudan, South Sudan, Tunisia, Viet Nam and Yemen, the frequency band 7 100-7 200 kHz is also allocated to the fixed and the mobile, except aeronautical mobile (R), services on a primary basis. (WRC-15)

5.141C (SUP - WRC-12)

- 5.142 The use of the band 7 200-7 300 kHz in Region 2 by the amateur service shall not impose constraints on the broadcasting service intended for use within Region 1 and Region 3. (WRC-12)
- 5.143 Additional allocation: frequencies in the band 7 300-7 350 kHz may be used by stations in the fixed service and in the land mobile service, communicating only within the boundary of the country in which they are located, on condition that harmful interference is not caused to the broadcasting service. When using frequencies for these services, administrations are urged to use the minimum power required and to take account of the seasonal use of frequencies by the broadcasting service published in accordance with the Radio Regulations. (WRC-07)
- 5.143A In Region 3, frequencies in the band 7 350-7 450 kHz may be used by stations in the fixed service on a primary basis and land mobile service on a secondary basis, communicating only within the boundary of the country in which they are located, on condition that harmful interference is not caused to the broadcasting service. When using frequencies for these services, administrations are urged to use the minimum power required and to take account of the seasonal use of frequencies by the broadcasting service published in accordance with the Radio Regulations. (WRC-12)
- 5.143B In Region 1, frequencies in the band 7 350-7 450 kHz may be used by stations in the fixed and land mobile services communicating only within the boundary of the country in which they are located on condition that harmful interference is not caused to the broadcasting service. The total radiated power of each station shall not exceed 24 dBW. (WRC-12)



5.143C *Additional allocation:* in Algeria, Saudi Arabia, Bahrain, Comoros, Djibouti, Egypt, United Arab Emirates, Iran (Islamic Republic of), Jordan, **Kuwait**, Libya, Morocco, Mauritania, Niger, Oman, Qatar, the Syrian Arab Republic, Sudan, South Sudan, Tunisia and Yemen, the bands 7 350-7 400 kHz and 7 400-7 450 kHz are also allocated to the fixed service on a primary basis. (WRC-12)

5.143D In Region 2, frequencies in the band 7 350-7 400 kHz may be used by stations in the fixed service and in the land mobile service, communicating only within the boundary of the country in which they are located, on condition that harmful interference is not caused to the broadcasting service. When using frequencies for these services, administrations are urged to use the minimum power required and to take account of the seasonal use of frequencies by the broadcasting service published in accordance with the Radio Regulations. (WRC-12)

5.143E (SUP - WRC-12)

5.144 In Region 3, the stations of those services to which the band 7 995-8 005 kHz is allocated may transmit standard frequency and time signals.

5.145 The conditions for the use of the carrier frequencies 8 291 kHz, 12 290 kHz and 16 420 kHz are prescribed in Articles 31 and 52. (WRC-07)

5.145A Stations in the radiolocation service shall not cause harmful interference to, or claim protection from, stations operating in the fixed service. Applications of the radiolocation service are limited to oceanographic radars operating in accordance with Resolution **612** (Rev.WRC-12). (WRC-12)

5.145B Alternative allocation: in Armenia, Belarus, Moldova, Uzbekistan and Kyrgyzstan, the frequency bands 9 305-9 355 kHz and 16 100-16 200 kHz are allocated to the fixed service on a primary basis. (WRC-15)

Additional allocation: frequencies in the bands 9 400-9 500 kHz, 11 600-11 650 kHz, 12 050-12 100 kHz, 15 600-15 800 kHz, 17 480-17 550 kHz and 18 900-19 020 kHz may be used by stations in the fixed service, communicating only within the boundary of the country in which they are located, on condition that harmful interference is not caused to the broadcasting service. When using frequencies in the fixed service, administrations are urged to use the minimum power required and to take account of the seasonal use of frequencies by the broadcasting service published in accordance with the Radio Regulations. (WRC-07)

5.147 On condition that harmful interference is not caused to the broadcasting service, frequencies in the bands 9 775-9 900 kHz, 11 650-11 700 kHz and 11 975-12 050 kHz may be used by stations in the fixed service communicating only within the boundary of the country in which they are located, each station using a total radiated power not exceeding 24 dBW.

5.148 (SUP - WRC-97)



5.149 In making assignments to stations of other services to which the bands:

13 360-13 410 kHz,	4 950-4 990 MHz,	102-109.5 GHz,
25 550-25 670 kHz,	4 990-5 000 MHz,	111.8-114.25 GHz,
37.5-38.25 MHz,	6 650-6 675.2 MHz,	128.33-128.59 GHz,
73-74.6 MHz in Regions 1 and 3,	10.6-10.68 GHz,	129.23-129.49 GHz,
150.05-153 MHz in Region 1,	14.47-14.5 GHz,	130-134 GHz,
322-328.6 MHz,	22.01-22.21 GHz,	136-148.5 GHz,
406.1-410 MHz,	22.21-22.5 GHz,	151.5-158.5 GHz,
608-614 MHz in Regions 1 and 3,	22.81-22.86 GHz,	168.59-168.93 GHz,
1 330-1 400 MHz,	23.07-23.12 GHz,	171.11-171.45 GHz,
1 610.6-1 613.8 MHz,	31.2-31.3 GHz,	172.31-172.65 GHz,
1 660-1 670 MHz,	31.5-31.8 GHz in Regions 1 and 3,	173.52-173.85 GHz,
1 718.8-1 722.2 MHz,	36.43-36.5 GHz,	195.75-196.15 GHz,
2 655-2 690 MHz,	42.5-43.5 GHz,	209-226 GHz,
3 260-3 267 MHz,	48.94-49.04 GHz,	241-250 GHz,
3 332-3 339 MHz,	76-86 GHz,	252-275 GHz
3 345.8-3 352.5 MHz,	92-94 GHz,	
4 825-4 835 MHz,	94.1-100 GHz,	

are allocated, administrations are urged to take all practicable steps to protect the radio astronomy service from harmful interference. Emissions from spaceborne or airborne stations can be particularly serious sources of interference to the radio astronomy service (see Nos. **4.5** and **4.6** and Article **29**). (WRC-07)

5.149A Alternative allocation: in Armenia, Belarus, Moldova, Uzbekistan and Kyrgyzstan, the frequency band 13 450-13 550 kHz is allocated to the fixed service on a primary basis and to the mobile, except aeronautical mobile (R), service on a secondary basis. (WRC-15)

5.150 The following bands:



13 553-13 567 kHz (centre frequency 13 560 kHz),

26 957-27 283 kHz (centre frequency 27 120 kHz),

40.66-40.70 MHz (centre frequency 40.68 MHz),

902-928 MHz in Region 2 (centre frequency 915 MHz),

2 400-2 500 MHz (centre frequency 2 450 MHz),

5 725-5 875 MHz (centre frequency 5 800 MHz), and

24-24.25 GHz (centre frequency 24.125 GHz)

are also designated for industrial, scientific and medical (ISM) applications. Radiocommunication services operating within these bands must accept harmful interference which may be caused by these applications. ISM equipment operating in these bands is subject to the provisions of No. **15.13**.

- 5.151 Additional allocation: frequencies in the bands 13 570-13 600 kHz and 13 800-13 870 kHz may be used by stations in the fixed service and in the mobile except aeronautical mobile (R) service, communicating only within the boundary of the country in which they are located, on the condition that harmful interference is not caused to the broadcasting service. When using frequencies in these services, administrations are urged to use the minimum power required and to take account of the seasonal use of frequencies by the broadcasting service published in accordance with the Radio Regulations. (WRC-07)
- **5.152** Additional allocation: in Armenia, Azerbaijan, China, Côte d'Ivoire, the Russian Federation, Georgia, Iran (Islamic Republic of), Kazakhstan, Uzbekistan, Kyrgyzstan, Tajikistan, Turkmenistan and Ukraine, the band 14 250-14 350 kHz is also allocated to the fixed service on a primary basis. Stations of the fixed service shall not use a radiated power exceeding 24 dBW. (WRC-03)
- **5.153** In Region 3, the stations of those services to which the band 15 995-16 005 kHz is allocated may transmit standard frequency and time signals.
- **5.154** Additional allocation: in Armenia, Azerbaijan, the Russian Federation, Georgia, Kazakhstan, Kyrgyzstan, Tajikistan, Turkmenistan and Ukraine, the band 18 068-18 168 kHz is also allocated to the fixed service on a primary basis for use within their boundaries, with a peak envelope power not exceeding 1 kW. (WRC-03)
- **5.155** Additional allocation: in Armenia, Azerbaijan, Belarus, the Russian Federation, Georgia, Kazakhstan, Moldova, Mongolia, Uzbekistan, Kyrgyzstan, Slovakia, Tajikistan, Turkmenistan and Ukraine, the band 21 850-21 870 kHz is also allocated to the aeronautical mobile (R) service on a primary basis. (WRC-07)
- **5.155A** In Armenia, Azerbaijan, Belarus, the Russian Federation, Georgia, Kazakhstan, Moldova, Mongolia, Uzbekistan, Kyrgyzstan, Slovakia, Tajikistan, Turkmenistan and Ukraine, the use of the band



- 21 850-21 870 kHz by the fixed service is limited to provision of services related to aircraft flight safety. (WRC-07)
- **5.155B** The band 21 870-21 924 kHz is used by the fixed service for provision of services related to aircraft flight safety.
- **5.156** Additional allocation: in Nigeria, the band 22 720-23 200 kHz is also allocated to the meteorological aids service (radiosondes) on a primary basis.
- **5.156A** The use of the band 23 200-23 350 kHz by the fixed service is limited to provision of services related to aircraft flight safety.
- **5.157** The use of the band 23 350-24 000 kHz by the maritime mobile service is limited to inter-ship radiotelegraphy.
- **5.158** Alternative allocation: in Armenia, Belarus, Moldova, Uzbekistan and Kyrgyzstan, the frequency band 24 450-24 600 kHz is allocated to the fixed and land mobile services on a primary basis. (WRC-15)
- **5.159** Alternative allocation: in Armenia, Belarus, Moldova, Uzbekistan and Kyrgyzstan, the frequency band 39-39.5 MHz is allocated to the fixed and mobile services on a primary basis. (WRC-15)
- **5.160** *Additional allocation:* in Botswana, Burundi, Dem. Rep. of the Congo and Rwanda, the band 41-44 MHz is also allocated to the aeronautical radionavigation service on a primary basis. (WRC-12)
- **5.161** *Additional allocation:* in Iran (Islamic Republic of) and Japan, the band 41-44 MHz is also allocated to the radiolocation service on a secondary basis.
- **5.161A** Additional allocation: in Korea (Rep. of) and the United States, the frequency bands 41.015-41.665 MHz and 43.35-44 MHz are also allocated to the radiolocation service on a primary basis. Stations in the radiolocation service shall not cause harmful interference to, or claim protection from, stations operating in the fixed or mobile services. Applications of the radiolocation service are limited to oceanographic radars operating in accordance with Resolution **612** (**Rev.WRC-12**). (WRC-12)
- **5.161B** *Alternative allocation:* in Albania, Germany, Armenia, Austria, Belarus, Belgium, Bosnia and Herzegovina, Cyprus, Vatican, Croatia, Denmark, Spain, Estonia, Finland, France, Greece, Hungary, Ireland, Iceland, Italy, Latvia, The Former Yugoslav Rep. of Macedonia, Liechtenstein, Lithuania, Luxembourg, Malta, Moldova, Monaco, Montenegro, Norway, Uzbekistan, Netherlands, Portugal, Kyrgyzstan, Slovakia, Czech Rep., Romania, United Kingdom, San Marino, Slovenia, Sweden, Switzerland, Turkey and Ukraine, the frequency band 42-42.5 MHz is allocated to the fixed and mobile services on a primary basis. (WRC-15)
- **5.162** Additional allocation: in Australia, the band 44-47 MHz is also allocated to the broadcasting service on a primary basis. (WRC-12)



5.162A *Additional allocation:* in Germany, Austria, Belgium, Bosnia and Herzegovina, China, Vatican, Denmark, Spain, Estonia, the Russian Federation, Finland, France, Ireland, Iceland, Italy, Latvia, The Former Yugoslav Republic of Macedonia, Liechtenstein, Lithuania, Luxembourg, Monaco, Montenegro, Norway, the Netherlands, Poland, Portugal, the Czech Rep., the United Kingdom, Serbia, Slovenia, Sweden and Switzerland the band 46-68 MHz is also allocated to the radiolocation service on a secondary basis. This use is limited to the operation of wind profiler radars in accordance with Resolution **217** (WRC-97). (WRC-12)

5.163 Additional allocation: in Armenia, Belarus, the Russian Federation, Georgia, Hungary, Kazakhstan, Latvia, Moldova, Uzbekistan, Kyrgyzstan, Tajikistan, Turkmenistan and Ukraine, the bands 47-48.5 MHz and 56.5-58 MHz are also allocated to the fixed and land mobile services on a secondary basis. (WRC-12)

5.164 Additional allocation: in Albania, Algeria, Germany, Austria, Belgium, Bosnia and Herzegovina, Botswana, Bulgaria, Côte d'Ivoire, Croatia, Denmark, Spain, Estonia, Finland, France, Gabon, Greece, Ireland, Israel, Italy, Jordan, Lebanon, Libya, Liechtenstein, Lithuania, Luxembourg, Madagascar, Mali, Malta, Morocco, Mauritania, Monaco, Montenegro, Nigeria, Norway, the Netherlands, Poland, Syrian Arab Republic, Slovakia, Czech Rep., Romania, the United Kingdom, Serbia, Slovenia, Sweden, Switzerland, Swaziland, Chad, Togo, Tunisia and Turkey, the frequency band 47-68 MHz, in South Africa the frequency band 47-50 MHz, and in Latvia the frequency band 48.5-56.5 MHz, are also allocated to the land mobile service on a primary basis. However, stations of the land mobile service in the countries mentioned in connection with each frequency band referred to in this footnote shall not cause harmful interference to, or claim protection from, existing or planned broadcasting stations of countries other than those mentioned in connection with the frequency band. (WRC-15)

5.165 *Additional allocation:* in Angola, Cameroon, Congo (Rep. of the), Madagascar, Mozambique, Niger, Somalia, Sudan, South Sudan, Tanzania and Chad, the band 47-68 MHz is also allocated to the fixed and mobile, except aeronautical mobile, services on a primary basis. (WRC-12)

5.166 (SUP - WRC-15)

5.167 Alternative allocation: in Bangladesh, Brunei Darussalam, India, Iran (Islamic Republic of), Pakistan and Singapore, the frequency band 50-54 MHz is allocated to the fixed, mobile and broadcasting services on a primary basis. (WRC-15)

5.167A Additional allocation: in Indonesia and Thailand, the frequency band 50-54 MHz is also allocated to the fixed, mobile and broadcasting services on a primary basis. (WRC-15)

5.168 Additional allocation: in Australia, China and the Dem. People's Rep. of Korea, the band 50-54 MHz is also allocated to the broadcasting service on a primary basis.

5.169 Alternative allocation: in Botswana, Lesotho, Malawi, Namibia, the Dem. Rep. of the Congo, Rwanda, South Africa, Swaziland, Zambia and Zimbabwe, the band 50-54 MHz is allocated to the amateur



service on a primary basis. In Senegal, the band 50-51 MHz is allocated to the amateur service on a primary basis. (WRC-12)

- **5.170** Additional allocation: in New Zealand, the frequency band 51-54 MHz is also allocated to the fixed and mobile services on a primary basis. (WRC-15)
- **5.171** *Additional allocation:* in Botswana, Lesotho, Malawi, Mali, Namibia, Dem. Rep. of the Congo, Rwanda, South Africa, Swaziland, Zambia and Zimbabwe, the band 54-68 MHz is also allocated to the fixed and mobile, except aeronautical mobile, services on a primary basis. (WRC-12)
- **5.172** Different category of service: in the French overseas departments and communities in Region 2 and Guyana, the allocation of the frequency band 54-68 MHz to the fixed and mobile services is on a primary basis (see No. **5.33**). (WRC-15)
- **5.173** Different category of service: in the French overseas departments and communities in Region 2 and Guyana, the allocation of the frequency band 68-72 MHz to the fixed and mobile services is on a primary basis (see No. **5.33**). (WRC-15)
- **5.174** (SUP WRC-07)
- **5.175** Alternative allocation: in Armenia, Azerbaijan, Belarus, the Russian Federation, Georgia, Kazakhstan, Moldova, Uzbekistan, Kyrgyzstan, Tajikistan, Turkmenistan and Ukraine, the bands 68-73 MHz and 76-87.5 MHz are allocated to the broadcasting service on a primary basis. In Latvia and Lithuania, the bands 68-73 MHz and 76-87.5 MHz are allocated to the broadcasting and mobile, except aeronautical mobile, services on a primary basis. The services to which these bands are allocated in other countries and the broadcasting service in the countries listed above are subject to agreements with the neighbouring countries concerned. (WRC-07)
- **5.176** Additional allocation: in Australia, China, Korea (Rep. of), the Philippines, the Dem. People's Rep. of Korea and Samoa, the band 68-74 MHz is also allocated to the broadcasting service on a primary basis. (WRC-07)
- **5.177** Additional allocation: in Armenia, Azerbaijan, Belarus, the Russian Federation, Georgia, Kazakhstan, Uzbekistan, Kyrgyzstan, Tajikistan, Turkmenistan and Ukraine, the band 73-74 MHz is also allocated to the broadcasting service on a primary basis, subject to agreement obtained under No. **9.21**. (WRC-07)
- **5.178** Additional allocation: in Colombia, Cuba, El Salvador, Guatemala, Guyana, Honduras and Nicaragua, the band 73-74.6 MHz is also allocated to the fixed and mobile services on a secondary basis. (WRC-12)
- **5.179** Additional allocation: in Armenia, Azerbaijan, Belarus, China, the Russian Federation, Georgia, Kazakhstan, Lithuania, Mongolia, Kyrgyzstan, Tajikistan, Turkmenistan and Ukraine, the bands 74.6-74.8 MHz and 75.2-75.4 MHz are also allocated to the aeronautical radionavigation service, on a primary basis, for ground-based transmitters only. (WRC-12)



5.180 The frequency 75 MHz is assigned to marker beacons. Administrations shall refrain from assigning frequencies close to the limits of the guardband to stations of other services which, because of their power or geographical position, might cause harmful interference or otherwise place a constraint on marker beacons.

Every effort should be made to improve further the characteristics of airborne receivers and to limit the power of transmitting stations close to the limits 74.8 MHz and 75.2 MHz.

- 5.181 Additional allocation: in Egypt, Israel and the Syrian Arab Republic, the band 74.8-75.2 MHz is also allocated to the mobile service on a secondary basis, subject to agreement obtained under No. 9.21. In order to ensure that harmful interference is not caused to stations of the aeronautical radionavigation service, stations of the mobile service shall not be introduced in the band until it is no longer required for the aeronautical radionavigation service by any administration which may be identified in the application of the procedure invoked under No. 9.21. (WRC-03)
- **5.182** *Additional allocation:* in Western Samoa, the band 75.4-87 MHz is also allocated to the broadcasting service on a primary basis.
- **5.183** *Additional allocation:* in China, Korea (Rep. of), Japan, the Philippines and the Dem. People's Rep. of Korea, the band 76-87 MHz is also allocated to the broadcasting service on a primary basis.
- **5.184** (SUP WRC-07)
- 5.185 Different category of service: in the United States, the French overseas departments and communities in Region 2, Guyana and Paraguay, the allocation of the frequency band 76-88 MHz to the fixed and mobile services is on a primary basis (see No. 5.33). (WRC-15)
- **5.186** (SUP WRC-97)
- **5.187** Alternative allocation: in Albania, the band 81-87.5 MHz is allocated to the broadcasting service on a primary basis and used in accordance with the decisions contained in the Final Acts of the Special Regional Conference (Geneva, 1960).
- **5.188** Additional allocation: in Australia, the band 85-87 MHz is also allocated to the broadcasting service on a primary basis. The introduction of the broadcasting service in Australia is subject to special agreements between the administrations concerned.
- **5.189** Not used.
- **5.190** Additional allocation: in Monaco, the band 87.5-88 MHz is also allocated to the land mobile service on a primary basis, subject to agreement obtained under No. **9.21**. (WRC-97)
- **5.191** Not used.
- **5.192** Additional allocation: in China and Korea (Rep. of), the band 100-108 MHz is also allocated to the fixed and mobile services on a primary basis. (WRC-97)



5.193 Not used.

5.194 Additional allocation: in Azerbaijan, Kyrgyzstan, Somalia and Turkmenistan, the band 104-108 MHz is also allocated to the mobile, except aeronautical mobile (R), service on a secondary basis. (WRC-07)

5.195 and 5.196 Not used.

Additional allocation: in the Syrian Arab Republic, the band 108-111.975 MHz is also allocated to the mobile service on a secondary basis, subject to agreement obtained under No. 9.21. In order to ensure that harmful interference is not caused to stations of the aeronautical radionavigation service, stations of the mobile service shall not be introduced in the band until it is no longer required for the aeronautical radionavigation service by any administration which may be identified in the application of the procedures invoked under No. 9.21. (WRC-12)

5.197A Additional allocation: the band 108-117.975 MHz is also allocated on a primary basis to the aeronautical mobile (R) service, limited to systems operating in accordance with recognized international aeronautical standards. Such use shall be in accordance with Resolution **413** (**Rev.WRC-07**)*. The use of the band 108-112 MHz by the aeronautical mobile (R) service shall be limited to systems composed of ground-based transmitters and associated receivers that provide navigational information in support of air navigation functions in accordance with recognized international aeronautical standards. (WRC-07)

5.198 (SUP - WRC-07)

5.199 (SUP - WRC-07)

5.200 In the band 117.975-137 MHz, the frequency 121.5 MHz is the aeronautical emergency frequency and, where required, the frequency 123.1 MHz is the aeronautical frequency auxiliary to 121.5 MHz. Mobile stations of the maritime mobile service may communicate on these frequencies under the conditions laid down in Article 31 for distress and safety purposes with stations of the aeronautical mobile service. (WRC-07)

5.201 Additional allocation: in Armenia, Azerbaijan, Belarus, Bulgaria, Estonia, the Russian Federation, Georgia, Hungary, Iran (Islamic Republic of), Iraq (Republic of), Japan, Kazakhstan, Moldova, Mongolia, Mozambique, Uzbekistan, Papua New Guinea, Poland, Kyrgyzstan, Romania, Tajikistan, Turkmenistan and Ukraine, the frequency band 132-136 MHz is also allocated to the aeronautical mobile (OR) service on a primary basis. In assigning frequencies to stations of the aeronautical mobile (OR) service, the administration shall take account of the frequencies assigned to stations in the aeronautical mobile (R) service. (WRC-15)

5.202 Additional allocation: in Saudi Arabia, Armenia, Azerbaijan, Belarus, Bulgaria, the United Arab Emirates, the Russian Federation, Georgia, Iran (Islamic Republic of), Jordan, Oman, Uzbekistan, Poland, the Syrian Arab Republic, Kyrgyzstan, Romania, Tajikistan, Turkmenistan and Ukraine, the frequency band 136-137 MHz is also allocated to the aeronautical mobile (OR) service on a primary basis.



In assigning frequencies to stations of the aeronautical mobile (OR) service, the administration shall take account of the frequencies assigned to stations in the aeronautical mobile (R) service. (WRC-15)

5.203 (SUP - WRC-07)

5.203A (SUP - WRC-07)

5.203B (SUP - WRC-07)

Different category of service: in Afghanistan, Saudi Arabia, Bahrain, Bangladesh, Brunei Darussalam, China, Cuba, the United Arab Emirates, India, Indonesia, Iran (Islamic Republic of), Iraq, **Kuwait**, Montenegro, Oman, Pakistan, the Philippines, Qatar, Serbia, Singapore, Thailand and Yemen, the band 137-138 MHz is allocated to the fixed and mobile, except aeronautical mobile (R), services on a primary basis (see No. **5.33**). (WRC-07)

5.205 Different category of service: in Israel and Jordan, the allocation of the band 137-138 MHz to the fixed and mobile, except aeronautical mobile, services is on a primary basis (see No. **5.33**).

5.206 Different category of service: in Armenia, Azerbaijan, Belarus, Bulgaria, Egypt, the Russian Federation, Finland, France, Georgia, Greece, Kazakhstan, Lebanon, Moldova, Mongolia, Uzbekistan, Poland, Kyrgyzstan, the Syrian Arab Republic, Slovakia, the Czech Rep., Romania, Tajikistan, Turkmenistan and Ukraine, the allocation of the band 137-138 MHz to the aeronautical mobile (OR) service is on a primary basis (see No. 5.33). (WRC-2000)

5.207 Additional allocation: in Australia, the band 137-144 MHz is also allocated to the broadcasting service on a primary basis until that service can be accommodated within regional broadcasting allocations.

5.208 The use of the band 137-138 MHz by the mobile-satellite service is subject to coordination under No. **9.11A**. (WRC-97)

5.208A In making assignments to space stations in the mobile-satellite service in the bands 137-138 MHz, 387-390 MHz and 400.15-401 MHz, administrations shall take all practicable steps to protect the radio astronomy service in the bands 150.05-153 MHz, 322-328.6 MHz, 406.1-410 MHz and 608-614 MHz from harmful interference from unwanted emissions. The threshold levels of interference detrimental to the radio astronomy service are shown in the relevant ITU-R Recommendation. (WRC-07)

5.208B* In the frequency bands:

137-138 MHz,

387-390 MHz,

400.15-401 MHz,

1 452-1 492 MHz,

1 525-1 610 MHz,

1 613.8-1 626.5 MHz,



2 655-2 690 MHz, 21.4-22 GHz,

Resolution 739 (Rev.WRC-15) applies. (WRC-15)

- 5.209 The use of the bands 137-138 MHz, 148-150.05 MHz, 399.9-400.05 MHz, 400.15-401 MHz, 454-456 MHz and 459-460 MHz by the mobile-satellite service is limited to non-geostationary-satellite systems. (WRC-97)
- 5.210 Additional allocation: in Italy, the Czech Rep. and the United Kingdom, the bands 138-143.6 MHz and 143.65-144 MHz are also allocated to the space research service (space-to-Earth) on a secondary basis. (WRC-07)
- 5.211 Additional allocation: in Germany, Saudi Arabia, Austria, Bahrain, Belgium, Denmark, the United Arab Emirates, Spain, Finland, Greece, Guinea, Ireland, Israel, Kenya, Kuwait, The Former Yugoslav Republic of Macedonia, Lebanon, Liechtenstein, Luxembourg, Mali, Malta, Montenegro, Norway, the Netherlands, Qatar, Slovakia, the United Kingdom, Serbia, Slovenia, Somalia, Sweden, Switzerland, Tanzania, Tunisia and Turkey, the frequency band 138-144 MHz is also allocated to the maritime mobile and land mobile services on a primary basis. (WRC-15)
- 5.212 Alternative allocation: in Angola, Botswana, Cameroon, the Central African Rep., Congo (Rep. of the), Gabon, Gambia, Ghana, Guinea, Iraq, Jordan, Lesotho, Liberia, Libya, Malawi, Mozambique, Namibia, Niger, Oman, Uganda, Syrian Arab Republic, the Dem. Rep. of the Congo, Rwanda, Sierra Leone, South Africa, Swaziland, Chad, Togo, Zambia and Zimbabwe, the band 138-144 MHz is allocated to the fixed and mobile services on a primary basis. (WRC-12)
- **5.213** Additional allocation: in China, the band 138-144 MHz is also allocated to the radiolocation service on a primary basis.
- **5.214** *Additional allocation:* in Eritrea, Ethiopia, Kenya, The Former Yugoslav Republic of Macedonia, Montenegro, Serbia, Somalia, Sudan, South Sudan and Tanzania, the band 138-144 MHz is also allocated to the fixed service on a primary basis. (WRC-12)
- **5.215** Not used.
- **5.216** Additional allocation: in China, the band 144-146 MHz is also allocated to the aeronautical mobile (OR) service on a secondary basis.
- **5.217** *Alternative allocation:* in Afghanistan, Bangladesh, Cuba, Guyana and India, the band 146-148 MHz is allocated to the fixed and mobile services on a primary basis.
- **5.218** Additional allocation: the band 148-149.9 MHz is also allocated to the space operation service (Earth-to-space) on a primary basis, subject to agreement obtained under No. **9.21**. The bandwidth of any individual transmission shall not exceed \square 25 kHz.



5.219 The use of the band 148-149.9 MHz by the mobile-satellite service is subject to coordination under No. **9.11A**. The mobile-satellite service shall not constrain the development and use of the fixed, mobile and space operation services in the band 148-149.9 MHz.

5.220 The use of the frequency bands 149.9-150.05 MHz and 399.9-400.05 MHz by the mobile-satellite service is subject to coordination under No. 9.11A. (WRC-15)

5.221 Stations of the mobile-satellite service in the frequency band 148-149.9 MHz shall not cause harmful interference to, or claim protection from, stations of the fixed or mobile services operating in accordance with the Table of Frequency Allocations in the following countries: Albania, Algeria, Germany, Saudi Arabia, Australia, Austria, Bahrain, Bangladesh, Barbados, Belarus, Belgium, Benin, Bosnia and Herzegovina, Botswana, Brunei Darussalam, Bulgaria, Cameroon, China, Cyprus, Congo (Rep. of the), Korea (Rep. of), Côte d'Ivoire, Croatia, Cuba, Denmark, Djibouti, Egypt, the United Arab Emirates, Eritrea, Spain, Estonia, Ethiopia, the Russian Federation, Finland, France, Gabon, Georgia, Ghana, Greece, Guinea, Guinea Bissau, Hungary, India, Iran (Islamic Republic of), Ireland, Iceland, Israel, Italy, Jamaica, Japan, Jordan, Kazakhstan, Kenya, Kuwait, The Former Yugoslav Republic of Macedonia, Lesotho, Latvia, Lebanon, Libya, Liechtenstein, Lithuania, Luxembourg, Malaysia, Mali, Malta, Mauritania, Moldova, Mongolia, Montenegro, Mozambique, Namibia, Norway, New Zealand, Oman, Uganda, Uzbekistan, Pakistan, Panama, Papua New Guinea, Paraguay, the Netherlands, the Philippines, Poland, Portugal, Qatar, the Syrian Arab Republic, Kyrgyzstan, Dem. People's Rep. of Korea, Slovakia, Romania, the United Kingdom, Senegal, Serbia, Sierra Leone, Singapore, Slovenia, Sudan, Sri Lanka, South Africa, Sweden, Switzerland, Swaziland, Tanzania, Chad, Togo, Tonga, Trinidad and Tobago, Tunisia, Turkey, Ukraine, Viet Nam, Yemen, Zambia and Zimbabwe. (WRC-15)

5.223 (SUP - WRC-15)

5.224 (SUP - WRC-97)

5.224A (SUP - WRC-15)

5.224B (SUP - WRC-15)

5.225 Additional allocation: in Australia and India, the band 150.05-153 MHz is also allocated to the radio astronomy service on a primary basis.

5.225A Additional allocation: in Algeria, Armenia, Azerbaijan, Belarus, China, the Russian Federation, France, Iran (Islamic Republic of), Kazakhstan, Uzbekistan, Kyrgyzstan, Tajikistan, Turkmenistan, Ukraine and Viet Nam, the frequency band 154-156 MHz is also allocated to the radiolocation service on a primary basis. The usage of the frequency band 154-156 MHz by the radiolocation service shall be limited to space-object detection systems operating from terrestrial locations. The operation of stations in the radiolocation service in the frequency band 154-156 MHz shall be subject to agreement obtained under No. 9.21. For the identification of potentially affected administrations in Region 1, the instantaneous field-strength value of 12 dB(μ V/m) for 10% of the time produced at 10 m above ground level in the 25 kHz



reference frequency band at the border of the territory of any other administration shall be used. For the identification of potentially affected administrations in Region 3, the interference-to-noise ratio (I/N) value of -6 dB (N = -161 dBW/4 kHz), or -10 dB for applications with greater protection requirements, such as public protection and disaster relief (PPDR (N = -161 dBW/4 kHz)), for 1% of the time produced at 60 m above ground level at the border of the territory of any other administration shall be used. In the frequency bands 156.7625-156.8375 MHz, 156.5125-156.5375 MHz, 161.9625-161.9875 MHz, 162.0125-162.0375 MHz, out-of-band e.i.r.p. of space surveillance radars shall not exceed -16 dBW. Frequency assignments to the radiolocation service under this allocation in Ukraine shall not be used without the agreement of Moldova. (WRC-12)

5.226 The frequency 156.525 MHz is the international distress, safety and calling frequency for the maritime mobile VHF radiotelephone service using digital selective calling (DSC). The conditions for the use of this frequency and the band 156.4875-156.5625 MHz are contained in Articles 31 and 52, and in Appendix 18.

The frequency 156.8 MHz is the international distress, safety and calling frequency for the maritime mobile VHF radiotelephone service. The conditions for the use of this frequency and the band 156.7625-156.8375 MHz are contained in Article **31** and Appendix **18**.

In the bands 156-156.4875 MHz, 156.5625-156.7625 MHz, 156.8375-157.45 MHz, 160.6-160.975 MHz and 161.475-162.05 MHz, each administration shall give priority to the maritime mobile service on only such frequencies as are assigned to stations of the maritime mobile service by the administration (see Articles 31 and 52, and Appendix 18).

Any use of frequencies in these bands by stations of other services to which they are allocated should be avoided in areas where such use might cause harmful interference to the maritime mobile VHF radiocommunication service.

However, the frequencies 156.8 MHz and 156.525 MHz and the frequency bands in which priority is given to the maritime mobile service may be used for radiocommunications on inland waterways subject to agreement between interested and affected administrations and taking into account current frequency usage and existing agreements. (WRC-07)

5.227 Additional allocation: the bands 156.4875-156.5125 MHz and 156.5375-156.5625 MHz are also allocated to the fixed and land mobile services on a primary basis. The use of these bands by the fixed and land mobile services shall not cause harmful interference to nor claim protection from the maritime mobile VHF radiocommunication service. (WRC-07)

5.227A (SUP - WRC-12)

5.228 The use of the frequency bands 156.7625-156.7875 MHz and 156.8125-156.8375 MHz by the mobile-satellite service (Earth-to-space) is limited to the reception of automatic identification system (AIS) emissions of long-range AIS broadcast messages (Message 27, see the most recent version of



Recommendation ITU-R M.1371). With the exception of AIS emissions, emissions in these frequency bands by systems operating in the maritime mobile service for communications shall not exceed 1 W. (WRC-12)

- **5.228A** The frequency bands 161.9625-161.9875 MHz and 162.0125-162.0375 MHz may be used by aircraft stations for the purpose of search and rescue operations and other safety-related communications. (WRC-12)
- **5.228AA** The use of the frequency bands 161.9375-161.9625 MHz and 161.9875-162.0125 MHz by the maritime mobile-satellite (Earth-to-space) service is limited to the systems which operate in accordance with Appendix **18**. (WRC-15)
- **5.228B** The use of the frequency bands 161.9625-161.9875 MHz and 162.0125-162.0375 MHz by the fixed and land mobile services shall not cause harmful interference to, or claim protection from, the maritime mobile service. (WRC-12)
- 5.228C The use of the frequency bands 161.9625-161.9875 MHz and 162.0125-162.0375 MHz by the maritime mobile service and the mobile-satellite (Earth-to-space) service is limited to the automatic identification system (AIS). The use of these frequency bands by the aeronautical mobile (OR) service is limited to AIS emissions from search and rescue aircraft operations. The AIS operations in these frequency bands shall not constrain the development and use of the fixed and mobile services operating in the adjacent frequency bands. (WRC-12)
- 5.228D The frequency bands 161.9625-161.9875 MHz (AIS 1) and 162.0125-162.0375 MHz (AIS 2) may continue to be used by the fixed and mobile services on a primary basis until 1 January 2025, at which time this allocation shall no longer be valid. Administrations are encouraged to make all practicable efforts to discontinue the use of these bands by the fixed and mobile services prior to the transition date. During this transition period, the maritime mobile service in these frequency bands has priority over the fixed, land mobile and aeronautical mobile services. (WRC-12)
- 5.228E The use of the automatic identification system in the frequency bands 161.9625-161.9875 MHz and 162.0125-162.0375 MHz by the aeronautical mobile (OR) service is limited to aircraft stations for the purpose of search and rescue operations and other safety-related communications. (WRC-12)
- **5.228F** The use of the frequency bands 161.9625-161.9875 MHz and 162.0125-162.0375 MHz by the mobile-satellite service (Earth-to-space) is limited to the reception of automatic identification system emissions from stations operating in the maritime mobile service. (WRC-12)
- 5.229 Alternative allocation: in Morocco, the band 162-174 MHz is allocated to the broadcasting service on a primary basis. The use of this band shall be subject to agreement with administrations having services, operating or planned, in accordance with the Table which are likely to be affected. Stations in existence on 1 January 1981, with their technical characteristics as of that date, are not affected by such agreement.
- **5.230** Additional allocation: in China, the band 163-167 MHz is also allocated to the space operation service (space-to-Earth) on a primary basis, subject to agreement obtained under No. **9.21**.



5.231 Additional allocation: in Afghanistan and China, the band 167-174 MHz is also allocated to the broadcasting service on a primary basis. The introduction of the broadcasting service into this band shall be subject to agreement with the neighbouring countries in Region 3 whose services are likely to be affected. (WRC-12)

5.232 (SUP - WRC-15)

5.233 Additional allocation: in China, the band 174-184 MHz is also allocated to the space research (space-to-Earth) and the space operation (space-to-Earth) services on a primary basis, subject to agreement obtained under No. **9.21**. These services shall not cause harmful interference to, or claim protection from, existing or planned broadcasting stations.

5.234 (SUP - WRC-15)

5.235 Additional allocation: in Germany, Austria, Belgium, Denmark, Spain, Finland, France, Israel, Italy, Liechtenstein, Malta, Monaco, Norway, the Netherlands, the United Kingdom, Sweden and Switzerland, the band 174-223 MHz is also allocated to the land mobile service on a primary basis. However, the stations of the land mobile service shall not cause harmful interference to, or claim protection from, broadcasting stations, existing or planned, in countries other than those listed in this footnote.

5.236 Not used.

5.237 Additional allocation: in Congo (Rep. of the), Egypt, Eritrea, Ethiopia, Gambia, Guinea, Libya, Mali, Sierra Leone, Somalia and Chad, the band 174-223 MHz is also allocated to the fixed and mobile services on a secondary basis. (WRC-12)

5.238 Additional allocation: in Bangladesh, India, Pakistan and the Philippines, the band 200-216 MHz is also allocated to the aeronautical radionavigation service on a primary basis.

5.239 Not used.

5.240 Additional allocation: in China and India, the band 216-223 MHz is also allocated to the aeronautical radionavigation service on a primary basis and to the radiolocation service on a secondary basis.

5.241 In Region 2, no new stations in the radiolocation service may be authorized in the band 216-225 MHz. Stations authorized prior to 1 January 1990 may continue to operate on a secondary basis.

5.242 *Additional allocation:* in Canada, the band 216-220 MHz is also allocated to the land mobile service on a primary basis.

5.243 Additional allocation: in Somalia, the band 216-225 MHz is also allocated to the aeronautical radionavigation service on a primary basis, subject to not causing harmful interference to existing or planned broadcasting services in other countries.

5.244 (SUP - WRC-97)



- **5.245** Additional allocation: in Japan, the band 222-223 MHz is also allocated to the aeronautical radionavigation service on a primary basis and to the radiolocation service on a secondary basis.
- **5.246** Alternative allocation: in Spain, France, Israel and Monaco, the band 223-230 MHz is allocated to the broadcasting and land mobile services on a primary basis (see No. **5.33**) on the basis that, in the preparation of frequency plans, the broadcasting service shall have prior choice of frequencies; and allocated to the fixed and mobile, except land mobile, services on a secondary basis. However, the stations of the land mobile service shall not cause harmful interference to, or claim protection from, existing or planned broadcasting stations in Morocco and Algeria.
- **5.247** Additional allocation: in Saudi Arabia, Bahrain, the United Arab Emirates, Jordan, Oman, Qatar and Syrian Arab Republic, the band 223-235 MHz is also allocated to the aeronautical radionavigation service on a primary basis.

5.248 and 5.249 Not used.

- **5.250** Additional allocation: in China, the band 225-235 MHz is also allocated to the radio astronomy service on a secondary basis.
- **5.251** *Additional allocation:* in Nigeria, the band 230-235 MHz is also allocated to the aeronautical radionavigation service on a primary basis, subject to agreement obtained under No. **9.21**.
- 5.252 Alternative allocation: in Botswana, Lesotho, Malawi, Mozambique, Namibia, South Africa, Swaziland, Zambia and Zimbabwe, the bands 230-238 MHz and 246-254 MHz are allocated to the broadcasting service on a primary basis, subject to agreement obtained under No. 9.21.
- **5.253** Not used.
- 5.254 The bands 235-322 MHz and 335.4-399.9 MHz may be used by the mobile-satellite service, subject to agreement obtained under No. 9.21, on condition that stations in this service do not cause harmful interference to those of other services operating or planned to be operated in accordance with the Table of Frequency Allocations except for the additional allocation made in footnote No. 5.256A. (WRC-03)
- 5.255 The bands 312-315 MHz (Earth-to-space) and 387-390 MHz (space-to-Earth) in the mobile-satellite service may also be used by non-geostationary-satellite systems. Such use is subject to coordination under No. 9.11A.
- **5.256** The frequency 243 MHz is the frequency in this band for use by survival craft stations and equipment used for survival purposes. (WRC-07)
- **5.256A** Additional allocation: in China, the Russian Federation and Kazakhstan, the frequency band 258-261 MHz is also allocated to the space research service (Earth-to-space) and space operation service (Earth-to-space) on a primary basis. Stations in the space research service (Earth-to-space) and space operation service (Earth-to-space) shall not cause harmful interference to, or claim protection from, or constrain the use and development of, the mobile service systems and mobile-satellite service systems



operating in the frequency band. Stations in space research service (Earth-to-space) and space operation service (Earth-to-space) shall not constrain the future development of fixed service systems of other countries. (WRC-15)

- **5.257** The band 267-272 MHz may be used by administrations for space telemetry in their countries on a primary basis, subject to agreement obtained under No. **9.21**.
- **5.258** The use of the band 328.6-335.4 MHz by the aeronautical radionavigation service is limited to Instrument Landing Systems (glide path).
- 5.259 Additional allocation: in Egypt and the Syrian Arab Republic, the band 328.6-335.4 MHz is also allocated to the mobile service on a secondary basis, subject to agreement obtained under No. 9.21. In order to ensure that harmful interference is not caused to stations of the aeronautical radionavigation service, stations of the mobile service shall not be introduced in the band until it is no longer required for the aeronautical radionavigation service by any administration which may be identified in the application of the procedure invoked under No. 9.21. (WRC-12)
- **5.260** (SUP WRC-15)
- **5.261** Emissions shall be confined in a band of \Box 25 kHz about the standard frequency 400.1 MHz.
- 5.262 Additional allocation: in Saudi Arabia, Armenia, Azerbaijan, Bahrain, Belarus, Botswana, Colombia, Cuba, Egypt, the United Arab Emirates, Ecuador, the Russian Federation, Georgia, Hungary, Iran (Islamic Republic of), Iraq, Israel, Jordan, Kazakhstan, Kuwait, Liberia, Malaysia, Moldova, Oman, Uzbekistan, Pakistan, the Philippines, Qatar, the Syrian Arab Republic, Kyrgyzstan, Singapore, Somalia, Tajikistan, Chad, Turkmenistan and Ukraine, the band 400.05-401 MHz is also allocated to the fixed and mobile services on a primary basis. (WRC-12)
- **5.263** The band 400.15-401 MHz is also allocated to the space research service in the space-to-space direction for communications with manned space vehicles. In this application, the space research service will not be regarded as a safety service.
- **5.264** The use of the band 400.15-401 MHz by the mobile-satellite service is subject to coordination under No. **9.11A**. The power flux-density limit indicated in Annex 1 of Appendix **5** shall apply until such time as a competent world radiocommunication conference revises it.
- 5.265 In the frequency band 403-410 MHz, Resolution 205 (Rev.WRC-15) applies. (WRC-15)
- 5.266 The use of the band 406-406.1 MHz by the mobile-satellite service is limited to low power satellite emergency position-indicating radiobeacons (see also Article 31). (WRC-07)
- **5.267** Any emission capable of causing harmful interference to the authorized uses of the band 406-406.1 MHz is prohibited.



5.268 Use of the frequency band 410-420 MHz by the space research service is limited to space-to-space communication links with an orbiting, manned space vehicle. The power flux-density at the surface of the Earth produced by emissions from transmitting stations of the space research service (space-to-space) in the frequency band 410-420 MHz shall not exceed $-153 \text{ dB}(\text{W/m}^2)$ for $0^\circ \le \delta \le 5^\circ$, $-153 + 0.077 (\delta - 5) \text{ dB}(\text{W/m}^2)$ for $5^\circ \le \delta \le 70^\circ$ and $-148 \text{ dB}(\text{W/m}^2)$ for $70^\circ \le \delta \le 90^\circ$, where δ is the angle of arrival of the radio-frequency wave and the reference bandwidth is 4 kHz. In this frequency band, stations of the space research service (space-to-space) shall not claim protection from, nor constrain the use and development of, stations of the fixed and mobile services. No. **4.10** does not apply. (WRC-15)

5.269 Different category of service: in Australia, the United States, India, Japan and the United Kingdom, the allocation of the bands 420-430 MHz and 440-450 MHz to the radiolocation service is on a primary basis (see No. 5.33).

5.270 Additional allocation: in Australia, the United States, Jamaica and the Philippines, the bands 420-430 MHz and 440-450 MHz are also allocated to the amateur service on a secondary basis.

5.271 Additional allocation: in Belarus, China, India, Kyrgyzstan and Turkmenistan, the band 420-460 MHz is also allocated to the aeronautical radionavigation service (radio altimeters) on a secondary basis. (WRC-07)

5.272 (SUP - WRC-12)

5.273 (SUP - WRC-12)

5.274 Alternative allocation: in Denmark, Norway, Sweden and Chad, the bands 430-432 MHz and 438-440 MHz are allocated to the fixed and mobile, except aeronautical mobile, services on a primary basis. (WRC-12)

5.275 *Additional allocation:* in Croatia, Estonia, Finland, Libya, The Former Yugoslav Republic of Macedonia, Montenegro and Serbia, the frequency bands 430-432 MHz and 438-440 MHz are also allocated to the fixed and mobile, except aeronautical mobile, services on a primary basis. (WRC-15)

5.276 Additional allocation: in Afghanistan, Algeria, Saudi Arabia, Bahrain, Bangladesh, Brunei Darussalam, Burkina Faso, Djibouti, Egypt, the United Arab Emirates, Ecuador, Eritrea, Ethiopia, Greece, Guinea, India, Indonesia, Iran (Islamic Republic of), Iraq, Israel, Italy, Jordan, Kenya, Kuwait, Libya, Malaysia, Niger, Nigeria, Oman, Pakistan, the Philippines, Qatar, the Syrian Arab Republic, the Dem. People's Rep. of Korea, Singapore, Somalia, Sudan, Switzerland, Thailand, Togo, Turkey and Yemen, the frequency band 430-440 MHz is also allocated to the fixed service on a primary basis and the frequency bands 430-435 MHz and 438-440 MHz are also allocated, except in Ecuador, to the mobile, except aeronautical mobile, service on a primary basis. (WRC-15)

5.277 Additional allocation: in Angola, Armenia, Azerbaijan, Belarus, Cameroon, Congo (Rep. of the), Djibouti, the Russian Federation, Georgia, Hungary, Israel, Kazakhstan, Mali, Mongolia, Uzbekistan, Poland, the Dem. Rep. of the Congo, Kyrgyzstan, Slovakia, Romania, Rwanda, Tajikistan, Chad,



Turkmenistan and Ukraine, the band 430-440 MHz is also allocated to the fixed service on a primary basis. (WRC-12)

- **5.278** Different category of service: in Argentina, Colombia, Costa Rica, Cuba, Guyana, Honduras, Panama and Venezuela, the allocation of the band 430-440 MHz to the amateur service is on a primary basis (see No. **5.33**).
- **5.279** Additional allocation: in Mexico, the bands 430-435 MHz and 438-440 MHz are also allocated on a primary basis to the land mobile service, subject to agreement obtained under No. **9.21**.
- **5.279A** The use of the frequency band 432-438 MHz by sensors in the Earth exploration-satellite service (active) shall be in accordance with Recommendation ITU-R RS.1260-1. Additionally, the Earth exploration-satellite service (active) in the frequency band 432-438 MHz shall not cause harmful interference to the aeronautical radionavigation service in China. The provisions of this footnote in no way diminish the obligation of the Earth exploration-satellite service (active) to operate as a secondary service in accordance with Nos. **5.29** and **5.30**. (WRC-15)
- 5.280 In Germany, Austria, Bosnia and Herzegovina, Croatia, The Former Yugoslav Republic of Macedonia, Liechtenstein, Montenegro, Portugal, Serbia, Slovenia and Switzerland, the band 433.05-434.79 MHz (centre frequency 433.92 MHz) is designated for industrial, scientific and medical (ISM) applications. Radiocommunication services of these countries operating within this band must accept harmful interference which may be caused by these applications. ISM equipment operating in this band is subject to the provisions of No. 15.13. (WRC-07)
- **5.281** Additional allocation: in the French overseas departments and communities in Region 2 and India, the band 433.75-434.25 MHz is also allocated to the space operation service (Earth-to-space) on a primary basis. In France and in Brazil, the band is allocated to the same service on a secondary basis.
- In the bands 435-438 MHz, 1 260-1 270 MHz, 2 400-2 450 MHz, 3 400-3 410 MHz (in Regions 2 and 3 only) and 5 650-5 670 MHz, the amateur-satellite service may operate subject to not causing harmful interference to other services operating in accordance with the Table (see No. 5.43). Administrations authorizing such use shall ensure that any harmful interference caused by emissions from a station in the amateur-satellite service is immediately eliminated in accordance with the provisions of No. 25.11. The use of the bands 1 260-1 270 MHz and 5 650-5 670 MHz by the amateur-satellite service is limited to the Earth-to-space direction.
- **5.283** Additional allocation: in Austria, the band 438-440 MHz is also allocated to the fixed and mobile, except aeronautical mobile, services on a primary basis.
- **5.284** Additional allocation: in Canada, the band 440-450 MHz is also allocated to the amateur service on a secondary basis.
- **5.285** Different category of service: in Canada, the allocation of the band 440-450 MHz to the radiolocation service is on a primary basis (see No. **5.33**).



- 5.286 The band 449.75-450.25 MHz may be used for the space operation service (Earth-to-space) and the space research service (Earth-to-space), subject to agreement obtained under No. 9.21.
- **5.286A** The use of the bands 454-456 MHz and 459-460 MHz by the mobile-satellite service is subject to coordination under No. **9.11A**. (WRC-97)
- **5.286AA** The frequency band 450-470 MHz is identified for use by administrations wishing to implement International Mobile Telecommunications (IMT). See Resolution **224** (**Rev.WRC-15**). This identification does not preclude the use of this frequency band by any application of the services to which it is allocated and does not establish priority in the Radio Regulations. (WRC-15)
- 5.286B The use of the band 454-455 MHz in the countries listed in No. 5.286D, 455-456 MHz and 459-460 MHz in Region 2, and 454-456 MHz and 459-460 MHz in the countries listed in No. 5.286E, by stations in the mobile-satellite service, shall not cause harmful interference to, or claim protection from, stations of the fixed or mobile services operating in accordance with the Table of Frequency Allocations. (WRC-97)
- **5.286C** The use of the band 454-455 MHz in the countries listed in No. **5.286D**, 455-456 MHz and 459-460 MHz in Region 2, and 454-456 MHz and 459-460 MHz in the countries listed in No. **5.286E**, by stations in the mobile-satellite service, shall not constrain the development and use of the fixed and mobile services operating in accordance with the Table of Frequency Allocations. (WRC-97)
- **5.286D** Additional allocation: in Canada, the United States and Panama, the band 454-455 MHz is also allocated to the mobile-satellite service (Earth-to-space) on a primary basis. (WRC-07)
- **5.286E** Additional allocation: in Cape Verde, Nepal and Nigeria, the bands 454-456 MHz and 459-460 MHz are also allocated to the mobile-satellite (Earth-to-space) service on a primary basis. (WRC-07)
- 5.287 Use of the frequency bands 457.5125-457.5875 MHz and 467.5125-467.5875 MHz by the maritime mobile service is limited to on-board communication stations. The characteristics of the equipment and the channelling arrangement shall be in accordance with Recommendation ITU-R M.1174-3. The use of these frequency bands in territorial waters is subject to the national regulations of the administration concerned. (WRC-15)
- 5.288 In the territorial waters of the United States and the Philippines, the preferred frequencies for use by on-board communication stations shall be 457.525 MHz, 457.550 MHz, 457.575 MHz and 457.600 MHz paired, respectively, with 467.750 MHz, 467.775 MHz, 467.800 MHz and 467.825 MHz. The characteristics of the shall conform those equipment used to specified in Recommendation ITU-R M.1174-3. (WRC-15)
- **5.289** Earth exploration-satellite service applications, other than the meteorological-satellite service, may also be used in the bands 460-470 MHz and 1 690-1 710 MHz for space-to-Earth transmissions subject to not causing harmful interference to stations operating in accordance with the Table.



- **5.290** Different category of service: in Afghanistan, Azerbaijan, Belarus, China, the Russian Federation, Japan, Kyrgyzstan, Tajikistan and Turkmenistan, the allocation of the band 460-470 MHz to the meteorological-satellite service (space-to-Earth) is on a primary basis (see No. **5.33**), subject to agreement obtained under No. **9.21**. (WRC-12)
- **5.291** Additional allocation: in China, the band 470-485 MHz is also allocated to the space research (space-to-Earth) and the space operation (space-to-Earth) services on a primary basis subject to agreement obtained under No. **9.21** and subject to not causing harmful interference to existing and planned broadcasting stations.
- **5.291A** Additional allocation: in Germany, Austria, Denmark, Estonia, Liechtenstein, the Czech Rep., Serbia and Switzerland, the frequency band 470-494 MHz is also allocated to the radiolocation service on a secondary basis. This use is limited to the operation of wind profiler radars in accordance with Resolution **217** (WRC-97). (WRC-15)
- **5.292** Different category of service: in Argentina, Uruguay and Venezuela, the allocation of the frequency band 470-512 MHz to the mobile service is on a primary basis (see No. **5.33**), subject to agreement obtained under No. **9.21**. (WRC-15)
- 5.293 Different category of service: in Canada, Chile, Cuba, the United States, Guyana, Jamaica and Panama, the allocation of the frequency bands 470-512 MHz and 614-806 MHz to the fixed service is on a primary basis (see No. 5.33), subject to agreement obtained under No. 9.21. In the Bahamas, Barbados, Canada, Chile, Cuba, the United States, Guyana, Jamaica, Mexico and Panama, the allocation of the frequency bands 470-512 MHz and 614-698 MHz to the mobile service is on a primary basis (see No. 5.33), subject to agreement obtained under No. 9.21. In Argentina and Ecuador, the allocation of the frequency band 470-512 MHz to the fixed and mobile services is on a primary basis (see No. 5.33), subject to agreement obtained under No. 9.21. (WRC-15)
- 5.294 Additional allocation: in Saudi Arabia, Cameroon, Côte d'Ivoire, Egypt, Ethiopia, Israel, Libya, the Syrian Arab Republic, Chad and Yemen, the frequency band 470-582 MHz is also allocated to the fixed service on a secondary basis. (WRC-15)
- In the Bahamas, Barbados, Canada, the United States and Mexico, the frequency band 470-608 MHz, or portions thereof, is identified for International Mobile Telecommunications (IMT) see Resolution 224 (Rev.WRC-15). This identification does not preclude the use of these frequency bands by any application of the services to which they are allocated and does not establish priority in the Radio Regulations. Mobile service stations of the IMT system within the frequency band are subject to agreement obtained under No. 9.21 and shall not cause harmful interference to, or claim protection from, the broadcasting service of neighbouring countries. Nos. 5.43 and 5.43A apply. In Mexico, the use of IMT in this frequency band will not start before 31 December 2018 and may be extended if agreed by the neighbouring countries. (WRC-15)
- **5.296** Additional allocation: in Albania, Germany, Angola, Saudi Arabia, Austria, Bahrain, Belgium, Benin, Bosnia and Herzegovina, Botswana, Bulgaria, Burkina Faso, Burundi, Cameroon, Vatican,



Congo (Rep. of the), Côte d'Ivoire, Croatia, Denmark, Djibouti, Egypt, United Arab Emirates, Spain, Estonia, Finland, France, Gabon, Georgia, Ghana, Hungary, Iraq, Ireland, Iceland, Israel, Italy, Jordan, Kenya, Kuwait, Lesotho, Latvia, The Former Yugoslav Republic of Macedonia, Lebanon, Libya, Liechtenstein, Lithuania, Luxembourg, Malawi, Mali, Malta, Morocco, Mauritius, Mauritania, Moldova, Monaco, Mozambique, Namibia, Niger, Nigeria, Norway, Oman, Uganda, the Netherlands, Poland, Portugal, Qatar, the Syrian Arab Republic, Slovakia, the Czech Republic, the United Kingdom, Rwanda, San Marino, Serbia, Sudan, South Africa, Sweden, Switzerland, Swaziland, Tanzania, Chad, Togo, Tunisia, Turkey, Ukraine, Zambia and Zimbabwe, the frequency band 470-694 MHz is also allocated on a secondary basis to the land mobile service, intended for applications ancillary to broadcasting and programme-making. Stations of the land mobile service in the countries listed in this footnote shall not cause harmful interference to existing or planned stations operating in accordance with the Table in countries other than those listed in this footnote. (WRC-15)

5.296A In Micronesia, the Solomon Islands, Tuvalu and Vanuatu, the frequency band 470-698 MHz, or portions thereof, and in Bangladesh, Maldives and New Zealand, the frequency band 610-698 MHz, or portions thereof, are identified for use by these administrations wishing to implement International Mobile Telecommunications (IMT) – see Resolution 224 (Rev.WRC-15). This identification does not preclude the use of these frequency bands by any application of the services to which they are allocated and does not establish priority in the Radio Regulations. The mobile allocation in this frequency band shall not be used for IMT systems unless subject to agreement obtained under No. 9.21 and shall not cause harmful interference to, or claim protection from, the broadcasting service of neighbouring countries. Nos. 5.43 and 5.43A apply. (WRC-15)

5.297 Additional allocation: in Canada, Costa Rica, Cuba, El Salvador, the United States, Guatemala, Guyana and Jamaica, the frequency band 512-608 MHz is also allocated to the fixed and mobile services on a primary basis, subject to agreement obtained under No. 9.21. In the Bahamas, Barbados and Mexico, the frequency band 512-608 MHz is also allocated to the mobile service on a primary basis, subject to agreement obtained under No. 9.21. (WRC-15)

5.298 Additional allocation: in India, the band 549.75-550.25 MHz is also allocated to the space operation service (space-to-Earth) on a secondary basis.

5.299 Not used.

5.300 Additional allocation: in Saudi Arabia, Cameroon, Egypt, United Arab Emirates, Israel, Jordan, Libya, Oman, Qatar, the Syrian Arab Republic and Sudan, the frequency band 582-790 MHz is also allocated to the fixed and mobile, except aeronautical mobile, services on a secondary basis. (WRC-15)

5.301 Not used.

5.302 (SUP - WRC-12)

5.303 Not used.



5.304 Additional allocation: in the African Broadcasting Area (see Nos. **5.10** to **5.13**), the band 606-614 MHz is also allocated to the radio astronomy service on a primary basis.

5.305 Additional allocation: in China, the band 606-614 MHz is also allocated to the radio astronomy service on a primary basis.

5.306 Additional allocation: in Region 1, except in the African Broadcasting Area (see Nos. **5.10** to **5.13**), and in Region 3, the band 608-614 MHz is also allocated to the radio astronomy service on a secondary basis.

5.307 Additional allocation: in India, the band 608-614 MHz is also allocated to the radio astronomy service on a primary basis.

5.308 Additional allocation: in Belize and Colombia, the frequency band 614-698 MHz is also allocated to the mobile service on a primary basis. Stations of the mobile service within the frequency band are subject to agreement obtained under No. **9.21**. (WRC-15)

5.308A In the Bahamas, Barbados, Belize, Canada, Colombia, the United States and Mexico, the frequency band 614-698 MHz, or portions thereof, is identified for International Mobile Telecommunications (IMT) – see Resolution 224 (Rev.WRC-15). This identification does not preclude the use of these frequency bands by any application of the services to which they are allocated and does not establish priority in the Radio Regulations. Mobile service stations of the IMT system within the frequency band are subject to agreement obtained under No. 9.21 and shall not cause harmful interference to or claim protection from the broadcasting service of neighbouring countries. Nos. 5.43 and 5.43A apply. In Belize and Mexico, the use of IMT in this frequency band will not start before 31 December 2018 and may be extended if agreed by the neighbouring countries. (WRC-15)

5.309 Different category of service: in El Salvador, the allocation of the frequency band 614-806 MHz to the fixed service is on a primary basis (see No. **5.33**), subject to agreement obtained under No. **9.21**. (WRC-15)

5.310 (SUP - WRC-97)

5.311 (SUP - WRC-07)

5.311A For the frequency band 620-790 MHz, see also Resolution **549** (WRC-07). (WRC-07)

5.312 Additional allocation: in Armenia, Azerbaijan, Belarus, the Russian Federation, Georgia, Kazakhstan, Uzbekistan, Kyrgyzstan, Tajikistan, Turkmenistan and Ukraine, the frequency band 645-862 MHz, in Bulgaria the frequency bands 646-686 MHz, 726-758 MHz, 766-814 MHz and 822-862 MHz, and in Poland the frequency band 860-862 MHz until 31 December 2017, are also allocated to the aeronautical radionavigation service on a primary basis. (WRC-15)



5.312A In Region 1, the use of the frequency band 694-790 MHz by the mobile, except aeronautical mobile, service is subject to the provisions of Resolution 760 (WRC-15). See also Resolution 224 (Rev.WRC-15). (WRC-15)

5.313 (SUP - WRC-97)

5.313A The frequency band, or portions of the frequency band 698-790 MHz, in Australia, Bangladesh, Brunei Darussalam, Cambodia, China, Korea (Rep. of), Fiji, India, Indonesia, Japan, Kiribati, Lao P.D.R., Malaysia, Myanmar (Union of), New Zealand, Pakistan, Papua New Guinea, the Philippines, Solomon Islands, Samoa, Singapore, Thailand, Tonga, Tuvalu, Vanuatu and Viet Nam, are identified for use by these administrations wishing to implement International Mobile Telecommunications (IMT). This identification does not preclude the use of these frequency bands by any application of the services to which they are allocated and does not establish priority in the Radio Regulations. In China, the use of IMT in this frequency band will not start until 2015. (WRC-15)

5.313B (SUP - WRC-15)

5.314 (SUP - WRC-15)

5.315 (SUP - WRC-15)

5.316 (SUP - WRC-15)

5.316A (SUP - WRC-15)

5.316B In Region 1, the allocation to the mobile, except aeronautical mobile, service in the frequency band 790-862 MHz is subject to agreement obtained under No. 9.21 with respect to the aeronautical radionavigation service in countries mentioned in No. 5.312. For countries party to the GE06 Agreement, the use of stations of the mobile service is also subject to the successful application of the procedures of that Agreement. Resolutions 224 (Rev.WRC-15) and 749 (Rev.WRC-15) shall apply, as appropriate. (WRC-15)

5.317 Additional allocation: in Region 2 (except Brazil, the United States and Mexico), the frequency band 806-890 MHz is also allocated to the mobile-satellite service on a primary basis, subject to agreement obtained under No. **9.21**. The use of this service is intended for operation within national boundaries. (WRC-15)

5.317A The parts of the frequency band 698-960 MHz in Region 2 and the frequency bands 694-790 MHz in Region 1 and 790-960 MHz in Regions 1 and 3 which are allocated to the mobile service on a primary basis are identified for use by administrations wishing to implement International Mobile Telecommunications (IMT) – see Resolutions **224** (**Rev.WRC-15**), **760** (**WRC-15**) and **749** (**Rev.WRC-15**), where applicable. This identification does not preclude the use of these frequency bands by any application of the services to which they are allocated and does not establish priority in the Radio Regulations. (WRC-15)



5.318 Additional allocation: in Canada, the United States and Mexico, the bands 849-851 MHz and 894-896 MHz are also allocated to the aeronautical mobile service on a primary basis, for public correspondence with aircraft. The use of the band 849-851 MHz is limited to transmissions from aeronautical stations and the use of the band 894-896 MHz is limited to transmissions from aircraft stations.

5.319 Additional allocation: in Belarus, the Russian Federation and Ukraine, the bands 806-840 MHz (Earth-to-space) and 856-890 MHz (space-to-Earth) are also allocated to the mobile-satellite, except aeronautical mobile-satellite (R), service. The use of these bands by this service shall not cause harmful interference to, or claim protection from, services in other countries operating in accordance with the Table of Frequency Allocations and is subject to special agreements between the administrations concerned.

5.320 Additional allocation: in Region 3, the bands 806-890 MHz and 942-960 MHz are also allocated to the mobile-satellite, except aeronautical mobile-satellite (R), service on a primary basis, subject to agreement obtained under No. **9.21**. The use of this service is limited to operation within national boundaries. In seeking such agreement, appropriate protection shall be afforded to services operating in accordance with the Table, to ensure that no harmful interference is caused to such services.

5.321 (SUP - WRC-07)

5.322 In Region 1, in the band 862-960 MHz, stations of the broadcasting service shall be operated only in the African Broadcasting Area (see Nos. 5.10 to 5.13) excluding Algeria, Burundi, Egypt, Spain, Lesotho, Libya, Morocco, Malawi, Namibia, Nigeria, South Africa, Tanzania, Zimbabwe and Zambia, subject to agreement obtained under No. 9.21. (WRC-12)

5.323 Additional allocation: in Armenia, Azerbaijan, Belarus, the Russian Federation, Kazakhstan, Uzbekistan, Kyrgyzstan, Tajikistan, Turkmenistan and Ukraine, the band 862-960 MHz, in Bulgaria the bands 862-890.2 MHz and 900-935.2 MHz, in Poland the band 862-876 MHz until 31 December 2017, and in Romania the bands 862-880 MHz and 915-925 MHz, are also allocated to the aeronautical radionavigation service on a primary basis. Such use is subject to agreement obtained under No. 9.21 with administrations concerned and limited to ground-based radiobeacons in operation on 27 October 1997 until the end of their lifetime. (WRC-12)

5.324 Not used.

5.325 Different category of service: in the United States, the allocation of the band 890-942 MHz to the radiolocation service is on a primary basis (see No. 5.33), subject to agreement obtained under No. 9.21.

5.325A Different category of service: in Argentina, Brazil, Costa Rica, Cuba, Dominican Republic, El Salvador, Ecuador, the French overseas departments and communities in Region 2, Guatemala, Mexico, Paraguay, Uruguay and Venezuela, the frequency band 902-928 MHz is allocated to the land mobile service on a primary basis. In Colombia, the frequency band 902-905 MHz is allocated to the land mobile service on a primary basis. (WRC-15)



- **5.326** Different category of service: in Chile, the band 903-905 MHz is allocated to the mobile, except aeronautical mobile, service on a primary basis, subject to agreement obtained under No. **9.21**.
- **5.327** Different category of service: in Australia, the allocation of the band 915-928 MHz to the radiolocation service is on a primary basis (see No. **5.33**).
- **5.327A** The use of the frequency band 960-1 164 MHz by the aeronautical mobile (R) service is limited to systems that operate in accordance with recognized international aeronautical standards. Such use shall be in accordance with Resolution **417** (**Rev.WRC-15**). (WRC-15)
- **5.328** The use of the band 960-1 215 MHz by the aeronautical radionavigation service is reserved on a worldwide basis for the operation and development of airborne electronic aids to air navigation and any directly associated ground-based facilities. (WRC-2000)
- 5.328A Stations in the radionavigation-satellite service in the band 1 164-1 215 MHz shall operate in accordance with the provisions of Resolution 609 (Rev.WRC-07) and shall not claim protection from stations in the aeronautical radionavigation service in the band 960-1 215 MHz. No. 5.43A does not apply. The provisions of No. 21.18 shall apply. (WRC-07)
- 5.328AA The frequency band 1 087.7-1 092.3 MHz is also allocated to the aeronautical mobile-satellite (R) service (Earth-to-space) on a primary basis, limited to the space station reception of Automatic Dependent Surveillance-Broadcast (ADS-B) emissions from aircraft transmitters that operate in accordance with recognized international aeronautical standards. Stations operating in the aeronautical mobile-satellite (R) service shall not claim protection from stations operating in the aeronautical radionavigation service. Resolution 425 (WRC-15) shall apply. (WRC-15)
- The use of the bands 1 164-1 300 MHz, 1 559-1 610 MHz and 5 010-5 030 MHz by systems and networks in the radionavigation-satellite service for which complete coordination or notification information, as appropriate, is received by the Radiocommunication Bureau after 1 January 2005 is subject to the application of the provisions of Nos. 9.12, 9.12A and 9.13. Resolution 610 (WRC-03) shall also apply; however, in the case of radionavigation-satellite service (space-to-space) networks and systems, Resolution 610 (WRC-03) shall only apply to transmitting space stations. In accordance with No. 5.329A, for systems and networks in the radionavigation-satellite service (space-to-space) in the bands 1 215-1 300 MHz and 1 559-1 610 MHz, the provisions of Nos. 9.7, 9.12, 9.12A and 9.13 shall only apply with respect to other systems and networks in the radionavigation-satellite service (space-to-space). (WRC-07)
- 5.329 Use of the radionavigation-satellite service in the band 1 215-1 300 MHz shall be subject to the condition that no harmful interference is caused to, and no protection is claimed from, the radionavigation service authorized under No. 5.331. Furthermore, the use of the radionavigation-satellite service in the band 1 215-1 300 MHz shall be subject to the condition that no harmful interference is caused to the radiolocation service. No. 5.43 shall not apply in respect of the radiolocation service. Resolution 608 (WRC-03)* shall apply. (WRC-03)



- **5.329A** Use of systems in the radionavigation-satellite service (space-to-space) operating in the bands 1 215-1 300 MHz and 1 559-1 610 MHz is not intended to provide safety service applications, and shall not impose any additional constraints on radionavigation-satellite service (space-to-Earth) systems or on other services operating in accordance with the Table of Frequency Allocations. (WRC-07)
- **5.330** Additional allocation: in Angola, Saudi Arabia, Bahrain, Bangladesh, Cameroon, China, Djibouti, Egypt, the United Arab Emirates, Eritrea, Ethiopia, Guyana, India, Indonesia, Iran (Islamic Republic of), Iraq, Israel, Japan, Jordan, **Kuwait**, Nepal, Oman, Pakistan, the Philippines, Qatar, the Syrian Arab Republic, Somalia, Sudan, South Sudan, Chad, Togo and Yemen, the band 1 215-1 300 MHz is also allocated to the fixed and mobile services on a primary basis. (WRC-12)
- 5.331 Additional allocation: in Algeria, Germany, Saudi Arabia, Australia, Austria, Bahrain, Belarus, Belgium, Benin, Bosnia and Herzegovina, Brazil, Burkina Faso, Burundi, Cameroon, China, Korea (Rep. of), Croatia, Denmark, Egypt, the United Arab Emirates, Estonia, the Russian Federation, Finland, France, Ghana, Greece, Guinea, Equatorial Guinea, Hungary, India, Indonesia, Iran (Islamic Republic of), Iraq, Ireland, Israel, Jordan, Kenya, Kuwait, The Former Yugoslav Republic of Macedonia, Lesotho, Latvia, Lebanon, Liechtenstein, Lithuania, Luxembourg, Madagascar, Mali, Mauritania, Montenegro, Nigeria, Norway, Oman, Pakistan, the Netherlands, Poland, Portugal, Qatar, the Syrian Arab Republic, Dem. People's Rep. of Korea, Slovakia, the United Kingdom, Serbia, Slovenia, Somalia, Sudan, South Sudan, Sri Lanka, South Africa, Sweden, Switzerland, Thailand, Togo, Turkey, Venezuela and Viet Nam, the band 1 215-1 300 MHz is also allocated to the radionavigation service on a primary basis. In Canada and the United States, the band 1 240-1 300 MHz is also allocated to the radionavigation service, and use of the radionavigation service shall be limited to the aeronautical radionavigation service. (WRC-12)
- 5.332 In the band 1 215-1 260 MHz, active spaceborne sensors in the Earth exploration-satellite and space research services shall not cause harmful interference to, claim protection from, or otherwise impose constraints on operation or development of the radiolocation service, the radionavigation-satellite service and other services allocated on a primary basis. (WRC-2000)
- **5.333** (SUP WRC-97)
- **5.334** Additional allocation: in Canada and the United States, the band 1 350-1 370 MHz is also allocated to the aeronautical radionavigation service on a primary basis. (WRC-03)
- 5.335 In Canada and the United States in the band 1 240-1 300 MHz, active spaceborne sensors in the Earth exploration-satellite and space research services shall not cause interference to, claim protection from, or otherwise impose constraints on operation or development of the aeronautical radionavigation service. (WRC-97)
- **5.335A** In the band 1 260-1 300 MHz, active spaceborne sensors in the Earth exploration-satellite and space research services shall not cause harmful interference to, claim protection from, or otherwise impose constraints on operation or development of the radiolocation service and other services allocated by footnotes on a primary basis. (WRC-2000)

5.336 Not used.

5.337 The use of the bands 1 300-1 350 MHz, 2 700-2 900 MHz and 9 000-9 200 MHz by the aeronautical radionavigation service is restricted to ground-based radars and to associated airborne transponders which transmit only on frequencies in these bands and only when actuated by radars operating in the same band.

5.337A The use of the band 1 300-1 350 MHz by earth stations in the radionavigation-satellite service and by stations in the radiolocation service shall not cause harmful interference to, nor constrain the operation and development of, the aeronautical-radionavigation service. (WRC-2000)

5.338 In Kyrgyzstan, Slovakia and Turkmenistan, existing installations of the radionavigation service may continue to operate in the band 1 350-1 400 MHz. (WRC-12)

5.338A In the frequency bands 1 350-1 400 MHz, 1 427-1 452 MHz, 22.55-23.55 GHz, 30-31.3 GHz, 49.7-50.2 GHz, 50.4-50.9 GHz, 51.4-52.6 GHz, 81-86 GHz and 92-94 GHz, Resolution **750** (**Rev.WRC-15**) applies. (WRC-15)

5.339 The bands 1 370-1 400 MHz, 2 640-2 655 MHz, 4 950-4 990 MHz and 15.20-15.35 GHz are also allocated to the space research (passive) and Earth exploration-satellite (passive) services on a secondary basis.

5.339A (SUP - WRC-07)

5.340 All emissions are prohibited in the following bands:

1 400-1 427 MHz,

2 690-2 700 MHz, except those provided for by No. **5.422**,

10.68-10.7 GHz, except those provided for by No. **5.483**,

15.35-15.4 GHz, except those provided for by No. **5.511**,

23.6-24 GHz,

31.3-31.5 GHz,

31.5-31.8 GHz, in Region 2,

48.94-49.04 GHz, from airborne stations

50.2-50.4 GHz²,

52.6-54.25 GHz,

86-92 GHz,



100-102 GHz,

109.5-111.8 GHz,

114.25-116 GHz,

148.5-151.5 GHz,

164-167 GHz,

182-185 GHz,

190-191.8 GHz,

200-209 GHz,

226-231.5 GHz,

250-252 GHz. (WRC-03)

- 5.341 In the bands 1 400-1 727 MHz, 101-120 GHz and 197-220 GHz, passive research is being conducted by some countries in a programme for the search for intentional emissions of extraterrestrial origin.
- 5.341A In Region 1, the frequency bands 1 427-1 452 MHz and 1 492-1 518 MHz are identified for use by administrations wishing to implement International Mobile Telecommunications (IMT) in accordance with Resolution 223 (Rev.WRC-15). This identification does not preclude the use of these frequency bands by any other application of the services to which it is allocated and does not establish priority in the Radio Regulations. The use of IMT stations is subject to agreement obtained under No. 9.21 with respect to the aeronautical mobile service used for aeronautical telemetry in accordance with No. 5.342. (WRC-15)
- 5.341B In Region 2, the frequency band 1 427-1 518 MHz is identified for use by administrations wishing to implement International Mobile Telecommunications (IMT) in accordance with Resolution 223 (Rev.WRC-15). This identification does not preclude the use of this frequency band by any application of the services to which they are allocated and does not establish priority in the Radio Regulations. (WRC-15)
- 5.341C The frequency bands 1 427-1 452 MHz and 1 492-1 518 MHz are identified for use by administrations in Region 3 wishing to implement International Mobile Telecommunications (IMT) in accordance with Resolution 223 (Rev.WRC-15). The use of these frequency bands by the above administrations for the implementation of IMT in the frequency bands 1 429-1 452 MHz and 1 492-1 518 MHz is subject to agreement obtained under No. 9.21 from countries using stations of the aeronautical mobile service. This identification does not preclude the use of these frequency bands by any application of the services to which it is allocated and does not establish priority in the Radio Regulations. (WRC-15)
- **5.342** *Additional allocation:* in Armenia, Azerbaijan, Belarus, the Russian Federation, Uzbekistan, Kyrgyzstan and Ukraine, the frequency band 1 429-1 535 MHz is also allocated to the aeronautical mobile



service on a primary basis, exclusively for the purposes of aeronautical telemetry within the national territory. As of 1 April 2007, the use of the frequency band 1 452-1 492 MHz is subject to agreement between the administrations concerned. (WRC-15)

- **5.343** In Region 2, the use of the band 1 435-1 535 MHz by the aeronautical mobile service for telemetry has priority over other uses by the mobile service.
- **5.344** Alternative allocation: in the United States, the band 1 452-1 525 MHz is allocated to the fixed and mobile services on a primary basis (see also No. **5.343**).
- 5.345 Use of the band 1 452-1 492 MHz by the broadcasting-satellite service, and by the broadcasting service, is limited to digital audio broadcasting and is subject to the provisions of Resolution 528 (WARC-92)*.
- 5.346 In Algeria, Angola, Saudi Arabia, Bahrain, Benin, Botswana, Burkina Faso, Burundi, Cameroon, Central African Republic, Congo (Rep. of the), Côte d'Ivoire, Djibouti, Egypt, United Arab Emirates, Gabon, Gambia, Ghana, Guinea, Iraq, Jordan, Kenya, Kuwait, Lesotho, Lebanon, Liberia, Madagascar, Malawi, Mali, Morocco, Mauritius, Mauritania, Mozambique, Namibia, Niger, Nigeria, Oman, Uganda, Palestine**, Qatar, Dem. Rep. of the Congo, Rwanda, Senegal, Seychelles, Sudan, South Sudan, South Africa, Swaziland, Tanzania, Chad, Togo, Tunisia, Zambia, and Zimbabwe, the frequency band 1 452-1 492 MHz is identified for use by administrations listed above wishing to implement International Mobile Telecommunications (IMT) in accordance with Resolution 223 (Rev.WRC-15). This identification does not preclude the use of this frequency band by any other application of the services to which it is allocated and does not establish priority in the Radio Regulations. The use of this frequency band for the implementation of IMT is subject to agreement obtained under No. 9.21 with respect to the aeronautical mobile service used for aeronautical telemetry in accordance with No. 5.342. See also Resolution 761 (WRC-15). (WRC-15)
- 5.346A The frequency band 1 452-1 492 MHz is identified for use by administrations in Region 3 wishing to implement International Mobile Telecommunications (IMT) in accordance with Resolution 223 (Rev.WRC-15) and Resolution 761 (WRC-15). The use of this frequency band by the above administrations for the implementation of IMT is subject to agreement obtained under No. 9.21 from countries using stations of the aeronautical mobile service. This identification does not preclude the use of this frequency band by any application of the services to which it is allocated and does not establish priority in the Radio Regulations. (WRC-15)

- 5.348 The use of the band 1 518-1 525 MHz by the mobile-satellite service is subject to coordination under No. 9.11A. In the band 1 518-1 525 MHz stations in the mobile-satellite service shall not claim protection from the stations in the fixed service. No. 5.43A does not apply. (WRC-03)
- **5.348A** In the band 1 518-1 525 MHz, the coordination threshold in terms of the power flux-density levels at the surface of the Earth in application of No. **9.11A** for space stations in the mobile-satellite (space-



to-Earth) service, with respect to the land mobile service use for specialized mobile radios or used in conjunction with public switched telecommunication networks (PSTN) operating within the territory of Japan, shall be –150 dB(W/m²) in any 4 kHz band for all angles of arrival, instead of those given in Table 5-2 of Appendix 5. In the band 1 518-1 525 MHz stations in the mobile-satellite service shall not claim protection from stations in the mobile service in the territory of Japan. No. **5.43A** does not apply. (WRC-03)

5.348B In the band 1 518-1 525 MHz, stations in the mobile-satellite service shall not claim protection from aeronautical mobile telemetry stations in the mobile service in the territory of the United States (see Nos. 5.343 and 5.344) and in the countries listed in No. 5.342. No. 5.43A does not apply. (WRC-03)

5.348C (SUP - WRC-07)

5.349 *Different category of service:* in Saudi Arabia, Azerbaijan, Bahrain, Cameroon, Egypt, France, Iran (Islamic Republic of), Iraq, Israel, Kazakhstan, **Kuwait**, The Former Yugoslav Republic of Macedonia, Lebanon, Morocco, Qatar, Syrian Arab Republic, Kyrgyzstan, Turkmenistan and Yemen, the allocation of the band 1 525-1 530 MHz to the mobile, except aeronautical mobile, service is on a primary basis (see No. **5.33**). (WRC-07)

5.350 *Additional allocation:* in Azerbaijan, Kyrgyzstan and Turkmenistan, the band 1 525-1 530 MHz is also allocated to the aeronautical mobile service on a primary basis. (WRC-2000)

5.351 The bands 1 525-1 544 MHz, 1 545-1 559 MHz, 1 626.5-1 645.5 MHz and 1 646.5-1 660.5 MHz shall not be used for feeder links of any service. In exceptional circumstances, however, an earth station at a specified fixed point in any of the mobile-satellite services may be authorized by an administration to communicate via space stations using these bands.

5.351A For the use of the bands 1 518-1 544 MHz, 1 545-1 559 MHz, 1 610-1 645.5 MHz, 1 646.5-1 660.5 MHz, 1 668-1 675 MHz, 1 980-2 010 MHz, 2 170-2 200 MHz, 2 483.5-2 520 MHz and 2 670-2 690 MHz by the mobile-satellite service, see Resolutions **212** (**Rev.WRC-07**)* and **225** (**Rev.WRC-07**)**. (WRC-07)

5.352 (SUP - WRC-97)

5.352A In the frequency band 1 525-1 530 MHz, stations in the mobile-satellite service, except stations in the maritime mobile-satellite service, shall not cause harmful interference to, or claim protection from, stations of the fixed service in Algeria, Saudi Arabia, Egypt, France and French overseas communities of Region 3, Guinea, India, Israel, Italy, Jordan, Kuwait, Mali, Morocco, Mauritania, Nigeria, Oman, Pakistan, the Philippines, Qatar, Syrian Arab Republic, Viet Nam and Yemen notified prior to 1 April 1998. (WRC-15)

5.353 (SUP - WRC-97)



In applying the procedures of Section II of Article 9 to the mobile-satellite service in the bands 1 530-1 544 MHz and 1 626.5-1 645.5 MHz, priority shall be given to accommodating the spectrum requirements for distress, urgency and safety communications of the Global Maritime Distress and Safety System (GMDSS). Maritime mobile-satellite distress, urgency and safety communications shall have priority access and immediate availability over all other mobile satellite communications operating within a network. Mobile-satellite systems shall not cause unacceptable interference to, or claim protection from, distress, urgency and safety communications of the GMDSS. Account shall be taken of the priority of safety-related communications in the other mobile-satellite services. (The provisions of Resolution 222 (WRC-2000)* shall apply.) (WRC-2000)

5.354 The use of the bands 1 525-1 559 MHz and 1 626.5-1 660.5 MHz by the mobile-satellite services is subject to coordination under No. 9.11A.

5.355 *Additional allocation:* in Bahrain, Bangladesh, Congo (Rep. of the), Djibouti, Egypt, Eritrea, Iraq, Israel, **Kuwait**, Qatar, Syrian Arab Republic, Somalia, Sudan, South Sudan, Chad, Togo and Yemen, the bands 1 540-1 559 MHz, 1 610-1 645.5 MHz and 1 646.5-1 660 MHz are also allocated to the fixed service on a secondary basis. (WRC-12)

5.356 The use of the band 1 544-1 545 MHz by the mobile-satellite service (space-to-Earth) is limited to distress and safety communications (se10.68e Article 31).

5.357 Transmissions in the band 1 545-1 555 MHz from terrestrial aeronautical stations directly to aircraft stations, or between aircraft stations, in the aeronautical mobile (R) service are also authorized when such transmissions are used to extend or supplement the satellite-to-aircraft links.

5.357A In applying the procedures of Section II of Article 9 to the mobile-satellite service in the frequency bands 1 545-1 555 MHz and 1 646.5-1 656.5 MHz, priority shall be given to accommodating the spectrum requirements of the aeronautical mobile-satellite (R) service providing transmission of messages with priority 1 to 6 in Article 44. Aeronautical mobile-satellite (R) service communications with priority 1 to 6 in Article 44 shall have priority access and immediate availability, by pre-emption if necessary, over all other mobile-satellite communications operating within a network. Mobile-satellite systems shall not cause unacceptable interference to, or claim protection from, aeronautical mobile-satellite (R) service communications with priority 1 to 6 in Article 44. Account shall be taken of the priority of safety-related communications in the other mobile-satellite services. (The provisions of Resolution 222 (Rev.WRC-12)* shall apply.) (WRC-12)

5.358 (SUP - WRC-97)

5.360 to **5.362** (SUP - WRC-97)

5.362A In the United States, in the bands 1 555-1 559 MHz and 1 656.5-1 660.5 MHz, the aeronautical mobile-satellite (R) service shall have priority access and immediate availability, by pre-emption if necessary, over all other mobile-satellite communications operating within a network. Mobile-satellite systems shall not cause unacceptable interference to, or claim protection from, aeronautical mobile-satellite (R) service



communications with priority 1 to 6 in Article **44**. Account shall be taken of the priority of safety-related communications in the other mobile-satellite services. (WRC-97)

5.362B (SUP - WRC-15)

5.362C (SUP - WRC-15)

5.363 (SUP - WRC-07)

5.364 The use of the band 1 610-1 626.5 MHz by the mobile-satellite service (Earth-to-space) and by the radiodetermination-satellite service (Earth-to-space) is subject to coordination under No. 9.11A. A mobile earth station operating in either of the services in this band shall not produce a peak e.i.r.p. density in excess of -15 dB(W/4 kHz) in the part of the band used by systems operating in accordance with the provisions of No. 5.366 (to which No. 4.10 applies), unless otherwise agreed by the affected administrations. In the part of the band where such systems are not operating, the mean e.i.r.p. density of a mobile earth station shall not exceed -3 dB(W/4 kHz). Stations of the mobile-satellite service shall not claim protection from stations in the aeronautical radionavigation service, stations operating in accordance with the provisions of No. 5.366 and stations in the fixed service operating in accordance with the provisions of No. 5.359. Administrations responsible for the coordination of mobile-satellite networks shall make all practicable efforts to ensure protection of stations operating in accordance with the provisions of No. 5.366.

- **5.365** The use of the band 1 613.8-1 626.5 MHz by the mobile-satellite service (space-to-Earth) is subject to coordination under No. **9.11A**.
- **5.366** The band 1 610-1 626.5 MHz is reserved on a worldwide basis for the use and development of airborne electronic aids to air navigation and any directly associated ground-based or satellite-borne facilities. Such satellite use is subject to agreement obtained under No. **9.21**.
- **5.367** Additional allocation: The frequency band 1 610-1 626.5 MHz is also allocated to the aeronautical mobile-satellite (R) service on a primary basis, subject to agreement obtained under No. **9.21**. (WRC-12)
- **5.368** With respect to the radiodetermination-satellite and mobile-satellite services the provisions of No. **4.10** do not apply in the band 1 610-1 626.5 MHz, with the exception of the aeronautical radionavigation-satellite service.
- 5.369 Different category of service: in Angola, Australia, China, Eritrea, Ethiopia, India, Iran (Islamic Republic of), Israel, Lebanon, Liberia, Madagascar, Mali, Pakistan, Papua New Guinea, Syrian Arab Republic, the Dem. Rep. of the Congo, Sudan, South Sudan, Togo and Zambia, the allocation of the band 1 610-1 626.5 MHz to the radiodetermination-satellite service (Earth-to-space) is on a primary basis (see No. 5.33), subject to agreement obtained under No. 9.21 from countries not listed in this provision. (WRC-12)
- **5.370** *Different category of service:* in Venezuela, the allocation to the radiodetermination-satellite service in the band 1 610-1 626.5 MHz (Earth-to-space) is on a secondary basis.



5.371 Additional allocation: in Region 1, the band 1 610-1 626.5 MHz (Earth-to-space) is also allocated to the radiodetermination-satellite service on a secondary basis, subject to agreement obtained under No. **9.21**. (WRC-12)

5.372 Harmful interference shall not be caused to stations of the radio astronomy service using the band 1 610.6-1 613.8 MHz by stations of the radiodetermination-satellite and mobile-satellite services (No. 29.13 applies).

5.373 Not used.

5.373A (SUP - WRC-97)

5.374 Mobile earth stations in the mobile-satellite service operating in the bands 1 631.5-1 634.5 MHz and 1 656.5-1 660 MHz shall not cause harmful interference to stations in the fixed service operating in the countries listed in No. **5.359**. (WRC-97)

5.375 The use of the band 1 645.5-1 646.5 MHz by the mobile-satellite service (Earth-to-space) and for inter-satellite links is limited to distress and safety communications (see Article **31**).

5.376 Transmissions in the band 1 646.5-1 656.5 MHz from aircraft stations in the aeronautical mobile (R) service directly to terrestrial aeronautical stations, or between aircraft stations, are also authorized when such transmissions are used to extend or supplement the aircraft-to-satellite links.

5.376A Mobile earth stations operating in the band 1 660-1 660.5 MHz shall not cause harmful interference to stations in the radio astronomy service. (WRC-97)

5.377 (SUP - WRC-03)

5.378 Not used.

5.379 Additional allocation: in Bangladesh, India, Indonesia, Nigeria and Pakistan, the band 1 660.5-1 668.4 MHz is also allocated to the meteorological aids service on a secondary basis.

5.379A Administrations are urged to give all practicable protection in the band 1 660.5-1 668.4 MHz for future research in radio astronomy, particularly by eliminating air-to-ground transmissions in the meteorological aids service in the band 1 664.4-1 668.4 MHz as soon as practicable.

5.379B The use of the band 1 668-1 675 MHz by the mobile-satellite service is subject to coordination under No. **9.11A**. In the band 1 668-1 668.4 MHz, Resolution **904** (WRC-07) shall apply. (WRC-07)

5.379C In order to protect the radio astronomy service in the band 1 668-1 670 MHz, the aggregate power flux-density values produced by mobile earth stations in a network of the mobile-satellite service operating in this band shall not exceed $-181 \text{ dB}(\text{W/m}^2)$ in 10 MHz and $-194 \text{ dB}(\text{W/m}^2)$ in any 20 kHz at any radio astronomy station recorded in the Master International Frequency Register, for more than 2% of integration periods of 2 000 s. (WRC-03)



5.379D For sharing of the band 1 668.4-1 675 MHz between the mobile-satellite service and the fixed and mobile services, Resolution **744** (**Rev.WRC-07**) shall apply. (WRC-07)

5.379E In the band 1 668.4-1 675 MHz, stations in the mobile-satellite service shall not cause harmful interference to stations in the meteorological aids service in China, Iran (Islamic Republic of), Japan and Uzbekistan. In the band 1 668.4-1 675 MHz, administrations are urged not to implement new systems in the meteorological aids service and are encouraged to migrate existing meteorological aids service operations to other bands as soon as practicable. (WRC-03)

5.380 (SUP - WRC-07)

5.380A In the band 1 670-1 675 MHz, stations in the mobile-satellite service shall not cause harmful interference to, nor constrain the development of, existing earth stations in the meteorological-satellite service notified before 1 January 2004. Any new assignment to these earth stations in this band shall also be protected from harmful interference from stations in the mobile-satellite service. (WRC-07)

5.381 *Additional allocation:* in Afghanistan, Cuba, India, Iran (Islamic Republic of) and Pakistan, the band 1 690-1 700 MHz is also allocated to the fixed and mobile, except aeronautical mobile, services on a primary basis. (WRC-12)

5.382 Different category of service: in Saudi Arabia, Armenia, Azerbaijan, Bahrain, Belarus, Congo (Rep. of the), Egypt, the United Arab Emirates, Eritrea, Ethiopia, the Russian Federation, Guinea, Iraq, Israel, Jordan, Kazakhstan, Kuwait, the Former Yugoslav Republic of Macedonia, Lebanon, Mauritania, Moldova, Mongolia, Oman, Uzbekistan, Poland, Qatar, the Syrian Arab Republic, Kyrgyzstan, Somalia, Tajikistan, Turkmenistan, Ukraine and Yemen, the allocation of the frequency band 1 690-1 700 MHz to the fixed and mobile, except aeronautical mobile, services is on a primary basis (see No. 5.33), and in the Dem. People's Rep. of Korea, the allocation of the frequency band 1 690-1 700 MHz to the fixed service is on a primary basis (see No. 5.33) and to the mobile, except aeronautical mobile, service on a secondary basis. (WRC-15)

5.383 Not used.

5.384 Additional allocation: in India, Indonesia and Japan, the band 1 700-1 710 MHz is also allocated to the space research service (space-to-Earth) on a primary basis. (WRC-97)

5.384A The frequency bands 1 710-1 885 MHz, 2 300-2 400 MHz and 2 500-2 690 MHz, or portions thereof, are identified for use by administrations wishing to implement International Mobile Telecommunications (IMT) in accordance with Resolution **223** (**Rev.WRC-15**). This identification does not preclude the use of these frequency bands by any application of the services to which they are allocated and does not establish priority in the Radio Regulations. (WRC-15)

5.385 Additional allocation: the band 1 718.8-1 722.2 MHz is also allocated to the radio astronomy service on a secondary basis for spectral line observations. (WRC-2000)

5.386 Additional allocation: the frequency band 1 750-1 850 MHz is also allocated to the space operation (Earth-to-space) and space research (Earth-to-space) services in Region 2 (except in Mexico), in



Australia, Guam, India, Indonesia and Japan on a primary basis, subject to agreement obtained under No. **9.21**, having particular regard to troposcatter systems. (WRC-15)

5.387 *Additional allocation:* in Belarus, Georgia, Kazakhstan, Kyrgyzstan, Romania, Tajikistan and Turkmenistan, the band 1 770-1 790 MHz is also allocated to the meteorological-satellite service on a primary basis, subject to agreement obtained under No. **9.21**. (WRC-12)

5.388 The frequency bands 1 885-2 025 MHz and 2 110-2 200 MHz are intended for use, on a worldwide basis, by administrations wishing to implement International Mobile Telecommunications (IMT). Such use does not preclude the use of these frequency bands by other services to which they are allocated. The frequency bands should be made available for IMT in accordance with Resolution 212 (Rev.WRC-15) (see also Resolution 223 (Rev.WRC-15)). (WRC-15)

5.388A In Regions 1 and 3, the bands 1 885-1 980 MHz, 2 010-2 025 MHz and 2 110-2 170 MHz and, in Region 2, the bands 1 885-1 980 MHz and 2 110-2 160 MHz may be used by high altitude platform stations as base stations to provide International Mobile Telecommunications (IMT), in accordance with Resolution 221 (Rev.WRC-07). Their use by IMT applications using high altitude platform stations as base stations does not preclude the use of these bands by any station in the services to which they are allocated and does not establish priority in the Radio Regulations. (WRC-12)

5.388B In Algeria, Saudi Arabia, Bahrain, Benin, Burkina Faso, Cameroon, Comoros, Côte d'Ivoire, China, Cuba, Djibouti, Egypt, United Arab Emirates, Eritrea, Ethiopia, Gabon, Ghana, India, Iran (Islamic Republic of), Israel, Jordan, Kenya, **Kuwait**, Libya, Mali, Morocco, Mauritania, Nigeria, Oman, Uganda, Pakistan, Qatar, the Syrian Arab Republic, Senegal, Singapore, Sudan, South Sudan, Tanzania, Chad, Togo, Tunisia, Yemen, Zambia and Zimbabwe, for the purpose of protecting fixed and mobile services, including IMT mobile stations, in their territories from co-channel interference, a high altitude platform station (HAPS) operating as an IMT base station in neighbouring countries, in the bands referred to in No. 5.388A, shall not exceed a co-channel power flux-density of -127 dB(W/(m²·MHz)) at the Earth's surface outside a country's borders unless explicit agreement of the affected administration is provided at the time of the notification of HAPS. (WRC-12)

5.389 Not used.

5.389A The use of the bands 1 980-2 010 MHz and 2 170-2 200 MHz by the mobile-satellite service is subject to coordination under No. **9.11A** and to the provisions of Resolution **716** (Rev.WRC-2000)*. (WRC-07)

5.389B The use of the band 1 980-1 990 MHz by the mobile-satellite service shall not cause harmful interference to or constrain the development of the fixed and mobile services in Argentina, Brazil, Canada, Chile, Ecuador, the United States, Honduras, Jamaica, Mexico, Peru, Suriname, Trinidad and Tobago, Uruguay and Venezuela.



5.389C The use of the bands 2 010-2 025 MHz and 2 160-2 170 MHz in Region 2 by the mobile-satellite service is subject to coordination under No. **9.11A** and to the provisions of Resolution **716** (Rev.WRC-2000)*. (WRC-07)

5.389D (SUP - WRC-03)

5.389E The use of the bands 2 010-2 025 MHz and 2 160-2 170 MHz by the mobile-satellite service in Region 2 shall not cause harmful interference to or constrain the development of the fixed and mobile services in Regions 1 and 3.

5.389F In Algeria, Benin, Cape Verde, Egypt, Iran (Islamic Republic of), Mali, Syrian Arab Republic and Tunisia, the use of the bands 1 980-2 010 MHz and 2 170-2 200 MHz by the mobile-satellite service shall neither cause harmful interference to the fixed and mobile services, nor hamper the development of those services prior to 1 January 2005, nor shall the former service request protection from the latter services. (WRC-2000)

5.390 (SUP - WRC-07)

5.391 In making assignments to the mobile service in the frequency bands 2 025-2 110 MHz and 2 200-2 290 MHz, administrations shall not introduce high-density mobile systems, as described in Recommendation ITU-R SA.1154-0, and shall take that Recommendation into account for the introduction of any other type of mobile system. (WRC-15)

5.392 Administrations are urged to take all practicable measures to ensure that space-to-space transmissions between two or more non-geostationary satellites, in the space research, space operations and Earth exploration-satellite services in the bands 2 025-2 110 MHz and 2 200-2 290 MHz, shall not impose any constraints on Earth-to-space, space-to-Earth and other space-to-space transmissions of those services and in those bands between geostationary and non-geostationary satellites.

5.392A (SUP - WRC-07)

5.393 Additional allocation: in Canada, the United States and India, the frequency band 2 310-2 360 MHz is also allocated to the broadcasting-satellite service (sound) and complementary terrestrial sound broadcasting service on a primary basis. Such use is limited to digital audio broadcasting and is subject to the provisions of Resolution **528** (**Rev.WRC-15**), with the exception of *resolves* 3 in regard to the limitation on broadcasting-satellite systems in the upper 25 MHz. (WRC-15)

5.394 In the United States, the use of the band 2 300-2 390 MHz by the aeronautical mobile service for telemetry has priority over other uses by the mobile services. In Canada, the use of the band 2 360-2 400 MHz by the aeronautical mobile service for telemetry has priority over other uses by the mobile services. (WRC-07)

5.395 In France and Turkey, the use of the band 2 310-2 360 MHz by the aeronautical mobile service for telemetry has priority over other uses by the mobile service. (WRC-03)



5.396 Space stations of the broadcasting-satellite service in the band 2 310-2 360 MHz operating in accordance with No. **5.393** that may affect the services to which this band is allocated in other countries shall be coordinated and notified in accordance with Resolution **33** (**Rev.WRC-97**)*. Complementary terrestrial broadcasting stations shall be subject to bilateral coordination with neighbouring countries prior to their bringing into use.

5.397 (SUP - WRC-12)

5.398 In respect of the radiodetermination-satellite service in the band 2 483.5-2 500 MHz, the provisions of No. **4.10** do not apply.

5.398A *Different category of service:* in Armenia, Azerbaijan, Belarus, the Russian Federation, Kazakhstan, Uzbekistan, Kyrgyzstan, Tajikistan and Ukraine, the band 2 483.5-2 500 MHz is allocated on a primary basis to the radiolocation service. The radiolocation stations in these countries shall not cause harmful interference to, or claim protection from, stations of the fixed, mobile and mobile-satellite services operating in accordance with the Radio Regulations in the frequency band 2 483.5-2 500 MHz. (WRC-12)

5.399 Except for cases referred to in No. **5.401**, stations of the radiodetermination-satellite service operating in the frequency band 2 483.5-2 500 MHz for which notification information is received by the Bureau after 17 February 2012, and the service area of which includes Armenia, Azerbaijan, Belarus, the Russian Federation, Kazakhstan, Uzbekistan, Kyrgyzstan, Tajikistan and Ukraine, shall not cause harmful interference to, and shall not claim protection from stations of the radiolocation service operating in these countries in accordance with No. **5.398A**. (WRC-12)

5.400 (SUP - WRC-12)

In Angola, Australia, Bangladesh, China, Eritrea, Ethiopia, India, Iran (Islamic Republic of), Lebanon, Liberia, Libya, Madagascar, Mali, Pakistan, Papua New Guinea, Syrian Arab Republic, Dem. Rep. of the Congo, Sudan, Swaziland, Togo and Zambia, the frequency band 2 483.5-2 500 MHz was already allocated on a primary basis to the radiodetermination-satellite service before WRC-12, subject to agreement obtained under No. **9.21** from countries not listed in this provision. Systems in the radiodetermination-satellite service for which complete coordination information has been received by the Radiocommunication Bureau before 18 February 2012 will retain their regulatory status, as of the date of receipt of the coordination request information. (WRC-15)

5.402 The use of the band 2 483.5-2 500 MHz by the mobile-satellite and the radiodetermination-satellite services is subject to the coordination under No. 9.11A. Administrations are urged to take all practicable steps to prevent harmful interference to the radio astronomy service from emissions in the 2 483.5-2 500 MHz band, especially those caused by second-harmonic radiation that would fall into the 4 990-5 000 MHz band allocated to the radio astronomy service worldwide.

5.403 Subject to agreement obtained under No. 9.21, the band 2 520-2 535 MHz may also be used for the mobile-satellite (space-to-Earth), except aeronautical mobile-satellite, service for operation limited to within national boundaries. The provisions of No. 9.11A apply. (WRC-07)



5.404 Additional allocation: in India and Iran (Islamic Republic of), the band 2 500-2 516.5 MHz may also be used for the radiodetermination-satellite service (space-to-Earth) for operation limited to within national boundaries, subject to agreement obtained under No. **9.21**.

5.405 (SUP - WRC-12)

5.406 Not used.

5.407 In the band 2 500-2 520 MHz, the power flux-density at the surface of the Earth from space stations operating in the mobile-satellite (space-to-Earth) service shall not exceed $-152 \, dB(W/(m^2 \, \Box \, 4 \, kHz))$ in Argentina, unless otherwise agreed by the administrations concerned.

5.408 (SUP - WRC-2000)

5.409 (SUP - WRC-07)

5.410 The band 2 500-2 690 MHz may be used for tropospheric scatter systems in Region 1, subject to agreement obtained under No. 9.21. No. 9.21 does not apply to tropospheric scatter links situated entirely outside Region 1. Administrations shall make all practicable efforts to avoid developing new tropospheric scatter systems in this band. When planning new tropospheric scatter radio-relay links in this band, all possible measures shall be taken to avoid directing the antennas of these links towards the geostationary-satellite orbit. (WRC-12)

5.411 (SUP - WRC-07)

5.412 Alternative allocation: in Kyrgyzstan and Turkmenistan, the band 2 500-2 690 MHz is allocated to the fixed and mobile, except aeronautical mobile, services on a primary basis. (WRC-12)

5.413 In the design of systems in the broadcasting-satellite service in the bands between 2 500 MHz and 2 690 MHz, administrations are urged to take all necessary steps to protect the radio astronomy service in the band 2 690-2 700 MHz.

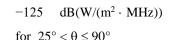
5.414 The allocation of the frequency band 2 500-2 520 MHz to the mobile-satellite service (space-to-Earth) is subject to coordination under No. **9.11A**. (WRC-07)

5.414A In Japan and India, the use of the bands 2 500-2 520 MHz and 2 520-2 535 MHz, under No. **5.403**, by a satellite network in the mobile-satellite service (space-to-Earth) is limited to operation within national boundaries and subject to the application of No. **9.11A**. The following pfd values shall be used as a threshold for coordination under No. **9.11A**, for all conditions and for all methods of modulation, in an area of 1 000 km around the territory of the administration notifying the mobile-satellite service network:

$$-136 \quad dB(W/(m^2 \cdot MHz))$$
 for
$$0^{\circ} \le \theta \le 5^{\circ}$$

$$-136 + 0.55 (\theta -$$

 $dB(W/(m^2 \cdot MHz)) \qquad \qquad \text{for} \quad 5^{\circ} < \theta \le 25^{\circ}$





where θ is the angle of arrival of the incident wave above the horizontal plane, in degrees. Outside this area Table **21-4** of Article **21** shall apply. Furthermore, the coordination thresholds in Table 5-2 of Annex 1 to Appendix **5** of the Radio Regulations (Edition of 2004), in conjunction with the applicable provisions of Articles **9** and **11** associated with No. **9.11A**, shall apply to systems for which complete notification information has been received by the Radicommunication Bureau by 14 November 2007 and that have been brought into use by that date. (WRC-07)

5.415 The use of the bands 2 500-2 690 MHz in Region 2 and 2 500-2 535 MHz and 2 655-2 690 MHz in Region 3 by the fixed-satellite service is limited to national and regional systems, subject to agreement obtained under No. 9.21, giving particular attention to the broadcasting-satellite service in Region 1. (WRC-07)

5.415A Additional allocation: in India and Japan, subject to agreement obtained under No. **9.21**, the band 2 515-2 535 MHz may also be used for the aeronautical mobile-satellite service (space-to-Earth) for operation limited to within their national boundaries. (WRC-2000)

The use of the band 2 520-2 670 MHz by the broadcasting-satellite service is limited to national and regional systems for community reception, subject to agreement obtained under No. **9.21**. The provisions of No. **9.19** shall be applied by administrations in this band in their bilateral and multilateral negotiations. (WRC-07)

5.417 (SUP - WRC-2000)

5.417A (SUP - WRC-15)

5.417B (SUP - WRC-15)

5.417C (SUP - WRC-15)

5.417D (SUP - WRC-15)

Additional allocation: in India, the frequency band 2 535-2 655 MHz is also allocated to the broadcasting-satellite service (sound) and complementary terrestrial broadcasting service on a primary basis. Such use is limited to digital audio broadcasting and is subject to the provisions of Resolution 528 (Rev.WRC-15). The provisions of No. 5.416 and Table 21-4 of Article 21, do not apply to this additional allocation. Use of non-geostationary-satellite systems in the broadcasting-satellite service (sound) is subject to Resolution 539 (Rev.WRC-15). Geostationary broadcasting-satellite service (sound) systems for which complete Appendix 4 coordination information has been received after 1 June 2005 are limited to systems intended for national coverage. The power flux-density at the Earth's surface produced by emissions from a geostationary broadcasting satellite service (sound) space station operating in the frequency band 2 630-2 655 MHz, and for which complete Appendix 4 coordination information has been received after 1 June 2005, shall not exceed the following limits, for all conditions and for all methods of modulation:



for
$$0 \square \le \theta \le 5 \square$$

$$-130 \square dB(W/(m^2 \cdot MHz))$$

$$-130 \square 0.4 (\theta - 5) \square dB(W/(m^2 \cdot MHz))$$
 for $5 \square < \theta \le 25 \square$
$$-122 \square dB(W/(m^2 \cdot MHz))$$
 for $25 \square < \theta \le 90 \square$

where θ is the angle of arrival of the incident wave above the horizontal plane, in degrees. These limits may be exceeded on the territory of any country whose administration has so agreed. As an exception to the limits above, the pfd value of -122 dB(W/(m² · MHz)) shall be used as a threshold for coordination under No. **9.11** in an area of 1 500 km around the territory of the administration notifying the broadcasting-satellite service (sound) system.

In addition, an administration listed in this provision shall not have simultaneously two overlapping frequency assignments, one under this provision and the other under No. **5.416** for systems for which complete Appendix **4** coordination information has been received after 1 June 2005. (WRC-15)

- 5.418A In certain Region 3 countries listed in No. 5.418, use of the band 2 630-2 655 MHz by non-geostationary-satellite systems in the broadcasting-satellite service (sound) for which complete Appendix 4 coordination information, or notification information, has been received after 2 June 2000, is subject to the application of the provisions of No. 9.12A, in respect of geostationary-satellite networks for which complete Appendix 4 coordination information, or notification information, is considered to have been received after 2 June 2000, and No. 22.2 does not apply. No. 22.2 shall continue to apply with respect to geostationary-satellite networks for which complete Appendix 4 coordination information, or notification information, is considered to have been received before 3 June 2000. (WRC-03)
- **5.418B** Use of the band 2 630-2 655 MHz by non-geostationary-satellite systems in the broadcasting-satellite service (sound), pursuant to No. **5.418**, for which complete Appendix **4** coordination information, or notification information, has been received after 2 June 2000, is subject to the application of the provisions of No. **9.12**. (WRC-03)
- **5.418C** Use of the band 2 630-2 655 MHz by geostationary-satellite networks for which complete Appendix **4** coordination information, or notification information, has been received after 2 June 2000 is subject to the application of the provisions of No. **9.13** with respect to non-geostationary-satellite systems in the broadcasting-satellite service (sound), pursuant to No. **5.418** and No. **22.2** does not apply. (WRC-03)
- 5.419 When introducing systems of the mobile-satellite service in the band 2 670-2 690 MHz, administrations shall take all necessary steps to protect the satellite systems operating in this band prior to 3 March 1992. The coordination of mobile-satellite systems in the band shall be in accordance with No. 9.11A. (WRC-07)
- 5.420 The band 2 655-2 670 MHz may also be used for the mobile-satellite (Earth-to-space), except aeronautical mobile-satellite, service for operation limited to within national boundaries, subject to agreement obtained under No. 9.21. The coordination under No. 9.11A applies. (WRC-07)



- **5.420A** (SUP WRC-07)
- **5.421** (SUP WRC-03)
- Additional allocation: in Saudi Arabia, Armenia, Azerbaijan, Bahrain, Belarus, Brunei Darussalam, Congo (Rep. of the), Côte d'Ivoire, Cuba, Djibouti, Egypt, the United Arab Emirates, Eritrea, Ethiopia, Gabon, Georgia, Guinea, Guinea-Bissau, Iran (Islamic Republic of), Iraq, Israel, Jordan, Kuwait, Lebanon, Mauritania, Mongolia, Montenegro, Nigeria, Oman, Pakistan, the Philippines, Qatar, Syrian Arab Republic, Kyrgyzstan, the Dem. Rep. of the Congo, Romania, Somalia, Tajikistan, Tunisia, Turkmenistan, Ukraine and Yemen, the band 2 690-2 700 MHz is also allocated to the fixed and mobile, except aeronautical mobile, services on a primary basis. Such use is limited to equipment in operation by 1 January 1985. (WRC-12)
- 5.423 In the band 2 700-2 900 MHz, ground-based radars used for meteorological purposes are authorized to operate on a basis of equality with stations of the aeronautical radionavigation service.
- **5.424** Additional allocation: in Canada, the band 2 850-2 900 MHz is also allocated to the maritime radionavigation service, on a primary basis, for use by shore-based radars.
- **5.424A** In the band 2 900-3 100 MHz, stations in the radiolocation service shall not cause harmful interference to, nor claim protection from, radar systems in the radionavigation service. (WRC-03)
- 5.425 In the band 2 900-3 100 MHz, the use of the shipborne interrogator-transponder (SIT) system shall be confined to the sub-band 2 930 -2 950 MHz.
- **5.426** The use of the band 2 900-3 100 MHz by the aeronautical radionavigation service is limited to ground-based radars.
- **5.427** In the bands 2 900-3 100 MHz and 9 300-9 500 MHz, the response from radar transponders shall not be capable of being confused with the response from radar beacons (racons) and shall not cause interference to ship or aeronautical radars in the radionavigation service, having regard, however, to No. **4.9**.
- **5.428** *Additional allocation:* in Azerbaijan, Kyrgyzstan and Turkmenistan, the frequency band 3 100-3 300 MHz is also allocated to the radionavigation service on a primary basis. (WRC-15)
- 5.429 Additional allocation: in Saudi Arabia, Bahrain, Bangladesh, Benin, Brunei Darussalam, Cambodia, Cameroon, China, Congo (Rep. of the), Korea (Rep. of), Côte d'Ivoire, Egypt, the United Arab Emirates, India, Indonesia, Iran (Islamic Republic of), Iraq, Israel, Japan, Jordan, Kenya, Kuwait, Lebanon, Libya, Malaysia, Oman, Uganda, Pakistan, Qatar, the Syrian Arab Republic, the Dem. Rep. of the Congo, the Dem. People's Rep. of Korea, Sudan and Yemen, the frequency band 3 300-3 400 MHz is also allocated to the fixed and mobile services on a primary basis. The countries bordering the Mediterranean shall not claim protection for their fixed and mobile services from the radiolocation service. (WRC-15)



5.429A Additional allocation: in Angola, Benin, Botswana, Burkina Faso, Burundi, Ghana, Guinea, Guinea-Bissau, Lesotho, Liberia, Malawi, Mauritania, Mozambique, Namibia, Niger, Nigeria, Rwanda, Sudan, South Sudan, South Africa, Swaziland, Tanzania, Chad, Togo, Zambia and Zimbabwe, the frequency band 3 300-3 400 MHz is allocated to the mobile, except aeronautical mobile, service on a primary basis. Stations in the mobile service operating in the frequency band 3 300-3 400 MHz shall not cause harmful interference to, or claim protection from, stations operating in the radiolocation service. (WRC-15)

In the following countries of Region 1 south of 30° parallel north: Angola, Benin, Botswana, Burkina Faso, Burundi, Cameroon, Congo (Rep. of the), Côte d'Ivoire, Egypt, Ghana, Guinea, Guinea-Bissau, Kenya, Lesotho, Liberia, Malawi, Mauritania, Mozambique, Namibia, Niger, Nigeria, Uganda, the Dem. Rep. of the Congo, Rwanda, Sudan, South Sudan, South Africa, Swaziland, Tanzania, Chad, Togo, Zambia and Zimbabwe, the frequency band 3 300-3 400 MHz is identified for the implementation of International Mobile Telecommunications (IMT). The use of this frequency band shall be in accordance with Resolution 223 (Rev.WRC-15). The use of the frequency band 3 300-3 400 MHz by IMT stations in the mobile service shall not cause harmful interference to, or claim protection from, systems in the radiolocation service, and administrations wishing to implement IMT shall obtain the agreement of neighbouring countries to protect operations within the radiolocation service. This identification does not preclude the use of this frequency band by any application of the services to which it is allocated and does not establish priority in the Radio Regulations. (WRC-15)

5.429C Different category of service: in Argentina, Brazil, Colombia, Costa Rica, Ecuador, Guatemala, Mexico, Paraguay and Uruguay, the frequency band 3 300-3 400 MHz is allocated to the mobile, except aeronautical mobile, service on a primary basis. In Argentina, Brazil, Guatemala, Mexico and Paraguay, the frequency band 3 300-3 400 MHz is also allocated to the fixed service on a primary basis. Stations in the fixed and mobile services operating in the frequency band 3 300-3 400 MHz shall not cause harmful interference to, or claim protection from, stations operating in the radiolocation service. (WRC-15)

In the following countries in Region 2: Argentina, Colombia, Costa Rica, Ecuador, Mexico and Uruguay, the use of the frequency band 3 300-3 400 MHz is identified for the implementation of International Mobile Telecommunications (IMT). Such use shall be in accordance with Resolution 223 (Rev.WRC-15). This use in Argentina and Uruguay is subject to the application of No. 9.21. The use of the frequency band 3 300-3 400 MHz by IMT stations in the mobile service shall not cause harmful interference to, or claim protection from, systems in the radiolocation service, and administrations wishing to implement IMT shall obtain the agreement of neighbouring countries to protect operations within the radiolocation service. This identification does not preclude the use of this frequency band by any application of the services to which it is allocated and does not establish priority in the Radio Regulations. (WRC-15)

5.429E Additional allocation: in Papua New Guinea, the frequency band 3 300-3 400 MHz is allocated to the mobile, except aeronautical mobile, service on a primary basis. Stations in the mobile service operating in the frequency band 3 300-3 400 MHz shall not cause harmful interference to, or claim protection from, stations operating in the radiolocation service. (WRC-15)



5.429F In the following countries in Region 3: Cambodia, India, Lao P.D.R., Pakistan, the Philippines and Viet Nam, the use of the frequency band 3 300-3 400 MHz is identified for the implementation of International Mobile Telecommunications (IMT). Such use shall be in accordance with Resolution 223 (Rev.WRC-15). The use of the frequency band 3 300-3 400 MHz by IMT stations in the mobile service shall not cause harmful interference to, or claim protection from, systems in the radiolocation service. Before an administration brings into use a base or mobile station of an IMT system in this frequency band, it shall seek agreement under No. 9.21 with neighbouring countries to protect the radiolocation service. This identification does not preclude the use of this frequency band by any application of the services to which it is allocated and does not establish priority in the Radio Regulations. (WRC-15)

5.430 Additional allocation: in Azerbaijan, Kyrgyzstan and Turkmenistan, the frequency band 3 300-3 400 MHz is also allocated to the radionavigation service on a primary basis. (WRC-15)

5.430A The allocation of the frequency band 3 400-3 600 MHz to the mobile, except aeronautical mobile, service is subject to agreement obtained under No. 9.21. This frequency band is identified for International Mobile Telecommunications (IMT). This identification does not preclude the use of this frequency band by any application of the services to which it is allocated and does not establish priority in the Radio Regulations. The provisions of Nos. 9.17 and 9.18 shall also apply in the coordination phase. Before an administration brings into use a (base or mobile) station of the mobile service in this frequency band, it shall ensure that the power flux-density (pfd) produced at 3 m above ground does not exceed $-154.5 \, dB(W/(m^2 \cdot 4 \, kHz))$ for more than 20% of time at the border of the territory of any other administration. This limit may be exceeded on the territory of any country whose administration has so agreed. In order to ensure that the pfd limit at the border of the territory of any other administration is met, the calculations and verification shall be made, taking into account all relevant information, with the mutual agreement of both administrations (the administration responsible for the terrestrial station and the administration responsible for the earth station) and with the assistance of the Bureau if so requested. In case of disagreement, calculation and verification of the pfd shall be made by the Bureau, taking into account the information referred to above. Stations of the mobile service in the frequency band 3 400-3 600 MHz shall not claim more protection from space stations than that provided in Table 21-4 of the Radio Regulations (Edition of 2004). (WRC-15)

5.431 Additional allocation: in Germany and Israel, the frequency band 3 400-3 475 MHz is also allocated to the amateur service on a secondary basis. (WRC-15)

5.431A In Region 2, the allocation of the frequency band 3 400-3 500 MHz to the mobile, except aeronautical mobile, service on a primary basis is subject to agreement obtained under No. **9.21**. (WRC-15)

5.431B In Region 2, the frequency band 3 400-3 600 MHz is identified for use by administrations wishing to implement International Mobile Telecommunications (IMT). This identification does not preclude the use of this frequency band by any application of the services to which it is allocated and does not establish priority in the Radio Regulations. At the stage of coordination the provisions of Nos. **9.17** and **9.18** also apply. Before an administration brings into use a base or mobile station of an IMT system, it shall seek



agreement under No. 9.21 with other administrations and ensure that the power flux-density (pfd) produced at 3 m above ground does not exceed -154.5 dB(W/(m² · 4 kHz)) for more than 20% of time at the border of the territory of any other administration. This limit may be exceeded on the territory of any country whose administration has so agreed. In order to ensure that the pfd limit at the border of the territory of any other administration is met, the calculations and verification shall be made, taking into account all relevant information, with the mutual agreement of both administrations (the administration responsible for the terrestrial station and the administration responsible for the earth station), with the assistance of the Bureau if so requested. In case of disagreement, the calculation and verification of the pfd shall be made by the Bureau, taking into account the information referred to above. Stations of the mobile service, including IMT systems, in the frequency band 3 400-3 600 MHz shall not claim more protection from space stations than that provided in Table 21-4 of the Radio Regulations (Edition of 2004). (WRC-15)

5.432 Different category of service: in Korea (Rep. of), Japan and Pakistan, the allocation of the band 3 400-3 500 MHz to the mobile, except aeronautical mobile, service is on a primary basis (see No. **5.33**). (WRC-2000)

5.432A In Korea (Rep. of), Japan and Pakistan, the band 3 400-3 500 MHz is identified for International Mobile Telecommunications (IMT). This identification does not preclude the use of this band by any application of the services to which it is allocated and does not establish priority in the Radio Regulations. At the stage of coordination the provisions of Nos. 9.17 and 9.18 also apply. Before an administration brings into use a (base or mobile) station of the mobile service in this band it shall ensure that the power flux-density (pfd) produced at 3 m above ground does not exceed -154.5 dB(W/(m² · 4 kHz)) for more than 20% of time at the border of the territory of any other administration. This limit may be exceeded on the territory of any country whose administration has so agreed. In order to ensure that the pfd limit at the border of the territory of any other administration is met, the calculations and verification shall be made, taking into account all relevant information, with the mutual agreement of both administrations (the administration responsible for the terrestrial station and the administration responsible for the earth station), with the assistance of the Bureau if so requested. In case of disagreement, the calculation and verification of the pfd shall be made by the Bureau, taking into account the information referred to above. Stations of the mobile service in the band 3 400-3 500 MHz shall not claim more protection from space stations than that provided in Table **21-4** of the Radio Regulations (Edition of 2004). (WRC-07)

5.432B Different category of service: in Australia, Bangladesh, China, French overseas communities of Region 3, India, Iran (Islamic Republic of), New Zealand, the Philippines and Singapore, the frequency band 3 400-3 500 MHz is allocated to the mobile, except aeronautical mobile, service on a primary basis, subject to agreement obtained under No. 9.21 with other administrations and is identified for International Mobile Telecommunications (IMT). This identification does not preclude the use of this frequency band by any application of the services to which it is allocated and does not establish priority in the Radio Regulations. At the stage of coordination the provisions of Nos. 9.17 and 9.18 also apply. Before an administration brings into use a (base or mobile) station of the mobile service in this frequency band it shall ensure that the power flux-density (pfd) produced at 3 m above ground does not exceed -154.5 dB(W/(m² · 4 kHz)) for more than 20% of time at the border of the territory of any other administration. This limit may be exceeded on the territory of any country whose administration has so agreed. In order to ensure that the pfd limit at the border



of the territory of any other administration is met, the calculations and verification shall be made, taking into account all relevant information, with the mutual agreement of both administrations (the administration responsible for the terrestrial station and the administration responsible for the earth station), with the assistance of the Bureau if so requested. In case of disagreement, the calculation and verification of the pfd shall be made by the Bureau, taking into account the information referred to above. Stations of the mobile service in the frequency band 3 400-3 500 MHz shall not claim more protection from space stations than that provided in Table 21-4 of the Radio Regulations (Edition of 2004). (WRC-15)

In Regions 2 and 3, in the band 3 400-3 600 MHz the radiolocation service is allocated on a primary basis. However, all administrations operating radiolocation systems in this band are urged to cease operations by 1985. Thereafter, administrations shall take all practicable steps to protect the fixed-satellite service and coordination requirements shall not be imposed on the fixed-satellite service.

5.433A In Australia, Bangladesh, China, French overseas communities of Region 3, Korea (Rep. of), India, Iran (Islamic Republic of), Japan, New Zealand, Pakistan and the Philippines, the frequency band 3 500-3 600 MHz is identified for International Mobile Telecommunications (IMT). This identification does not preclude the use of this frequency band by any application of the services to which it is allocated and does not establish priority in the Radio Regulations. At the stage of coordination the provisions of Nos. 9.17 and 9.18 also apply. Before an administration brings into use a (base or mobile) station of the mobile service in this frequency band it shall ensure that the power flux-density (pfd) produced at 3 m above ground does not exceed $-154.5 \text{ dB}(\text{W/(m}^2 \cdot 4 \text{ kHz}))$ for more than 20% of time at the border of the territory of any other administration. This limit may be exceeded on the territory of any country whose administration has so agreed. In order to ensure that the pfd limit at the border of the territory of any other administration is met, the calculations and verification shall be made, taking into account all relevant information, with the mutual agreement of both administrations (the administration responsible for the terrestrial station and the administration responsible for the earth station), with the assistance of the Bureau if so requested. In case of disagreement, the calculation and verification of the pfd shall be made by the Bureau, taking into account the information referred to above. Stations of the mobile service in the frequency band 3 500-3 600 MHz shall not claim more protection from space stations than that provided in Table 21-4 of the Radio Regulations (Edition of 2004). (WRC-15)

In Canada, Colombia, Costa Rica and the United States, the frequency band 3 600-3 700 MHz, or portions thereof, is identified for use by these administrations wishing to implement International Mobile Telecommunications (IMT). This identification does not preclude the use of this frequency band by any application of the services to which it is allocated and does not establish priority in the Radio Regulations. At the stage of coordination the provisions of Nos. **9.17** and **9.18** also apply. Before an administration brings into use a base or mobile station of an IMT system, it shall seek agreement under No. **9.21** with other administrations and ensure that the power flux-density (pfd) produced at 3 m above ground does not exceed $-154.5 \, \mathrm{dB}(\mathrm{W/(m^2 \cdot 4 \, kHz)})$ for more than 20% of time at the border of the territory of any other administration. This limit may be exceeded on the territory of any country whose administration has so agreed. In order to ensure that the pfd limit at the border of the territory of any other administration is met, the calculations and verification shall be made, taking into account all relevant information, with the mutual agreement of both administrations (the administration responsible for the terrestrial station and the



administration responsible for the earth station), with the assistance of the Bureau if so requested. In case of disagreement, the calculation and verification of the pfd shall be made by the Bureau, taking into account the information referred to above. Stations of the mobile service, including IMT systems, in the frequency band 3 600-3 700 MHz shall not claim more protection from space stations than that provided in Table **21-4** of the Radio Regulations (Edition of 2004). (WRC-15)

- 5.435 In Japan, in the band 3 620-3 700 MHz, the radiolocation service is excluded.
- **5.436** Use of the frequency band 4 200-4 400 MHz by stations in the aeronautical mobile (R) service is reserved exclusively for wireless avionics intra-communication systems that operate in accordance with recognized international aeronautical standards. Such use shall be in accordance with Resolution **424** (WRC-15). (WRC-15)
- 5.437 Passive sensing in the Earth exploration-satellite and space research services may be authorized in the frequency band 4 200-4 400 MHz on a secondary basis. (WRC-15)
- **5.438** Use of the frequency band 4 200-4 400 MHz by the aeronautical radionavigation service is reserved exclusively for radio altimeters installed on board aircraft and for the associated transponders on the ground. (WRC-15)
- **5.439** Additional allocation: in Iran (Islamic Republic of), the band 4 200-4 400 MHz is also allocated to the fixed service on a secondary basis. (WRC-12)
- 5.440 The standard frequency and time signal-satellite service may be authorized to use the frequency 4 202 MHz for space-to-Earth transmissions and the frequency 6 427 MHz for Earth-to-space transmissions. Such transmissions shall be confined within the limits of \Box 2 MHz of these frequencies, subject to agreement obtained under No. 9.21.
- 5.440A In Region 2 (except Brazil, Cuba, French overseas departments and communities, Guatemala, Paraguay, Uruguay and Venezuela), and in Australia, the band 4 400-4 940 MHz may be used for aeronautical mobile telemetry for flight testing by aircraft stations (see No. 1.83). Such use shall be in accordance with Resolution 416 (WRC-07) and shall not cause harmful interference to, nor claim protection from, the fixed-satellite and fixed services. Any such use does not preclude the use of this band by other mobile service applications or by other services to which this band is allocated on a co-primary basis and does not establish priority in the Radio Regulations. (WRC-07)
- 5.441 The use of the bands 4 500-4 800 MHz (space-to-Earth), 6 725-7 025 MHz (Earth-to-space) by the fixed-satellite service shall be in accordance with the provisions of Appendix 30B. The use of the bands 10.7-10.95 GHz (space-to-Earth), 11.2-11.45 GHz (space-to-Earth) and 12.75-13.25 GHz (Earth-to-space) by geostationary-satellite systems in the fixed-satellite service shall be in accordance with the provisions of Appendix 30B. The use of the bands 10.7-10.95 GHz (space-to-Earth), 11.2-11.45 GHz (space-to-Earth) and 12.75-13.25 GHz (Earth-to-space) by a non-geostationary-satellite system in the fixed-satellite service is subject to application of the provisions of No. 9.12 for coordination with other non-geostationary-satellite systems in the fixed-satellite



service shall not claim protection from geostationary-satellite networks in the fixed-satellite service operating in accordance with the Radio Regulations, irrespective of the dates of receipt by the Bureau of the complete coordination or notification information, as appropriate, for the non-geostationary-satellite systems in the fixed-satellite service and of the complete coordination or notification information, as appropriate, for the geostationary-satellite networks, and No. **5.43A** does not apply. Non-geostationary-satellite systems in the fixed-satellite service in the above bands shall be operated in such a way that any unacceptable interference that may occur during their operation shall be rapidly eliminated. (WRC-2000)

5.441A In Uruguay, the frequency band 4 800-4 900 MHz, or portions thereof, is identified for the implementation of International Mobile Telecommunications (IMT). This identification does not preclude the use of this frequency band by any application of the services to which it is allocated and does not establish priority in the Radio Regulations. The use of this frequency band for the implementation of IMT is subject to agreement obtained with neighbouring countries, and IMT stations shall not claim protection from stations of other applications of the mobile service. Such use shall be in accordance with Resolution 223 (Rev.WRC-15). (WRC-15)

5.441B In Cambodia, Lao P.D.R. and Viet Nam, the frequency band 4 800-4 990 MHz, or portions thereof, is identified for use by administrations wishing to implement International Mobile Telecommunications (IMT). This identification does not preclude the use of this frequency band by any application of the services to which it is allocated and does not establish priority in the Radio Regulations. The use of this frequency band for the implementation of IMT is subject to agreement obtained under No. 9.21 with concerned administrations, and IMT stations shall not claim protection from stations of other applications of the mobile service. In addition, before an administration brings into use an IMT station in the mobile service, it shall ensure that the power flux-density produced by this station does not exceed –155 dB(W/(m²·1 MHz)) produced up to 19 km above sea level at 20 km from the coast, defined as the low-water mark, as officially recognized by the coastal State. This criterion is subject to review at WRC-19. See Resolution 223 (Rev.WRC-15). This identification shall be effective after WRC-19. (WRC-15)

In the frequency bands 4 825-4 835 MHz and 4 950-4 990 MHz, the allocation to the mobile service is restricted to the mobile, except aeronautical mobile, service. In Region 2 (except Brazil, Cuba, Guatemala, Mexico, Paraguay, Uruguay and Venezuela), and in Australia, the frequency band 4 825-4 835 MHz is also allocated to the aeronautical mobile service, limited to aeronautical mobile telemetry for flight testing by aircraft stations. Such use shall be in accordance with Resolution 416 (WRC-07) and shall not cause harmful interference to the fixed service. (WRC-15)

5.443 Different category of service: in Argentina, Australia and Canada, the allocation of the bands 4 825-4 835 MHz and 4 950-4 990 MHz to the radio astronomy service is on a primary basis (see No. **5.33**).

5.443A (SUP - WRC-03)

5.443AA In the frequency bands 5 000-5 030 MHz and 5 091-5 150 MHz, the aeronautical mobile-satellite (R) service is subject to agreement obtained under No. **9.21**. The use of these bands by the aeronautical mobile-satellite (R) service is limited to internationally standardized aeronautical systems. (WRC-12)



5.443B In order not to cause harmful interference to the microwave landing system operating above 5 030 MHz, the aggregate power flux-density produced at the Earth's surface in the frequency band 5 030-5 150 MHz by all the space stations within any radionavigation-satellite service system (space-to-Earth) operating in the frequency band 5 010-5 030 MHz shall not exceed -124.5 dB(W/m²) in a 150 kHz band. In order not to cause harmful interference to the radio astronomy service in the frequency band 4 990-5 000 MHz, radionavigation-satellite service systems operating in the frequency band 5 010-5 030 MHz shall comply with the limits in the frequency band 4 990-5 000 MHz defined in Resolution 741 (Rev.WRC-15). (WRC-15)

5.443C The use of the frequency band 5 030-5 091 MHz by the aeronautical mobile (R) service is limited to internationally standardized aeronautical systems. Unwanted emissions from the aeronautical mobile (R) service in the frequency band 5 030-5 091 MHz shall be limited to protect RNSS system downlinks in the adjacent 5 010-5 030 MHz band. Until such time that an appropriate value is established in a relevant ITU-R Recommendation, the e.i.r.p. density limit of -75 dBW/MHz in the frequency band 5 010-5 030 MHz for any AM(R)S station unwanted emission should be used. (WRC-12)

5.443D In the frequency band 5 030-5 091 MHz, the aeronautical mobile-satellite (R) service is subject to coordination under No. **9.11A**. The use of this frequency band by the aeronautical mobile-satellite (R) service is limited to internationally standardized aeronautical systems. (WRC-12)

5.444 The frequency band 5 030-5 150 MHz is to be used for the operation of the international standard system (microwave landing system) for precision approach and landing. In the frequency band 5 030-5 091 MHz, the requirements of this system shall have priority over other uses of this frequency band. For the use of the frequency band 5 091-5 150 MHz, No. 5.444A and Resolution 114 (Rev.WRC-15) apply. (WRC-15)

5.444A The use of the allocation to the fixed-satellite service (Earth-to-space) in the frequency band 5 091-5 150 MHz is limited to feeder links of non-geostationary satellite systems in the mobile-satellite service and is subject to coordination under No. 9.11A. The use of the frequency band 5 091-5 150 MHz by feeder links of non-geostationary satellite systems in the mobile-satellite service shall be subject to application of Resolution 114 (Rev.WRC-15). Moreover, to ensure that the aeronautical radionavigation service is protected from harmful interference, coordination is required for feeder-link earth stations of the non-geostationary satellite systems in the mobile-satellite service which are separated by less than 450 km from the territory of an administration operating ground stations in the aeronautical radionavigation service. (WRC-15)

5.444B The use of the frequency band 5 091-5 150 MHz by the aeronautical mobile service is limited to:

systems operating in the aeronautical mobile (R) service and in accordance with international aeronautical standards, limited to surface applications at airports. Such use shall be in accordance with Resolution 748 (Rev.WRC-15);



aeronautical telemetry transmissions from aircraft stations (see No. **1.83**) in accordance with Resolution **418** (**Rev.WRC-15**). (WRC-15)

5.445 Not used.

5.446 Additional allocation: in the countries listed in No. 5.369, the frequency band 5 150-5 216 MHz is also allocated to the radiodetermination-satellite service (space-to-Earth) on a primary basis, subject to agreement obtained under No. 9.21. In Region 2 (except in Mexico), the frequency band is also allocated to the radiodetermination-satellite service (space-to-Earth) on a primary basis. In Regions 1 and 3, except those countries listed in No. 5.369 and Bangladesh, the frequency band is also allocated to the radiodetermination-satellite service (space-to-Earth) on a secondary basis. The use by the radiodetermination-satellite service is limited to feeder links in conjunction with the radiodetermination-satellite service operating in the frequency bands 1 610-1 626.5 MHz and/or 2 483.5-2 500 MHz. The total power flux-density at the Earth's surface shall in no case exceed –159 dB(W/m²) in any 4 kHz band for all angles of arrival. (WRC-15)

5.446A The use of the bands 5 150-5 350 MHz and 5 470-5 725 MHz by the stations in the mobile, except aeronautical mobile, service shall be in accordance with Resolution **229** (**Rev.WRC-12**). (WRC-12)

5.446B In the band 5 150-5 250 MHz, stations in the mobile service shall not claim protection from earth stations in the fixed-satellite service. No. **5.43A** does not apply to the mobile service with respect to fixed-satellite service earth stations. (WRC-03)

5.446C Additional allocation: in Region 1 (except in Algeria, Saudi Arabia, Bahrain, Egypt, United Arab Emirates, Jordan, **Kuwait**, Lebanon, Morocco, Oman, Qatar, Syrian Arab Republic, Sudan, South Sudan and Tunisia) and in Brazil, the band 5 150-5 250 MHz is also allocated to the aeronautical mobile service on a primary basis, limited to aeronautical telemetry transmissions from aircraft stations (see No. **1.83**), in accordance with Resolution **418** (**Rev.WRC-12**)*. These stations shall not claim protection from other stations operating in accordance with Article **5**. No. **5.43A** does not apply. (WRC-12)

Additional allocation: in Côte d'Ivoire, Egypt, Israel, Lebanon, the Syrian Arab Republic and Tunisia, the band 5 150-5 250 MHz is also allocated to the mobile service, on a primary basis, subject to agreement obtained under No. **9.21**. In this case, the provisions of Resolution **229** (**Rev.WRC-12**) do not apply. (WRC-12)

5.447A The allocation to the fixed-satellite service (Earth-to-space) in the band 5 150-5 250 MHz is limited to feeder links of non-geostationary-satellite systems in the mobile-satellite service and is subject to coordination under No. **9.11A**.

5.447B Additional allocation: the band 5 150-5 216 MHz is also allocated to the fixed-satellite service (space-to-Earth) on a primary basis. This allocation is limited to feeder links of non-geostationary-satellite systems in the mobile-satellite service and is subject to provisions of No. **9.11A**. The power flux-density at the Earth's surface produced by space stations of the fixed-satellite service operating in the space-to-Earth



direction in the band 5 150-5 216 MHz shall in no case exceed -164 dB(W/m²) in any 4 kHz band for all angles of arrival.

5.447C Administrations responsible for fixed-satellite service networks in the band 5 150-5 250 MHz operated under Nos. **5.447A** and **5.447B** shall coordinate on an equal basis in accordance with No. **9.11A** with administrations responsible for non-geostationary-satellite networks operated under No. **5.446** and brought into use prior to 17 November 1995. Satellite networks operated under No. **5.446** brought into use after 17 November 1995 shall not claim protection from, and shall not cause harmful interference to, stations of the fixed-satellite service operated under Nos. **5.447A** and **5.447B**.

5.447D The allocation of the band 5 250-5 255 MHz to the space research service on a primary basis is limited to active spaceborne sensors. Other uses of the band by the space research service are on a secondary basis. (WRC-97)

5.447E Additional allocation: The frequency band 5 250-5 350 MHz is also allocated to the fixed service on a primary basis in the following countries in Region 3: Australia, Korea (Rep. of), India, Indonesia, Iran (Islamic Republic of), Japan, Malaysia, Papua New Guinea, the Philippines, Dem. People's Rep. of Korea, Sri Lanka, Thailand and Viet Nam. The use of this frequency band by the fixed service is intended for the implementation of fixed wireless access systems and shall comply with Recommendation ITU-R F.1613-0. In addition, the fixed service shall not claim protection from the radiodetermination, Earth exploration-satellite (active) and space research (active) services, but the provisions of No. 5.43A do not apply to the fixed service with respect to the Earth exploration-satellite (active) and space research (active) services. After implementation of fixed wireless access systems in the fixed service with protection for the existing radiodetermination systems, no more stringent constraints should be imposed on the fixed wireless access systems by future radiodetermination implementations. (WRC-15)

5.447F In the frequency band 5 250-5 350 MHz, stations in the mobile service shall not claim protection from the radiolocation service, the Earth exploration-satellite service (active) and the space research service (active). These services shall not impose on the mobile service more stringent protection criteria, based on system characteristics and interference criteria, than those stated in Recommendations ITU-R M.1638-0 and ITU-R RS.1632-0. (WRC-15)

5.448 *Additional allocation:* in Azerbaijan, Kyrgyzstan, Romania and Turkmenistan, the band 5 250-5 350 MHz is also allocated to the radionavigation service on a primary basis. (WRC-12)

5.448A The Earth exploration-satellite (active) and space research (active) services in the frequency band 5 250-5 350 MHz shall not claim protection from the radiolocation service. No. **5.43A** does not apply. (WRC-03)

5.448B The Earth exploration-satellite service (active) operating in the band 5 350-5 570 MHz and space research service (active) operating in the band 5 460-5 570 MHz shall not cause harmful interference to the aeronautical radionavigation service in the band 5 350-5 460 MHz, the radionavigation service in the band 5 460-5 470 MHz and the maritime radionavigation service in the band 5 470-5 570 MHz. (WRC-03)



- **5.448C** The space research service (active) operating in the band 5 350-5 460 MHz shall not cause harmful interference to nor claim protection from other services to which this band is allocated. (WRC-03)
- **5.448D** In the frequency band 5 350-5 470 MHz, stations in the radiolocation service shall not cause harmful interference to, nor claim protection from, radar systems in the aeronautical radionavigation service operating in accordance with No. **5.449**. (WRC-03)
- **5.449** The use of the band 5 350-5 470 MHz by the aeronautical radionavigation service is limited to airborne radars and associated airborne beacons.
- **5.450** Additional allocation: in Austria, Azerbaijan, Iran (Islamic Republic of), Kyrgyzstan, Romania, Turkmenistan and Ukraine, the band 5 470-5 650 MHz is also allocated to the aeronautical radionavigation service on a primary basis. (WRC-12)
- **5.450A** In the frequency band 5 470-5 725 MHz, stations in the mobile service shall not claim protection from radiodetermination services. Radiodetermination services shall not impose on the mobile service more stringent protection criteria, based on system characteristics and interference criteria, than those stated in Recommendation ITU-R M.1638-0. (WRC-15)
- 5.450B In the frequency band 5 470-5 650 MHz, stations in the radiolocation service, except ground-based radars used for meteorological purposes in the band 5 600-5 650 MHz, shall not cause harmful interference to, nor claim protection from, radar systems in the maritime radionavigation service. (WRC-03)
- **5.451** *Additional allocation:* in the United Kingdom, the band 5 470-5 850 MHz is also allocated to the land mobile service on a secondary basis. The power limits specified in Nos. **21.2**, **21.3**, **21.4** and **21.5** shall apply in the band 5 725-5 850 MHz.
- **5.452** Between 5 600 MHz and 5 650 MHz, ground-based radars used for meteorological purposes are authorized to operate on a basis of equality with stations of the maritime radionavigation service.
- 5.453 Additional allocation: in Saudi Arabia, Bahrain, Bangladesh, Brunei Darussalam, Cameroon, China, Congo (Rep. of the), Korea (Rep. of), Côte d'Ivoire, Djibouti, Egypt, the United Arab Emirates, Gabon, Guinea, Equatorial Guinea, India, Indonesia, Iran (Islamic Republic of), Iraq, Israel, Japan, Jordan, Kenya, Kuwait, Lebanon, Libya, Madagascar, Malaysia, Niger, Nigeria, Oman, Uganda, Pakistan, the Philippines, Qatar, the Syrian Arab Republic, the Dem. People's Rep. of Korea, Singapore, Sri Lanka, Swaziland, Tanzania, Chad, Thailand, Togo, Viet Nam and Yemen, the band 5 650-5 850 MHz is also allocated to the fixed and mobile services on a primary basis. In this case, the provisions of Resolution 229 (Rev.WRC-12) do not apply. (WRC-12)
- 5.454 Different category of service: in Azerbaijan, the Russian Federation, Georgia, Kyrgyzstan, Tajikistan and Turkmenistan, the allocation of the band 5 670-5 725 MHz to the space research service is on a primary basis (see No. 5.33). (WRC-12)



5.455 *Additional allocation:* in Armenia, Azerbaijan, Belarus, Cuba, the Russian Federation, Georgia, Hungary, Kazakhstan, Moldova, Mongolia, Uzbekistan, Kyrgyzstan, Tajikistan, Turkmenistan and Ukraine, the band 5 670-5 850 MHz is also allocated to the fixed service on a primary basis. (WRC-07)

5.456 (SUP - WRC-15)

In Australia, Burkina Faso, Cote d'Ivoire, Mali and Nigeria, the allocation to the fixed service in the bands 6 440-6 520 MHz (HAPS-to-ground direction) and 6 560-6 640 MHz (ground-to-HAPS direction) may also be used by gateway links for high-altitude platform stations (HAPS) within the territory of these countries. Such use is limited to operation in HAPS gateway links and shall not cause harmful interference to, and shall not claim protection from, existing services, and shall be in compliance with Resolution 150 (WRC-12). Existing services shall not be constrained in future development by HAPS gateway links. The use of HAPS gateway links in these bands requires explicit agreement with other administrations whose territories are located within 1 000 kilometres from the border of an administration intending to use the HAPS gateway links. (WRC-12)

5.457A In the frequency bands 5 925-6 425 MHz and 14-14.5 GHz, earth stations located on board vessels may communicate with space stations of the fixed-satellite service. Such use shall be in accordance with Resolution 902 (WRC-03). In the frequency band 5 925-6 425 MHz, earth stations located on board vessels and communicating with space stations of the fixed-satellite service may employ transmit antennas with minimum diameter of 1.2 m and operate without prior agreement of any administration if located at least 330 km away from the low-water mark as officially recognized by the coastal State. All other provisions of Resolution 902 (WRC-03) shall apply. (WRC-15)

5.457B In the frequency bands 5 925-6 425 MHz and 14-14.5 GHz, earth stations located on board vessels may operate with the characteristics and under the conditions contained in Resolution 902 (WRC-03) in Algeria, Saudi Arabia, Bahrain, Comoros, Djibouti, Egypt, United Arab Emirates, Jordan, Kuwait, Libya, Morocco, Mauritania, Oman, Qatar, the Syrian Arab Republic, Sudan, Tunisia and Yemen, in the maritime mobile-satellite service on a secondary basis. Such use shall be in accordance with Resolution 902 (WRC-03). (WRC-15)

5.457C In Region 2 (except Brazil, Cuba, French overseas departments and communities, Guatemala, Mexico, Paraguay, Uruguay and Venezuela), the frequency band 5 925-6 700 MHz may be used for aeronautical mobile telemetry for flight testing by aircraft stations (see No. 1.83). Such use shall be in accordance with Resolution 416 (WRC-07) and shall not cause harmful interference to, or claim protection from, the fixed-satellite and fixed services. Any such use does not preclude the use of this frequency band by other mobile service applications or by other services to which this frequency band is allocated on a coprimary basis and does not establish priority in the Radio Regulations. (WRC-15)

5.458 In the band 6 425-7 075 MHz, passive microwave sensor measurements are carried out over the oceans. In the band 7 075-7 250 MHz, passive microwave sensor measurements are carried out. Administrations should bear in mind the needs of the Earth exploration-satellite (passive) and space research (passive) services in their future planning of the bands 6 425-7 075 MHz and 7 075-7 250 MHz.



5.458A In making assignments in the band 6 700-7 075 MHz to space stations of the fixed-satellite service, administrations are urged to take all practicable steps to protect spectral line observations of the radio astronomy service in the band 6 650-6 675.2 MHz from harmful interference from unwanted emissions.

5.458B The space-to-Earth allocation to the fixed-satellite service in the band 6 700-7 075 MHz is limited to feeder links for non-geostationary satellite systems of the mobile-satellite service and is subject to coordination under No. **9.11A**. The use of the band 6 700-7 075 MHz (space-to-Earth) by feeder links for non-geostationary satellite systems in the mobile-satellite service is not subject to No. **22.2**.

5.458C (SUP - WRC-15)

Additional allocation: in the Russian Federation, the frequency bands 7 100-7 155 MHz and 7 190-7 235 MHz are also allocated to the space operation service (Earth-to-space) on a primary basis, subject to agreement obtained under No. **9.21**. In the frequency band 7 190-7 235 MHz, with respect to the Earth exploration-satellite service (Earth-to-space), No. **9.21** does not apply. (WRC-15)

5.460 No emissions from space research service (Earth-to-space) systems intended for deep space shall be effected in the frequency band 7 190-7 235 MHz. Geostationary satellites in the space research service operating in the frequency band 7 190-7 235 MHz shall not claim protection from existing and future stations of the fixed and mobile services and No. 5.43A does not apply. (WRC-15)

The use of the frequency band 7 190-7 250 MHz (Earth-to-space) by the Earth exploration-satellite service shall be limited to tracking, telemetry and command for the operation of spacecraft. Space stations operating in the Earth exploration-satellite service (Earth-to-space) in the frequency band 7 190-7 250 MHz shall not claim protection from existing and future stations in the fixed and mobile services, and No. 5.43A does not apply. No. 9.17 applies. Additionally, to ensure protection of the existing and future deployment of fixed and mobile services, the location of earth stations supporting spacecraft in the Earth exploration-satellite service in non-geostationary orbits or geostationary orbit shall maintain a separation distance of at least 10 km and 50 km, respectively, from the respective border(s) of neighbouring countries, unless a shorter distance is otherwise agreed between the corresponding administrations. (WRC-15)

5.460B Space stations on the geostationary orbit operating in the Earth exploration-satellite service (Earth-to-space) in the frequency band 7 190-7 235 MHz shall not claim protection from existing and future stations of the space research service, and No. **5.43A** does not apply. (WRC-15)

5.461 *Additional allocation:* the bands 7 250-7 375 MHz (space-to-Earth) and 7 900-8 025 MHz (Earth-to-space) are also allocated to the mobile-satellite service on a primary basis, subject to agreement obtained under No. **9.21**.

5.461A The use of the band 7 450-7 550 MHz by the meteorological-satellite service (space-to-Earth) is limited to geostationary-satellite systems. Non-geostationary meteorological-satellite systems in this band notified before 30 November 1997 may continue to operate on a primary basis until the end of their lifetime. (WRC-97)



5.461AA The use of the frequency band 7 375-7 750 MHz by the maritime mobile-satellite service is limited to geostationary-satellite networks. (WRC-15)

5.461AB In the frequency band 7 375-7 750 MHz, earth stations in the maritime mobile-satellite service shall not claim protection from, nor constrain the use and development of, stations in the fixed and mobile, except aeronautical mobile, services. No. **5.43A** does not apply. (WRC-15)

5.461B The use of the band 7 750-7 900 MHz by the meteorological-satellite service (space-to-Earth) is limited to non-geostationary satellite systems. (WRC-12)

5.462 (SUP - WRC-97)

5.462A In Regions 1 and 3 (except for Japan), in the band 8 025-8 400 MHz, the Earth exploration-satellite service using geostationary satellites shall not produce a power flux-density in excess of the following values for angles of arrival (θ) , without the consent of the affected administration:

5.463 Aircraft stations are not permitted to transmit in the band 8 025-8 400 MHz. (WRC-97)

5.464 (SUP - WRC-97)

5.465 In the space research service, the use of the band 8 400-8 450 MHz is limited to deep space.

5.466 Different category of service: in Singapore and Sri Lanka, the allocation of the band 8 400-8 500 MHz to the space research service is on a secondary basis (see No. **5.32**). (WRC-12)

5.467 (SUP - WRC-03)

Additional allocation: in Saudi Arabia, Bahrain, Bangladesh, Brunei Darussalam, Burundi, Cameroon, China, Congo (Rep. of the), Djibouti, Egypt, the United Arab Emirates, Gabon, Guyana, Indonesia, Iran (Islamic Republic of), Iraq, Jamaica, Jordan, Kenya, **Kuwait**, Lebanon, Libya, Malaysia, Mali, Morocco, Mauritania, Nepal, Nigeria, Oman, Uganda, Pakistan, Qatar, Syrian Arab Republic, the Dem. People's Rep. of Korea, Senegal, Singapore, Somalia, Sudan, Swaziland, Chad, Togo, Tunisia and Yemen, the frequency band 8 500-8 750 MHz is also allocated to the fixed and mobile services on a primary basis. (WRC-15)

5.469 Additional allocation: in Armenia, Azerbaijan, Belarus, the Russian Federation, Georgia, Hungary, Lithuania, Mongolia, Uzbekistan, Poland, Kyrgyzstan, the Czech Rep., Romania, Tajikistan, Turkmenistan and Ukraine, the band 8 500-8 750 MHz is also allocated to the land mobile and radionavigation services on a primary basis. (WRC-12)



- **5.469A** In the band 8 550-8 650 MHz, stations in the Earth exploration-satellite service (active) and space research service (active) shall not cause harmful interference to, or constrain the use and development of, stations of the radiolocation service. (WRC-97)
- **5.470** The use of the band 8 750-8 850 MHz by the aeronautical radionavigation service is limited to airborne Doppler navigation aids on a centre frequency of 8 800 MHz.
- **5.471** *Additional allocation:* in Algeria, Germany, Bahrain, Belgium, China, Egypt, the United Arab Emirates, France, Greece, Indonesia, Iran (Islamic Republic of), Libya, the Netherlands, Qatar and Sudan, the frequency bands 8 825-8 850 MHz and 9 000-9 200 MHz are also allocated to the maritime radionavigation service, on a primary basis, for use by shore-based radars only. (WRC-15)
- **5.472** In the bands 8 850-9 000 MHz and 9 200-9 225 MHz, the maritime radionavigation service is limited to shore-based radars.
- **5.473** Additional allocation: in Armenia, Austria, Azerbaijan, Belarus, Cuba, the Russian Federation, Georgia, Hungary, Mongolia, Uzbekistan, Poland, Kyrgyzstan, Romania, Tajikistan, Turkmenistan and Ukraine, the bands 8 850-9 000 MHz and 9 200-9 300 MHz are also allocated to the radionavigation service on a primary basis. (WRC-07)
- **5.473A** In the band 9 000-9 200 MHz, stations operating in the radiolocation service shall not cause harmful interference to, nor claim protection from, systems identified in No. **5.337** operating in the aeronautical radionavigation service, or radar systems in the maritime radionavigation service operating in this band on a primary basis in the countries listed in No. **5.471**. (WRC-07)
- **5.474** In the band 9 200-9 500 MHz, search and rescue transponders (SART) may be used, having due regard to the appropriate ITU-R Recommendation (see also Article **31**).
- 5.474A The use of the frequency bands 9 200-9 300 MHz and 9 900-10 400 MHz by the Earth exploration-satellite service (active) is limited to systems requiring necessary bandwidth greater than 600 MHz that cannot be fully accommodated within the frequency band 9 300-9 900 MHz. Such use is subject to agreement to be obtained under No. 9.21 from Algeria, Saudi Arabia, Bahrain, Egypt, Indonesia, Iran (Islamic Republic of), Lebanon and Tunisia. An administration that has not replied under No. 9.52 is considered as not having agreed to the coordination request. In this case, the notifying administration of the satellite system operating in the Earth exploration-satellite service (active) may request the assistance of the Bureau under Sub-Section IID of Article 9. (WRC-15)
- **5.474B** Stations operating in the Earth exploration-satellite (active) service shall comply with Recommendation ITU-R RS.2066-0. (WRC-15)
- **5.474C** Stations operating in the Earth exploration-satellite (active) service shall comply with Recommendation ITU-R RS.2065-0. (WRC-15)
- **5.474D** Stations in the Earth exploration-satellite service (active) shall not cause harmful interference to, or claim protection from, stations of the maritime radionavigation and radiolocation services in the



frequency band 9 200-9 300 MHz, the radionavigation and radiolocation services in the frequency band 9 900-10 000 MHz and the radiolocation service in the frequency band 10.0-10.4 GHz. (WRC-15)

- 5.475 The use of the band 9 300-9 500 MHz by the aeronautical radionavigation service is limited to airborne weather radars and ground-based radars. In addition, ground-based radar beacons in the aeronautical radionavigation service are permitted in the band 9 300-9 320 MHz on condition that harmful interference is not caused to the maritime radionavigation service. (WRC-07)
- **5.475A** The use of the band 9 300-9 500 MHz by the Earth exploration-satellite service (active) and the space research service (active) is limited to systems requiring necessary bandwidth greater than 300 MHz that cannot be fully accommodated within the 9 500-9 800 MHz band. (WRC-07)
- **5.475B** In the band 9 300-9 500 MHz, stations operating in the radiolocation service shall not cause harmful interference to, nor claim protection from, radars operating in the radionavigation service in conformity with the Radio Regulations. Ground-based radars used for meteorological purposes have priority over other radiolocation uses. (WRC-07)
- **5.476** (SUP WRC-07)
- **5.476A** In the band 9 300-9 800 MHz, stations in the Earth exploration-satellite service (active) and space research service (active) shall not cause harmful interference to, nor claim protection from, stations of the radionavigation and radiolocation services. (WRC-07)
- 5.477 Different category of service: in Algeria, Saudi Arabia, Bahrain, Bangladesh, Brunei Darussalam, Cameroon, Djibouti, Egypt, the United Arab Emirates, Eritrea, Ethiopia, Guyana, India, Indonesia, Iran (Islamic Republic of), Iraq, Jamaica, Japan, Jordan, Kuwait, Lebanon, Liberia, Malaysia, Nigeria, Oman, Uganda, Pakistan, Qatar, Syrian Arab Republic, the Dem. People's Rep. of Korea, Singapore, Somalia, Sudan, South Sudan, Trinidad and Tobago, and Yemen, the allocation of the frequency band 9 800-10 000 MHz to the fixed service is on a primary basis (see No. 5.33). (WRC-15)
- **5.478** Additional allocation: in Azerbaijan, Mongolia, Kyrgyzstan, Romania, Turkmenistan and Ukraine, the band 9 800-10 000 MHz is also allocated to the radionavigation service on a primary basis. (WRC-07)
- **5.478A** The use of the band 9 800-9 900 MHz by the Earth exploration-satellite service (active) and the space research service (active) is limited to systems requiring necessary bandwidth greater than 500 MHz that cannot be fully accommodated within the 9 300-9 800 MHz band. (WRC-07)
- 5.478B In the band 9 800-9 900 MHz, stations in the Earth exploration-satellite service (active) and space research service (active) shall not cause harmful interference to, nor claim protection from stations of the fixed service to which this band is allocated on a secondary basis. (WRC-07)
- **5.479** The band 9 975-10 025 MHz is also allocated to the meteorological-satellite service on a secondary basis for use by weather radars.



- Additional allocation: in Argentina, Brazil, Chile, Cuba, El Salvador, Ecuador, Guatemala, Honduras, Paraguay, the Netherlands Antilles, Peru and Uruguay, the frequency band 10-10.45 GHz is also allocated to the fixed and mobile services on a primary basis. In Colombia, Costa Rica, Mexico and Venezuela, the frequency band 10-10.45 GHz is also allocated to the fixed service on a primary basis. (WRC-15)
- Additional allocation: in Algeria, Germany, Angola, Brazil, China, Côte d'Ivoire, El Salvador, Ecuador, Spain, Guatemala, Hungary, Japan, Kenya, Morocco, Nigeria, Oman, Uzbekistan, Pakistan, Paraguay, Peru, the Dem. People's Rep. of Korea, Romania and Uruguay, the frequency band 10.45-10.5 GHz is also allocated to the fixed and mobile services on a primary basis. In Costa Rica, the frequency band 10.45-10.5 GHz is also allocated to the fixed service on a primary basis. (WRC-15)
- 5.482 In the band 10.6-10.68 GHz, the power delivered to the antenna of stations of the fixed and mobile, except aeronautical mobile, services shall not exceed −3 dBW. This limit may be exceeded, subject to agreement obtained under No. 9.21. However, in Algeria, Saudi Arabia, Armenia, Azerbaijan, Bahrain, Bangladesh, Belarus, Egypt, United Arab Emirates, Georgia, India, Indonesia, Iran (Islamic Republic of), Iraq, Jordan, Kazakhstan, Kuwait, Lebanon, Libya, Morocco, Mauritania, Moldova, Nigeria, Oman, Uzbekistan, Pakistan, Philippines, Qatar, Syrian Arab Republic, Kyrgyzstan, Singapore, Tajikistan, Tunisia, Turkmenistan and Viet Nam, this restriction on the fixed and mobile, except aeronautical mobile, services is not applicable. (WRC-07)
- **5.482A** For sharing of the band 10.6-10.68 GHz between the Earth exploration-satellite (passive) service and the fixed and mobile, except aeronautical mobile, services, Resolution **751** (WRC-07) applies. (WRC-07)
- 5.483 Additional allocation: in Saudi Arabia, Armenia, Azerbaijan, Bahrain, Belarus, China, Colombia, Korea (Rep. of), Costa Rica, Egypt, the United Arab Emirates, Georgia, Iran (Islamic Republic of), Iraq, Israel, Jordan, Kazakhstan, Kuwait, Lebanon, Mongolia, Qatar, Kyrgyzstan, the Dem. People's Rep. of Korea, Tajikistan, Turkmenistan and Yemen, the band 10.68-10.7 GHz is also allocated to the fixed and mobile, except aeronautical mobile, services on a primary basis. Such use is limited to equipment in operation by 1 January 1985. (WRC-12)
- **5.484** In Region 1, the use of the band 10.7-11.7 GHz by the fixed-satellite service (Earth-to-space) is limited to feeder links for the broadcasting-satellite service.
- 5.484A The use of the bands 10.95-11.2 GHz (space-to-Earth), 11.45-11.7 GHz (space-to-Earth), 11.7-12.2 GHz (space-to-Earth) in Region 2, 12.2-12.75 GHz (space-to-Earth) in Region 3, 12.5-12.75 GHz (space-to-Earth) in Region 1, 13.75-14.5 GHz (Earth-to-space), 17.8-18.6 GHz (space-to-Earth), 19.7-20.2 GHz (space-to-Earth), 27.5-28.6 GHz (Earth-to-space), 29.5-30 GHz (Earth-to-space) by a non-geostationary-satellite system in the fixed-satellite service is subject to application of the provisions of No. 9.12 for coordination with other non-geostationary-satellite systems in the fixed-satellite service. Non-geostationary-satellite systems in the fixed-satellite service operating in accordance with the Radio Regulations, irrespective of the dates of receipt by the Bureau of the complete coordination or notification information, as



appropriate, for the non-geostationary-satellite systems in the fixed-satellite service and of the complete coordination or notification information, as appropriate, for the geostationary-satellite networks, and No. **5.43A** does not apply. Non-geostationary-satellite systems in the fixed-satellite service in the above bands shall be operated in such a way that any unacceptable interference that may occur during their operation shall be rapidly eliminated. (WRC-2000)

5.484B Resolution **155** (**WRC-15**) shall apply. (WRC-15)

5.485 In Region 2, in the band 11.7-12.2 GHz, transponders on space stations in the fixed-satellite service may be used additionally for transmissions in the broadcasting-satellite service, provided that such transmissions do not have a maximum e.i.r.p. greater than 53 dBW per television channel and do not cause greater interference or require more protection from interference than the coordinated fixed-satellite service frequency assignments. With respect to the space services, this band shall be used principally for the fixed-satellite service.

5.486 Different category of service: in the United States, the allocation of the frequency band 11.7-12.1 GHz to the fixed service is on a secondary basis (see No. **5.32**). (WRC-15)

5.487 In the band 11.7-12.5 GHz in Regions 1 and 3, the fixed, fixed-satellite, mobile, except aeronautical mobile, and broadcasting services, in accordance with their respective allocations, shall not cause harmful interference to, or claim protection from, broadcasting-satellite stations operating in accordance with the Regions 1 and 3 Plan in Appendix 30. (WRC-03)

5.487A Additional allocation: in Region 1, the band 11.7-12.5 GHz, in Region 2, the band 12.2-12.7 GHz and, in Region 3, the band 11.7-12.2 GHz, are also allocated to the fixed-satellite service (space-to-Earth) on a primary basis, limited to non-geostationary systems and subject to application of the provisions of No. 9.12 for coordination with other non-geostationary-satellite systems in the fixed-satellite service. Non-geostationary-satellite systems in the fixed-satellite service operating in accordance with the Radio Regulations, irrespective of the dates of receipt by the Bureau of the complete coordination or notification information, as appropriate, for the non-geostationary-satellite systems in the fixed-satellite service and of the complete coordination or notification information, as appropriate, for the geostationary-satellite networks, and No. 5.43A does not apply. Non-geostationary-satellite systems in the fixed-satellite service in the above bands shall be operated in such a way that any unacceptable interference that may occur during their operation shall be rapidly eliminated. (WRC-03)

5.488 The use of the band 11.7-12.2 GHz by geostationary-satellite networks in the fixed-satellite service in Region 2 is subject to application of the provisions of No. 9.14 for coordination with stations of terrestrial services in Regions 1, 2 and 3. For the use of the band 12.2-12.7 GHz by the broadcasting-satellite service in Region 2, see Appendix 30. (WRC-03)

5.489 Additional allocation: in Peru, the band 12.1-12.2 GHz is also allocated to the fixed service on a primary basis.



5.490 In Region 2, in the band 12.2-12.7 GHz, existing and future terrestrial radiocommunication services shall not cause harmful interference to the space services operating in conformity with the broadcasting-satellite Plan for Region 2 contained in Appendix 30.

5.491 (SUP - WRC-03)

- Assignments to stations of the broadcasting-satellite service which are in conformity with the appropriate regional Plan or included in the Regions 1 and 3 List in Appendix 30 may also be used for transmissions in the fixed-satellite service (space-to-Earth), provided that such transmissions do not cause more interference, or require more protection from interference, than the broadcasting-satellite service transmissions operating in conformity with the Plan or the List, as appropriate. (WRC-2000)
- 5.493 The broadcasting-satellite service in the band 12.5-12.75 GHz in Region 3 is limited to a power flux-density not exceeding -111 dB(W/(m² \Box 27 MHz)) for all conditions and for all methods of modulation at the edge of the service area. (WRC-97)
- **5.494** *Additional allocation:* in Algeria, Saudi Arabia, Bahrain, Cameroon, the Central African Rep., Congo (Rep. of the), Côte d'Ivoire, Djibouti, Egypt, the United Arab Emirates, Eritrea, Ethiopia, Gabon, Ghana, Guinea, Iraq, Israel, Jordan, **Kuwait**, Lebanon, Libya, Madagascar, Mali, Morocco, Mongolia, Nigeria, Oman, Qatar, the Syrian Arab Republic, the Dem. Rep. of the Congo, Somalia, Sudan, South Sudan, Chad, Togo and Yemen, the frequency band 12.5-12.75 GHz is also allocated to the fixed and mobile, except aeronautical mobile, services on a primary basis. (WRC-15)
- 5.495 Additional allocation: in France, Greece, Monaco, Montenegro, Uganda, Romania and Tunisia, the frequency band 12.5-12.75 GHz is also allocated to the fixed and mobile, except aeronautical mobile, services on a secondary basis. (WRC-15)
- 5.496 Additional allocation: in Austria, Azerbaijan, Kyrgyzstan and Turkmenistan, the band 12.5-12.75 GHz is also allocated to the fixed service and the mobile, except aeronautical mobile, service on a primary basis. However, stations in these services shall not cause harmful interference to fixed-satellite service earth stations of countries in Region 1 other than those listed in this footnote. Coordination of these earth stations is not required with stations of the fixed and mobile services of the countries listed in this footnote. The power flux-density limit at the Earth's surface given in Table 21-4 of Article 21, for the fixed-satellite service shall apply on the territory of the countries listed in this footnote. (WRC-2000)
- **5.497** The use of the band 13.25-13.4 GHz by the aeronautical radionavigation service is limited to Doppler navigation aids.
- **5.498** (SUP WRC-97)
- **5.498A** The Earth exploration-satellite (active) and space research (active) services operating in the band 13.25-13.4 GHz shall not cause harmful interference to, or constrain the use and development of, the aeronautical radionavigation service. (WRC-97)



5.499 Additional allocation: in Bangladesh and India, the band 13.25-14 GHz is also allocated to the fixed service on a primary basis. In Pakistan, the band 13.25-13.75 GHz is allocated to the fixed service on a primary basis. (WRC-12)

5.499A The use of the frequency band 13.4-13.65 GHz by the fixed-satellite service (space-to-Earth) is limited to geostationary-satellite systems and is subject to agreement obtained under No. **9.21** with respect to satellite systems operating in the space research service (space-to-space) to relay data from space stations in the geostationary-satellite orbit to associated space stations in non-geostationary satellite orbits for which advance publication information has been received by the Bureau by 27 November 2015. (WRC-15)

5.499B Administrations shall not preclude the deployment and operation of transmitting earth stations in the standard frequency and time signal-satellite service (Earth-to-space) allocated on a secondary basis in the frequency band 13.4-13.65 GHz due to the primary allocation to FSS (space-to-Earth). (WRC-15)

5.499C The allocation of the frequency band 13.4-13.65 GHz to the space research service on a primary basis is limited to:

- satellite systems operating in the space research service (space-to-space) to relay data from space stations in the geostationary-satellite orbit to associated space stations in nongeostationary satellite orbits for which advance publication information has been received by the Bureau by 27 November 2015,
- active spaceborne sensors,
- satellite systems operating in the space research service (space-to-Earth) to relay data from space stations in the geostationary-satellite orbit to associated earth stations.

Other uses of the frequency band by the space research service are on a secondary basis. (WRC-15)

5.499D In the frequency band 13.4-13.65 GHz, satellite systems in the space research service (space-to-Earth) and/or the space research service (space-to-space) shall not cause harmful interference to, nor claim protection from, stations in the fixed, mobile, radiolocation and Earth exploration-satellite (active) services. (WRC-15)

5.499E In the frequency band 13.4-13.65 GHz, geostationary-satellite networks in the fixed-satellite service (space-to-Earth) shall not claim protection from space stations in the Earth exploration-satellite service (active) operating in accordance with these Regulations, and No. **5.43A** does not apply. The provisions of No. **22.2** do not apply to the Earth exploration-satellite service (active) with respect to the fixed-satellite service (space-to-Earth) in this frequency band. (WRC-15)

5.500 *Additional allocation:* in Algeria, Saudi Arabia, Bahrain, Brunei Darussalam, Cameroon, Egypt, the United Arab Emirates, Gabon, Indonesia, Iran (Islamic Republic of), Iraq, Israel, Jordan, **Kuwait**, Lebanon, Madagascar, Malaysia, Mali, Morocco, Mauritania, Niger, Nigeria, Oman, Qatar, the Syrian Arab Republic, Singapore, Sudan, South Sudan, Chad and Tunisia, the frequency band 13.4-14 GHz is also



allocated to the fixed and mobile services on a primary basis. In Pakistan, the frequency band 13.4-13.75 GHz is also allocated to the fixed and mobile services on a primary basis. (WRC-15)

- **5.501** Additional allocation: in Azerbaijan, Hungary, Japan, Kyrgyzstan, Romania and Turkmenistan, the band 13.4-14 GHz is also allocated to the radionavigation service on a primary basis. (WRC-12)
- **5.501A** The allocation of the frequency band 13.65-13.75 GHz to the space research service on a primary basis is limited to active spaceborne sensors. Other uses of the frequency band by the space research service are on a secondary basis. (WRC-15)
- **5.501B** In the band 13.4-13.75 GHz, the Earth exploration-satellite (active) and space research (active) services shall not cause harmful interference to, or constrain the use and development of, the radiolocation service. (WRC-97)
- 5.502 In the band 13.75-14 GHz, an earth station of a geostationary fixed-satellite service network shall have a minimum antenna diameter of 1.2 m and an earth station of a non-geostationary fixed-satellite service system shall have a minimum antenna diameter of 4.5 m. In addition, the e.i.r.p., averaged over one second, radiated by a station in the radiolocation or radionavigation services shall not exceed 59 dBW for elevation angles above 2° and 65 dBW at lower angles. Before an administration brings into use an earth station in a geostationary-satellite network in the fixed-satellite service in this band with an antenna diameter smaller than 4.5 m, it shall ensure that the power flux-density produced by this earth station does not exceed:
 - $-115 \text{ dB(W/(m}^2 \cdot 10 \text{ MHz)})$ for more than 1% of the time produced at 36 m above sea level at the low water mark, as officially recognized by the coastal State;
 - 115 dB(W/(m² · 10 MHz)) for more than 1% of the time produced 3 m above ground at the border of the territory of an administration deploying or planning to deploy land mobile radars in this band, unless prior agreement has been obtained.

For earth stations within the fixed-satellite service having an antenna diameter greater than or equal to 4.5 m, the e.i.r.p. of any emission should be at least 68 dBW and should not exceed 85 dBW. (WRC-03)

- 5.503 In the band 13.75-14 GHz, geostationary space stations in the space research service for which information for advance publication has been received by the Bureau prior to 31 January 1992 shall operate on an equal basis with stations in the fixed-satellite service; after that date, new geostationary space stations in the space research service will operate on a secondary basis. Until those geostationary space stations in the space research service for which information for advance publication has been received by the Bureau prior to 31 January 1992 cease to operate in this band:
 - in the band 13.77-13.78 GHz, the e.i.r.p. density of emissions from any earth station in the fixed-satellite service operating with a space station in geostationary-satellite orbit shall not exceed:



- i) $4.7D \square 28 \text{ dB(W/40 kHz)}$, where D is the fixed-satellite service earth station antenna diameter (m) for antenna diameters equal to or greater than 1.2 m and less than 4.5 m;
- ii) $49.2 \square 20 \log(D/4.5) dB(W/40 kHz)$, where D is the fixed-satellite service earth station antenna diameter (m) for antenna diameters equal to or greater than 4.5 m and less than 31.9 m;
- 66.2 dB(W/40 kHz) for any fixed-satellite service earth station for antenna diameters (m) equal to or greater than 31.9 m;
- iv) 56.2 dB(W/4 kHz) for narrow-band (less than 40 kHz of necessary bandwidth) fixed-satellite service earth station emissions from any fixed-satellite service earth station having an antenna diameter of 4.5 m or greater;
- the e.i.r.p. density of emissions from any earth station in the fixed-satellite service operating with a space station in **non-**geostationary-satellite orbit shall not exceed 51 dBW in the 6 MHz band from 13.772 to 13.778 GHz.

Automatic power control may be used to increase the e.i.r.p. density in these frequency ranges to compensate for rain attenuation, to the extent that the power flux-density at the fixed-satellite service space station does not exceed the value resulting from use by an earth station of an e.i.r.p. meeting the above limits in clear-sky conditions. (WRC-03)

5.503A (SUP - WRC-03)

- **5.504** The use of the band 14-14.3 GHz by the radionavigation service shall be such as to provide sufficient protection to space stations of the fixed-satellite service.
- **5.504A** In the band 14-14.5 GHz, aircraft earth stations in the secondary aeronautical mobile-satellite service may also communicate with space stations in the fixed-satellite service. The provisions of Nos. **5.29**, **5.30** and **5.31** apply. (WRC-03)
- 5.504B Aircraft earth stations operating in the aeronautical mobile-satellite service in the frequency band 14-14.5 GHz shall comply with the provisions of Annex 1, Part C of Recommendation ITU-R M.1643-0, with respect to any radio astronomy station performing observations in the 14.47-14.5 GHz frequency band located on the territory of Spain, France, India, Italy, the United Kingdom and South Africa. (WRC-15)
- **5.504C** In the frequency band 14-14.25 GHz, the power flux-density produced on the territory of the countries of Saudi Arabia, Bahrain, Botswana, Côte d'Ivoire, Egypt, Guinea, India, Iran (Islamic Republic of), **Kuwait**, Nigeria, Oman, the Syrian Arab Republic and Tunisia by any aircraft earth station in the aeronautical mobile-satellite service shall not exceed the limits given in Annex 1, Part B of Recommendation ITU-R M.1643-0, unless otherwise specifically agreed by the affected administration(s). The provisions of



this footnote in no way derogate the obligations of the aeronautical mobile-satellite service to operate as a secondary service in accordance with No. **5.29**. (WRC-15)

5.505 Additional allocation: in Algeria, Saudi Arabia, Bahrain, Botswana, Brunei Darussalam, Cameroon, China, Congo (Rep. of the), Korea (Rep. of), Djibouti, Egypt, the United Arab Emirates, Gabon, Guinea, India, Indonesia, Iran (Islamic Republic of), Iraq, Israel, Japan, Jordan, Kuwait, Lebanon, Malaysia, Mali, Morocco, Mauritania, Oman, the Philippines, Qatar, the Syrian Arab Republic, the Dem. People's Rep. of Korea, Singapore, Somalia, Sudan, South Sudan, Swaziland, Chad, Viet Nam and Yemen, the frequency band 14-14.3 GHz is also allocated to the fixed service on a primary basis. (WRC-15)

5.506 The band 14-14.5 GHz may be used, within the fixed-satellite service (Earth-to-space), for feeder links for the broadcasting-satellite service, subject to coordination with other networks in the fixed-satellite service. Such use of feeder links is reserved for countries outside Europe.

5.506A In the band 14-14.5 GHz, ship earth stations with an e.i.r.p. greater than 21 dBW shall operate under the same conditions as earth stations located on board vessels, as provided in Resolution 902 (WRC-03). This footnote shall not apply to ship earth stations for which the complete Appendix 4 information has been received by the Bureau prior to 5 July 2003. (WRC-03)

5.506B Earth stations located on board vessels communicating with space stations in the fixed-satellite service may operate in the frequency band 14-14.5 GHz without the need for prior agreement from Cyprus and Malta, within the minimum distance given in Resolution **902** (**WRC-03**) from these countries. (WRC-15)

5.507 Not used.

5.508 *Additional allocation:* in Germany, France, Italy, Libya, The Former Yugoslav Rep. of Macedonia and the United Kingdom, the band 14.25-14.3 GHz is also allocated to the fixed service on a primary basis. (WRC-12)

5.508A In the frequency band 14.25-14.3 GHz, the power flux-density produced on the territory of the countries of Saudi Arabia, Bahrain, Botswana, China, Côte d'Ivoire, Egypt, France, Guinea, India, Iran (Islamic Republic of), Italy, **Kuwait**, Nigeria, Oman, the Syrian Arab Republic, the United Kingdom and Tunisia by any aircraft earth station in the aeronautical mobile-satellite service shall not exceed the limits given in Annex 1, Part B of Recommendation ITU-R M.1643-0, unless otherwise specifically agreed by the affected administration(s). The provisions of this footnote in no way derogate the obligations of the aeronautical mobile-satellite service to operate as a secondary service in accordance with No. 5.29. (WRC-15)

5.509 (SUP - WRC-07)

5.509A In the frequency band 14.3-14.5 GHz, the power flux-density produced on the territory of the countries of Saudi Arabia, Bahrain, Botswana, Cameroon, China, Côte d'Ivoire, Egypt, France, Gabon, Guinea, India, Iran (Islamic Republic of), Italy, **Kuwait**, Morocco, Nigeria, Oman, the Syrian Arab Republic, the United Kingdom, Sri Lanka, Tunisia and Viet Nam by any aircraft earth station in the aeronautical



mobile-satellite service shall not exceed the limits given in Annex 1, Part B of Recommendation ITU-R M.1643-0, unless otherwise specifically agreed by the affected administration(s). The provisions of this footnote in no way derogate the obligations of the aeronautical mobile-satellite service to operate as a secondary service in accordance with No. **5.29**. (WRC-15)

5.509B The use of the frequency bands 14.5-14.75 GHz in countries listed in Resolution **163** (WRC-**15**) and 14.5-14.8 GHz in countries listed in Resolution **164** (WRC-**15**) by the fixed-satellite service (Earth-to-space) not for feeder links for the broadcasting-satellite service is limited to geostationary-satellites. (WRC-15)

5.509C For the use of the frequency bands 14.5-14.75 GHz in countries listed in Resolution **163** (WRC-**15**) and 14.5-14.8 GHz in countries listed in Resolution **164** (WRC-**15**) by the fixed-satellite service (Earth-to-space) not for feeder links for the broadcasting-satellite service, the fixed-satellite service earth stations shall have a minimum antenna diameter of 6 m and a maximum power spectral density of -44.5 dBW/Hz at the input of the antenna. The earth stations shall be notified at known locations on land. (WRC-15)

Before an administration brings into use an earth station in the fixed-satellite service (Earth-to-space) not for feeder links for the broadcasting-satellite service in the frequency bands 14.5-14.75 GHz (in countries listed in Resolution 163 (WRC-15)) and 14.5-14.8 GHz (in countries listed in Resolution 164 (WRC-15)), it shall ensure that the power flux-density produced by this earth station does not exceed -151.5 dB(W/(m² · 4 kHz)) produced at all altitudes from 0 m to 19 000 m above sea level at 22 km seaward from all coasts, defined as the low-water mark, as officially recognized by each coastal State. (WRC-15)

5.509E In the frequency bands 14.50-14.75 GHz in countries listed in Resolution 163 (WRC-15) and 14.50-14.8 GHz in countries listed in Resolution 164 (WRC-15), the location of earth stations in the fixed-satellite service (Earth-to-space) not for feeder links for the broadcasting-satellite service shall maintain a separation distance of at least 500 km from the border(s) of other countries unless shorter distances are explicitly agreed by those administrations. No. 9.17 does not apply. When applying this provision, administrations should consider the relevant parts of these Regulations and the latest relevant ITU-R Recommendations. (WRC-15)

5.509F In the frequency bands 14.50-14.75 GHz in countries listed in Resolution **163** (WRC-**15**) and 14.50-14.8 GHz in countries listed in Resolution **164** (WRC-**15**), earth stations in the fixed-satellite service (Earth-to-space) not for feeder links for the broadcasting-satellite service shall not constrain the future deployment of the fixed and mobile services. (WRC-15)

5.509G The frequency band 14.5-14.8 GHz is also allocated to the space research service on a primary basis. However, such use is limited to the satellite systems operating in the space research service (Earth-to-space) to relay data to space stations in the geostationary-satellite orbit from associated earth stations. Stations in the space research service shall not cause harmful interference to, or claim protection from, stations in the fixed and mobile services and in the fixed-satellite service limited to feeder links for the broadcasting-satellite service and associated space operations functions using the guardbands under Appendix **30A** and feeder links



for the broadcasting-satellite service in Region 2. Other uses of this frequency band by the space research service are on a secondary basis. (WRC-15)

Except for use in accordance with Resolution 163 (WRC-15) and Resolution 164 (WRC-15), the use of the frequency band 14.5-14.8 GHz by the fixed-satellite service (Earth-to-space) is limited to feeder links for the broadcasting-satellite service. This use is reserved for countries outside Europe. Uses other than feeder links for the broadcasting-satellite service are not authorized in Regions 1 and 2 in the frequency band 14.75-14.8 GHz. (WRC-15)

5.511 Additional allocation: in Saudi Arabia, Bahrain, Cameroon, Egypt, the United Arab Emirates, Guinea, Iran (Islamic Republic of), Iraq, Israel, **Kuwait**, Lebanon, Oman, Pakistan, Qatar, the Syrian Arab Republic and Somalia, the band 15.35-15.4 GHz is also allocated to the fixed and mobile services on a secondary basis. (WRC-12)

5.511A Use of the frequency band 15.43-15.63 GHz by the fixed-satellite service (Earth-to-space) is limited to feeder links of non-geostationary systems in the mobile-satellite service, subject to coordination under No. **9.11A**. (WRC-15)

5.511B (SUP - WRC-97)

5.511C Stations operating in the aeronautical radionavigation service shall limit the effective e.i.r.p. in accordance with Recommendation ITU-R S.1340-0. The minimum coordination distance required to protect the aeronautical radionavigation stations (No. **4.10** applies) from harmful interference from feeder-link earth stations and the maximum e.i.r.p. transmitted towards the local horizontal plane by a feeder-link earth station shall be in accordance with Recommendation ITU-R S.1340-0. (WRC-15)

5.511D (SUP - WRC-15)

5.511E In the frequency band 15.4-15.7 GHz, stations operating in the radiolocation service shall not cause harmful interference to, or claim protection from, stations operating in the aeronautical radionavigation service. (WRC-12)

5.511F In order to protect the radio astronomy service in the frequency band 15.35-15.4 GHz, radiolocation stations operating in the frequency band 15.4-15.7 GHz shall not exceed the power flux-density level of $-156 \text{ dB}(\text{W/m}^2)$ in a 50 MHz bandwidth in the frequency band 15.35-15.4 GHz, at any radio astronomy observatory site for more than 2 per cent of the time. (WRC-12)

5.512 Additional allocation: in Algeria, Saudi Arabia, Austria, Bahrain, Bangladesh, Brunei Darussalam, Cameroon, Congo (Rep. of the), Egypt, El Salvador, the United Arab Emirates, Eritrea, Finland, Guatemala, India, Indonesia, Iran (Islamic Republic of), Jordan, Kenya, **Kuwait**, Lebanon, Libya, Malaysia, Mali, Morocco, Mauritania, Montenegro, Nepal, Nicaragua, Niger, Oman, Pakistan, Qatar, Syrian Arab Republic, the Dem. Rep. of the Congo, Singapore, Somalia, Sudan, South Sudan, Chad, Togo and Yemen, the frequency band 15.7-17.3 GHz is also allocated to the fixed and mobile services on a primary basis. (WRC-15)



- **5.513** Additional allocation: in Israel, the band 15.7-17.3 GHz is also allocated to the fixed and mobile services on a primary basis. These services shall not claim protection from or cause harmful interference to services operating in accordance with the Table in countries other than those included in No. **5.512**.
- **5.513A** Spaceborne active sensors operating in the band 17.2-17.3 GHz shall not cause harmful interference to, or constrain the development of, the radiolocation and other services allocated on a primary basis. (WRC-97)
- **5.514** *Additional allocation:* in Algeria, Saudi Arabia, Bahrain, Bangladesh, Cameroon, El Salvador, the United Arab Emirates, Guatemala, India, Iran (Islamic Republic of), Iraq, Israel, Italy, Japan, Jordan, **Kuwait**, Libya, Lithuania, Nepal, Nicaragua, Nigeria, Oman, Uzbekistan, Pakistan, Qatar, Kyrgyzstan, Sudan and South Sudan, the frequency band 17.3-17.7 GHz is also allocated to the fixed and mobile services on a secondary basis. The power limits given in Nos. **21.3** and **21.5** shall apply. (WRC-15)
- **5.515** In the band 17.3-17.8 GHz, sharing between the fixed-satellite service (Earth-to-space) and the broadcasting-satellite service shall also be in accordance with the provisions of § 1 of Annex 4 of Appendix **30A**.
- 5.516 The use of the band 17.3-18.1 GHz by geostationary-satellite systems in the fixed-satellite service (Earth-to-space) is limited to feeder links for the broadcasting-satellite service. The use of the band 17.3-17.8 GHz in Region 2 by systems in the fixed-satellite service (Earth-to-space) is limited to geostationary satellites. For the use of the band 17.3-17.8 GHz in Region 2 by feeder links for the broadcasting-satellite service in the band 12.2-12.7 GHz, see Article 11. The use of the bands 17.3-18.1 GHz (Earth-to-space) in Regions 1 and 3 and 17.8-18.1 GHz (Earth-to-space) in Region 2 by non-geostationarysatellite systems in the fixed-satellite service is subject to application of the provisions of No. 9.12 for coordination with other non-geostationary-satellite systems in the fixed-satellite service. Non-geostationarysatellite systems in the fixed-satellite service shall not claim protection from geostationary-satellite networks in the fixed-satellite service operating in accordance with the Radio Regulations, irrespective of the dates of receipt by the Bureau of the complete coordination or notification information, as appropriate, for the nongeostationary-satellite systems in the fixed-satellite service and of the complete coordination or notification information, as appropriate, for the geostationary-satellite networks, and No. 5.43A does not apply. Nongeostationary-satellite systems in the fixed-satellite service in the above bands shall be operated in such a way that any unacceptable interference that may occur during their operation shall be rapidly (WRC-2000) eliminated.
- **5.516A** In the band 17.3-17.7 GHz, earth stations of the fixed-satellite service (space-to-Earth) in Region 1 shall not claim protection from the broadcasting-satellite service feeder-link earth stations operating under Appendix **30A**, nor put any limitations or restrictions on the locations of the broadcasting-satellite service feeder-link earth stations anywhere within the service area of the feeder link. (WRC-03)
- **5.516B** The following bands are identified for use by high-density applications in the fixed-satellite service:



17.3-17.7 GHz	(space-to-Earth) in Region 1,
18.3-19.3 GHz	(space-to-Earth) in Region 2,
19.7-20.2 GHz	(space-to-Earth) in all Regions,
39.5-40 GHz	(space-to-Earth) in Region 1,
40-40.5 GHz	(space-to-Earth) in all Regions,
40.5-42 GHz	(space-to-Earth) in Region 2,
47.5-47.9 GHz	(space-to-Earth) in Region 1,
48.2-48.54 GHz	(space-to-Earth) in Region 1,
49.44-50.2 GHz	(space-to-Earth) in Region 1,
and	
27.5-27.82 GHz	(Earth-to-space) in Region 1,
28.35-28.45 GHz	(Earth-to-space) in Region 2,
28.45-28.94 GHz	(Earth-to-space) in all Regions,
28.94-29.1 GHz	(Earth-to-space) in Region 2 and 3,
29.25-29.46 GHz	(Earth-to-space) in Region 2,
29.46-30 GHz	(Earth-to-space) in all Regions,
48.2-50.2 GHz	(Earth-to-space) in Region 2.

This identification does not preclude the use of these bands by other fixed-satellite service applications or by other services to which these bands are allocated on a co-primary basis and does not establish priority in these Radio Regulations among users of the bands. Administrations should take this into account when considering regulatory provisions in relation to these bands. See Resolution 143 (WRC-03)*. (WRC-03)

5.517 In Region 2, use of the fixed-satellite (space-to-Earth) service in the band 17.7-17.8 GHz shall not cause harmful interference to nor claim protection from assignments in the broadcasting-satellite service operating in conformity with the Radio Regulations. (WRC-07)

5.518 (SUP - WRC-07)



- **5.519** Additional allocation: the bands 18-18.3 GHz in Region 2 and 18.1-18.4 GHz in Regions 1 and 3 are also allocated to the meteorological-satellite service (space-to-Earth) on a primary basis. Their use is limited to geostationary satellites. (WRC-07)
- **5.520** The use of the band 18.1-18.4 GHz by the fixed-satellite service (Earth-to-space) is limited to feeder links of geostationary-satellite systems in the broadcasting-satellite service. (WRC-2000)
- **5.521** Alternative allocation: in the United Arab Emirates and Greece, the frequency band 18.1-18.4 GHz is allocated to the fixed, fixed-satellite (space-to-Earth) and mobile services on a primary basis (see No. **5.33**). The provisions of No. **5.519** also apply. (WRC-15)
- **5.522** (SUP WRC-2000)
- **5.522A** The emissions of the fixed service and the fixed-satellite service in the band 18.6-18.8 GHz are limited to the values given in Nos. **21.5A** and **21.16.2**, respectively. (WRC-2000)
- **5.522B** The use of the band 18.6-18.8 GHz by the fixed-satellite service is limited to geostationary systems and systems with an orbit of apogee greater than 20 000 km. (WRC-2000)
- **5.522C** In the band 18.6-18.8 GHz, in Algeria, Saudi Arabia, Bahrain, Egypt, the United Arab Emirates, Jordan, Lebanon, Libya, Morocco, Oman, Qatar, the Syrian Arab Republic, Tunisia and Yemen, fixed-service systems in operation at the date of entry into force of the Final Acts of WRC-2000 are not subject to the limits of No. **21.5A**. (WRC-2000)
- **5.523** (SUP WRC-2000)
- 5.523A The use of the bands 18.8-19.3 GHz (space-to-Earth) and 28.6-29.1 GHz (Earth-to-space) by geostationary and non-geostationary fixed-satellite service networks is subject to the application of the provisions of No. 9.11A and No. 22.2 does not apply. Administrations having geostationary-satellite networks under coordination prior to 18 November 1995 shall cooperate to the maximum extent possible to coordinate pursuant to No. 9.11A with non-geostationary-satellite networks for which notification information has been received by the Bureau prior to that date, with a view to reaching results acceptable to all the parties concerned. Non-geostationary-satellite networks shall not cause unacceptable interference to geostationary fixed-satellite service networks for which complete Appendix 4 notification information is considered as having been received by the Bureau prior to 18 November 1995. (WRC-97)
- **5.523B** The use of the band 19.3-19.6 GHz (Earth-to-space) by the fixed-satellite service is limited to feeder links for non-geostationary-satellite systems in the mobile-satellite service. Such use is subject to the application of the provisions of No. **9.11A**, and No. **22.2** does not apply.
- **5.523C** No. **22.2** shall continue to apply in the bands 19.3-19.6 GHz and 29.1-29.4 GHz, between feeder links of non-geostationary mobile-satellite service networks and those fixed-satellite service networks for which complete Appendix **4** coordination information, or notification information, is considered as having been received by the Bureau prior to 18 November 1995. (WRC-97)



- 5.523D The use of the band 19.3-19.7 GHz (space-to-Earth) by geostationary fixed-satellite service systems and by feeder links for non-geostationary-satellite systems in the mobile-satellite service is subject to the application of the provisions of No. 9.11A, but not subject to the provisions of No. 22.2. The use of this band for other non-geostationary fixed-satellite service systems, or for the cases indicated in Nos. 5.523C and 5.523E, is not subject to the provisions of No. 9.11A and shall continue to be subject to Articles 9 (except No. 9.11A) and 11 procedures, and to the provisions of No. 22.2. (WRC-97)
- **5.523E** No. **22.2** shall continue to apply in the bands 19.6-19.7 GHz and 29.4-29.5 GHz, between feeder links of non-geostationary mobile-satellite service networks and those fixed-satellite service networks for which complete Appendix **4** coordination information, or notification information, is considered as having been received by the Bureau by 21 November 1997. (WRC-97)
- 5.524 Additional allocation: in Afghanistan, Algeria, Saudi Arabia, Bahrain, Brunei Darussalam, Cameroon, China, Congo (Rep. of the), Costa Rica, Egypt, the United Arab Emirates, Gabon, Guatemala, Guinea, India, Iran (Islamic Republic of), Iraq, Israel, Japan, Jordan, Kuwait, Lebanon, Malaysia, Mali, Morocco, Mauritania, Nepal, Nigeria, Oman, Pakistan, the Philippines, Qatar, the Syrian Arab Republic, the Dem. Rep. of the Congo, the Dem. People's Rep. of Korea, Singapore, Somalia, Sudan, South Sudan, Chad, Togo and Tunisia, the frequency band 19.7-21.2 GHz is also allocated to the fixed and mobile services on a primary basis. This additional use shall not impose any limitation on the power flux-density of space stations in the fixed-satellite service in the frequency band 19.7-21.2 GHz and of space stations in the mobile-satellite service in the frequency band 19.7-20.2 GHz where the allocation to the mobile-satellite service is on a primary basis in the latter frequency band. (WRC-15)
- 5.525 In order to facilitate interregional coordination between networks in the mobile-satellite and fixed-satellite services, carriers in the mobile-satellite service that are most susceptible to interference shall, to the extent practicable, be located in the higher parts of the bands 19.7-20.2 GHz and 29.5-30 GHz.
- 5.526 In the bands 19.7-20.2 GHz and 29.5-30 GHz in Region 2, and in the bands 20.1-20.2 GHz and 29.9-30 GHz in Regions 1 and 3, networks which are both in the fixed-satellite service and in the mobile-satellite service may include links between earth stations at specified or unspecified points or while in motion, through one or more satellites for point-to-point and point-to-multipoint communications.
- **5.527** In the bands 19.7-20.2 GHz and 29.5-30 GHz, the provisions of No. **4.10** do not apply with respect to the mobile-satellite service.
- **5.527A** The operation of earth stations in motion communicating with the FSS is subject to Resolution **156 (WRC-15)**. (WRC-15)
- 5.528 The allocation to the mobile-satellite service is intended for use by networks which use narrow spot-beam antennas and other advanced technology at the space stations. Administrations operating systems in the mobile-satellite service in the band 19.7-20.1 GHz in Region 2 and in the band 20.1-20.2 GHz shall take all practicable steps to ensure the continued availability of these bands for administrations operating fixed and mobile systems in accordance with the provisions of No. 5.524.



5.529 The use of the bands 19.7-20.1 GHz and 29.5-29.9 GHz by the mobile-satellite service in Region 2 is limited to satellite networks which are both in the fixed-satellite service and in the mobile-satellite service as described in No. **5.526**.

5.530 (SUP - WRC-12)

5.530A Unless otherwise agreed between the administrations concerned, any station in the fixed or mobile services of an administration shall not produce a power flux-density in excess of -120.4 dB(W/(m² · MHz)) at 3 m above the ground of any point of the territory of any other administration in Regions 1 and 3 for more than 20% of the time. In conducting the calculations, administrations should use the most recent version of Recommendation ITU-R P.452 (see also the most recent version of Recommendation ITU-R BO.1898). (WRC-15)

5.530B In the band 21.4-22 GHz, in order to facilitate the development of the broadcasting-satellite service, administrations in Regions 1 and 3 are encouraged not to deploy stations in the mobile service and are encouraged to limit the deployment of stations in the fixed service to point-to-point links. (WRC-12)

5.530C (SUP - WRC-15)

5.530D See Resolution 555 (**WRC-12**)*. (WRC-12)

5.531 Additional allocation: in Japan, the band 21.4-22 GHz is also allocated to the broadcasting service on a primary basis.

5.532 The use of the band 22.21-22.5 GHz by the Earth exploration-satellite (passive) and space research (passive) services shall not impose constraints upon the fixed and mobile, except aeronautical mobile, services.

5.532A The location of earth stations in the space research service shall maintain a separation distance of at least 54 km from the respective border(s) of neighbouring countries to protect the existing and future deployment of fixed and mobile services unless a shorter distance is otherwise agreed between the corresponding administrations. Nos. 9.17 and 9.18 do not apply. (WRC-12)

5.532B Use of the band 24.65-25.25 GHz in Region 1 and the band 24.65-24.75 GHz in Region 3 by the fixed-satellite service (Earth-to-space) is limited to earth stations using a minimum antenna diameter of 4.5 m. (WRC-12)

5.533 The inter-satellite service shall not claim protection from harmful interference from airport surface detection equipment stations of the radionavigation service.

5.534 (SUP - WRC-03)

5.535 In the band 24.75-25.25 GHz, feeder links to stations of the broadcasting-satellite service shall have priority over other uses in the fixed-satellite service (Earth-to-space). Such other uses shall protect and



shall not claim protection from existing and future operating feeder-link networks to such broadcasting satellite stations.

- 5.535A The use of the band 29.1-29.5 GHz (Earth-to-space) by the fixed-satellite service is limited to geostationary-satellite systems and feeder links to non-geostationary-satellite systems in the mobile-satellite service. Such use is subject to the application of the provisions of No. 9.11A, but not subject to the provisions of No. 22.2, except as indicated in Nos. 5.523C and 5.523E where such use is not subject to the provisions of No. 9.11A and shall continue to be subject to Articles 9 (except No. 9.11A) and 11 procedures, and to the provisions of No. 22.2. (WRC-97)
- **5.536** Use of the 25.25-27.5 GHz band by the inter-satellite service is limited to space research and Earth exploration-satellite applications, and also transmissions of data originating from industrial and medical activities in space.
- **5.536A** Administrations operating earth stations in the Earth exploration-satellite service or the space research service shall not claim protection from stations in the fixed and mobile services operated by other administrations. In addition, earth stations in the Earth exploration-satellite service or in the space research service should be operated taking into account the most recent version of Recommendation ITU-R SA.1862. (WRC-12)
- 5.536B In Saudi Arabia, Austria, Bahrain, Belgium, Brazil, China, Korea (Rep. of), Denmark, Egypt, United Arab Emirates, Estonia, Finland, Hungary, India, Iran (Islamic Republic of), Ireland, Israel, Italy, Jordan, Kenya, Kuwait, Lebanon, Libya, Lithuania, Moldova, Norway, Oman, Uganda, Pakistan, the Philippines, Poland, Portugal, the Syrian Arab Republic, Dem. People's Rep. of Korea, Slovakia, the Czech Rep., Romania, the United Kingdom, Singapore, Sweden, Tanzania, Turkey, Viet Nam and Zimbabwe, earth stations operating in the Earth exploration-satellite service in the frequency band 25.5-27 GHz shall not claim protection from, or constrain the use and deployment of, stations of the fixed and mobile services. (WRC-15)
- **5.536C** In Algeria, Saudi Arabia, Bahrain, Botswana, Brazil, Cameroon, Comoros, Cuba, Djibouti, Egypt, United Arab Emirates, Estonia, Finland, Iran (Islamic Republic of), Israel, Jordan, Kenya, **Kuwait**, Lithuania, Malaysia, Morocco, Nigeria, Oman, Qatar, Syrian Arab Republic, Somalia, Sudan, South Sudan, Tanzania, Tunisia, Uruguay, Zambia and Zimbabwe, earth stations operating in the space research service in the band 25.5-27 GHz shall not claim protection from, or constrain the use and deployment of, stations of the fixed and mobile services. (WRC-12)
- **5.537** Space services using non-geostationary satellites operating in the inter-satellite service in the band 27-27.5 GHz are exempt from the provisions of No. **22.2**.
- **5.537A** In Bhutan, Cameroon, Korea (Rep. of), the Russian Federation, India, Indonesia, Iran (Islamic Republic of), Iraq, Japan, Kazakhstan, Malaysia, Maldives, Mongolia, Myanmar, Uzbekistan, Pakistan, the Philippines, Kyrgyzstan, the Dem. People's Rep. of Korea, Sudan, Sri Lanka, Thailand and Viet Nam, the allocation to the fixed service in the band 27.9-28.2 GHz may also be used by high altitude platform stations (HAPS) within the territory of these countries. Such use of 300 MHz of the fixed-service allocation by HAPS



in the above countries is further limited to operation in the HAPS-to-ground direction and shall not cause harmful interference to, nor claim protection from, other types of fixed-service systems or other co-primary services. Furthermore, the development of these other services shall not be constrained by HAPS. See Resolution 145 (Rev.WRC-12). (WRC-12)

- **5.538** Additional allocation: the bands 27.500-27.501 GHz and 29.999-30.000 GHz are also allocated to the fixed-satellite service (space-to-Earth) on a primary basis for the beacon transmissions intended for up-link power control. Such space-to-Earth transmissions shall not exceed an equivalent isotropically radiated power (e.i.r.p.) of \Box 10 dBW in the direction of adjacent satellites on the geostationary-satellite orbit. (WRC-07)
- **5.539** The band 27.5-30 GHz may be used by the fixed-satellite service (Earth-to-space) for the provision of feeder links for the broadcasting-satellite service.
- **5.540** Additional allocation: the band 27.501-29.999 GHz is also allocated to the fixed-satellite service (space-to-Earth) on a secondary basis for beacon transmissions intended for up-link power control.
- **5.541** In the band 28.5-30 GHz, the earth exploration-satellite service is limited to the transfer of data between stations and not to the primary collection of information by means of active or passive sensors.
- 5.541A Feeder links of non-geostationary networks in the mobile-satellite service and geostationary networks in the fixed-satellite service operating in the band 29.1-29.5 GHz (Earth-to-space) shall employ uplink adaptive power control or other methods of fade compensation, such that the earth station transmissions shall be conducted at the power level required to meet the desired link performance while reducing the level of mutual interference between both networks. These methods shall apply to networks for which Appendix 4 coordination information is considered as having been received by the Bureau after 17 May 1996 and until they are changed by a future competent world radiocommunication conference. Administrations submitting Appendix 4 information for coordination before this date are encouraged to utilize these techniques to the extent practicable. (WRC-2000)
- 5.542 Additional allocation: in Algeria, Saudi Arabia, Bahrain, Brunei Darussalam, Cameroon, China, Congo (Rep. of the), Egypt, the United Arab Emirates, Eritrea, Ethiopia, Guinea, India, Iran (Islamic Republic of), Iraq, Japan, Jordan, Kuwait, Lebanon, Malaysia, Mali, Morocco, Mauritania, Nepal, Oman, Pakistan, Philippines, Qatar, the Syrian Arab Republic, the Dem. People's Rep. of Korea, Somalia, Sudan, South Sudan, Sri Lanka and Chad, the band 29.5-31 GHz is also allocated to the fixed and mobile services on a secondary basis. The power limits specified in Nos. 21.3 and 21.5 shall apply. (WRC-12)
- **5.543** The band 29.95-30 GHz may be used for space-to-space links in the Earth exploration-satellite service for telemetry, tracking, and control purposes, on a secondary basis.
- **5.543A** In Bhutan, Cameroon, Korea (Rep. of), the Russian Federation, India, Indonesia, Iran (Islamic Republic of), Iraq, Japan, Kazakhstan, Malaysia, Maldives, Mongolia, Myanmar, Uzbekistan, Pakistan, the Philippines, Kyrgyzstan, the Dem. People's Rep. of Korea, Sudan, Sri Lanka, Thailand and Viet Nam, the allocation to the fixed service in the frequency band 31-31.3 GHz may also be used by systems using high



altitude platform stations (HAPS) in the ground-to-HAPS direction. The use of the frequency band 31-31.3 GHz by systems using HAPS is limited to the territory of the countries listed above and shall not cause harmful interference to, nor claim protection from, other types of fixed-service systems, systems in the mobile service and systems operated under No. **5.545**. Furthermore, the development of these services shall not be constrained by HAPS. Systems using HAPS in the frequency band 31-31.3 GHz shall not cause harmful interference to the radio astronomy service having a primary allocation in the frequency band 31.3-31.8 GHz, taking into account the protection criterion as given in the most recent version of Recommendation ITU-R RA.769. In order to ensure the protection of satellite passive services, the level of unwanted power density into a HAPS ground station antenna in the frequency band 31.3-31.8 GHz shall be limited to -106 dB(W/MHz) under clear-sky conditions, and may be increased up to -100 dB(W/MHz) under rainy conditions to mitigate fading due to rain, provided the effective impact on the passive satellite does not exceed the impact under clear-sky conditions. See Resolution **145 (Rev.WRC-12)**. (WRC-15)

- **5.544** In the band 31-31.3 GHz the power flux-density limits specified in Article **21**, Table **21-4** shall apply to the space research service.
- **5.545** Different category of service: in Armenia, Georgia, Kyrgyzstan, Tajikistan and Turkmenistan, the allocation of the band 31-31.3 GHz to the space research service is on a primary basis (see No. **5.33**). (WRC-12)
- 5.546 Different category of service: in Saudi Arabia, Armenia, Azerbaijan, Belarus, Egypt, the United Arab Emirates, Spain, Estonia, the Russian Federation, Georgia, Hungary, Iran (Islamic Republic of), Israel, Jordan, Lebanon, Moldova, Mongolia, Oman, Uzbekistan, Poland, the Syrian Arab Republic, Kyrgyzstan, Romania, the United Kingdom, South Africa, Tajikistan, Turkmenistan and Turkey, the allocation of the band 31.5-31.8 GHz to the fixed and mobile, except aeronautical mobile, services is on a primary basis (see No. 5.33). (WRC-12)
- 5.547 The bands 31.8-33.4 GHz, 37-40 GHz, 40.5-43.5 GHz, 51.4-52.6 GHz, 55.78-59 GHz and 64-66 GHz are available for high-density applications in the fixed service (see Resolution 75 (WRC-2000)*). Administrations should take this into account when considering regulatory provisions in relation to these bands. Because of the potential deployment of high-density applications in the fixed-satellite service in the bands 39.5-40 GHz and 40.5-42 GHz (see No. 5.516B), administrations should further take into account potential constraints to high-density applications in the fixed service, as appropriate. (WRC-07)
- **5.547A** Administrations should take practical measures to minimize the potential interference between stations in the fixed service and airborne stations in the radionavigation service in the 31.8-33.4 GHz band, taking into account the operational needs of the airborne radar systems. (WRC-2000)
- **5.547B** Alternative allocation: in the United States, the band 31.8-32 GHz is allocated to the radionavigation and space research (deep space) (space-to-Earth) services on a primary basis. (WRC-97)
- **5.547C** Alternative allocation: in the United States, the band 32-32.3 GHz is allocated to the radionavigation and space research (deep space) (space-to-Earth) services on a primary basis. (WRC-03)



5.547D Alternative allocation: in the United States, the band 32.3-33 GHz is allocated to the intersatellite and radionavigation services on a primary basis. (WRC-97)

5.547E Alternative allocation: in the United States, the band 33-33.4 GHz is allocated to the radionavigation service on a primary basis. (WRC-97)

5.548 In designing systems for the inter-satellite service in the band 32.3-33 GHz, for the radionavigation service in the band 32-33 GHz, and for the space research service (deep space) in the band 31.8-32.3 GHz, administrations shall take all necessary measures to prevent harmful interference between these services, bearing in mind the safety aspects of the radionavigation service (see Recommendation 707). (WRC-03)

5.549 Additional allocation: in Saudi Arabia, Bahrain, Bangladesh, Egypt, the United Arab Emirates, Gabon, Indonesia, Iran (Islamic Republic of), Iraq, Israel, Jordan, Kuwait, Lebanon, Libya, Malaysia, Mali, Morocco, Mauritania, Nepal, Nigeria, Oman, Pakistan, the Philippines, Qatar, the Syrian Arab Republic, the Dem. Rep. of the Congo, Singapore, Somalia, Sudan, South Sudan, Sri Lanka, Togo, Tunisia and Yemen, the band 33.4-36 GHz is also allocated to the fixed and mobile services on a primary basis. (WRC-12)

5.549A In the band 35.5-36.0 GHz, the mean power flux-density at the Earth's surface, generated by any spaceborne sensor in the Earth exploration-satellite service (active) or space research service (active), for any angle greater than 0.8° from the beam centre shall not exceed $-73.3 \, dB(W/m^2)$ in this band. (WRC-03)

5.550 *Different category of service:* in Armenia, Azerbaijan, Belarus, the Russian Federation, Georgia, Kyrgyzstan, Tajikistan and Turkmenistan, the allocation of the band 34.7-35.2 GHz to the space research service is on a primary basis (see No. **5.33**). (WRC-12)

5.550A For sharing of the band 36-37 GHz between the Earth exploration-satellite (passive) service and the fixed and mobile services, Resolution **752** (WRC-07) shall apply. (WRC-07)

5.551 (SUP - WRC-97)

5.551A (SUP - WRC-03)

5.551AA (SUP - WRC-03)

5.551B (SUP - WRC-2000)

5.551C (SUP - WRC-2000)

5.551D (SUP - WRC-2000)

5.551E (SUP - WRC-2000)



5.551F Different category of service: in Japan, the allocation of the band 41.5-42.5 GHz to the mobile service is on a primary basis (see No. **5.33**). (WRC-97)

5.551G (SUP - WRC-03)

5.551H The equivalent power flux-density (epfd) produced in the frequency band 42.5-43.5 GHz by all space stations in any non-geostationary-satellite system in the fixed-satellite service (space-to-Earth), or in the broadcasting-satellite service operating in the frequency band 42-42.5 GHz, shall not exceed the following values at the site of any radio astronomy station for more than 2% of the time:

 $-230 \text{ dB}(\text{W/m}^2)$ in 1 GHz and $-246 \text{ dB}(\text{W/m}^2)$ in any 500 kHz of the frequency band 42.5-43.5 GHz at the site of any radio astronomy station registered as a single-dish telescope; and

-209 dB(W/m²) in any 500 kHz of the frequency band 42.5-43.5 GHz at the site of any radio astronomy station registered as a very long baseline interferometry station.

These epfd values shall be evaluated using the methodology given in Recommendation ITU-R S.1586-1 and the reference antenna pattern and the maximum gain of an antenna in the radio astronomy service given in Recommendation ITU-R RA.1631-0 and shall apply over the whole sky and for elevation angles higher than the minimum operating angle θ_{min} of the radiotelescope (for which a default value of 5° should be adopted in the absence of notified information).

These values shall apply at any radio astronomy station that either:

- was in operation prior to 5 July 2003 and has been notified to the Bureau before
 4 January 2004; or
- was notified before the date of receipt of the complete Appendix 4 information for coordination or notification, as appropriate, for the space station to which the limits apply.

Other radio astronomy stations notified after these dates may seek an agreement with administrations that have authorized the space stations. In Region 2, Resolution **743** (WRC-03) shall apply. The limits in this footnote may be exceeded at the site of a radio astronomy station of any country whose administration so agreed. (WRC-15)

5.551I The power flux-density in the band 42.5-43.5 GHz produced by any geostationary space station in the fixed-satellite service (space-to-Earth), or the broadcasting-satellite service operating in the 42-42.5 GHz band, shall not exceed the following values at the site of any radio astronomy station:

- -137 dB(W/m²) in 1 GHz and -153 dB(W/m²) in any 500 kHz of the 42.5-43.5 GHz band at the site of any radio astronomy station registered as a single-dish telescope; and
- $-116 \text{ dB}(\text{W/m}^2)$ in any 500 kHz of the 42.5-43.5 GHz band at the site of any radio astronomy station registered as a very long baseline interferometry station.



These values shall apply at the site of any radio astronomy station that either:

- was in operation prior to 5 July 2003 and has been notified to the Bureau before
 4 January 2004; or
- was notified before the date of receipt of the complete Appendix 4 information for coordination or notification, as appropriate, for the space station to which the limits apply.

Other radio astronomy stations notified after these dates may seek an agreement with administrations that have authorized the space stations. In Region 2, Resolution **743** (WRC-**03**) shall apply. The limits in this footnote may be exceeded at the site of a radio astronomy station of any country whose administration so agreed. (WRC-**03**)

- 5.552 The allocation of the spectrum for the fixed-satellite service in the bands 42.5-43.5 GHz and 47.2-50.2 GHz for Earth-to-space transmission is greater than that in the band 37.5-39.5 GHz for space-to-Earth transmission in order to accommodate feeder links to broadcasting satellites. Administrations are urged to take all practicable steps to reserve the band 47.2-49.2 GHz for feeder links for the broadcasting-satellite service operating in the band 40.5-42.5 GHz.
- **5.552A** The allocation to the fixed service in the bands 47.2-47.5 GHz and 47.9-48.2 GHz is designated for use by high altitude platform stations. The use of the bands 47.2-47.5 GHz and 47.9-48.2 GHz is subject to the provisions of Resolution **122** (**Rev.WRC-07**). (WRC-07)
- 5.553 In the bands 43.5-47 GHz and 66-71 GHz, stations in the land mobile service may be operated subject to not causing harmful interference to the space radiocommunication services to which these bands are allocated (see No. 5.43). (WRC-2000)
- 5.554 In the bands 43.5-47 GHz, 66-71 GHz, 95-100 GHz, 123-130 GHz, 191.8-200 GHz and 252-265 GHz, satellite links connecting land stations at specified fixed points are also authorized when used in conjunction with the mobile-satellite service or the radionavigation-satellite service. (WRC-2000)
- **5.554A** The use of the bands 47.5-47.9 GHz, 48.2-48.54 GHz and 49.44-50.2 GHz by the fixed-satellite service (space-to-Earth) is limited to geostationary satellites. (WRC-03)
- **5.555** Additional allocation: the band 48.94-49.04 GHz is also allocated to the radio astronomy service on a primary basis. (WRC-2000)
- **5.555A** (SUP WRC-03)
- **5.555B** The power flux-density in the band 48.94-49.04 GHz produced by any geostationary space station in the fixed-satellite service (space-to-Earth) operating in the bands 48.2-48.54 GHz and 49.44-50.2 GHz shall not exceed -151.8 dB(W/m²) in any 500 kHz band at the site of any radio astronomy station. (WRC-03)



- 5.556 In the bands 51.4-54.25 GHz, 58.2-59 GHz and 64-65 GHz, radio astronomy observations may be carried out under national arrangements. (WRC-2000)
- **5.556A** Use of the bands 54.25-56.9 GHz, 57-58.2 GHz and 59-59.3 GHz by the inter-satellite service is limited to satellites in the geostationary-satellite orbit. The single-entry power flux-density at all altitudes from 0 km to 1 000 km above the Earth's surface produced by a station in the inter-satellite service, for all conditions and for all methods of modulation, shall not exceed $-147 \text{ dB}(\text{W}/(\text{m}^2 \square 100 \text{ MHz}))$ for all angles of arrival. (WRC-97)
- **5.556B** Additional allocation: in Japan, the band 54.25-55.78 GHz is also allocated to the mobile service on a primary basis for low-density use. (WRC-97)
- **5.557** Additional allocation: in Japan, the band 55.78-58.2 GHz is also allocated to the radiolocation service on a primary basis. (WRC-97)
- **5.557A** In the band 55.78-56.26 GHz, in order to protect stations in the Earth exploration-satellite service (passive), the maximum power density delivered by a transmitter to the antenna of a fixed service station is limited to -26 dB(W/MHz). (WRC-2000)
- 5.558 In the bands 55.78-58.2 GHz, 59-64 GHz, 66-71 GHz, 122.25-123 GHz, 130-134 GHz, 167-174.8 GHz and 191.8-200 GHz, stations in the aeronautical mobile service may be operated subject to not causing harmful interference to the inter-satellite service (see No. 5.43). (WRC-2000)
- **5.558A** Use of the band 56.9-57 GHz by inter-satellite systems is limited to links between satellites in geostationary-satellite orbit and to transmissions from non-geostationary satellites in high-Earth orbit to those in low-Earth orbit. For links between satellites in the geostationary-satellite orbit, the single entry power flux-density at all altitudes from 0 km to 1 000 km above the Earth's surface, for all conditions and for all methods of modulation, shall not exceed -147 dB (W/(m² \square 100 MHz)) for all angles of arrival. (WRC-97)
- **5.559** In the band 59-64 GHz, airborne radars in the radiolocation service may be operated subject to not causing harmful interference to the inter-satellite service (see No. **5.43**). (WRC-2000)
- **5.559A** (SUP WRC-07)
- **5.559B** The use of the frequency band 77.5-78 GHz by the radiolocation service shall be limited to short-range radar for ground-based applications, including automotive radars. The technical characteristics of these radars are provided in the most recent version of Recommendation ITU-R M.2057. The provisions of No. **4.10** do not apply. (WRC-15)
- **5.560** In the band 78-79 GHz radars located on space stations may be operated on a primary basis in the Earth exploration-satellite service and in the space research service.
- **5.561** In the band 74-76 GHz, stations in the fixed, mobile and broadcasting services shall not cause harmful interference to stations of the fixed-satellite service or stations of the broadcasting-satellite service



operating in accordance with the decisions of the appropriate frequency assignment planning conference for the broadcasting-satellite service. (WRC-2000)

- **5.561A** The 81-81.5 GHz band is also allocated to the amateur and amateur-satellite services on a secondary basis. (WRC-2000)
- **5.561B** In Japan, use of the band 84-86 GHz, by the fixed-satellite service (Earth-to-space) is limited to feeder links in the broadcasting-satellite service using the geostationary-satellite orbit. (WRC-2000)
- **5.562** The use of the band 94-94.1 GHz by the Earth exploration-satellite (active) and space research (active) services is limited to spaceborne cloud radars. (WRC-97)
- 5.562A In the bands 94-94.1 GHz and 130-134 GHz, transmissions from space stations of the Earth exploration-satellite service (active) that are directed into the main beam of a radio astronomy antenna have the potential to damage some radio astronomy receivers. Space agencies operating the transmitters and the radio astronomy stations concerned should mutually plan their operations so as to avoid such occurrences to the maximum extent possible. (WRC-2000)
- **5.562B** In the bands 105-109.5 GHz, 111.8-114.25 GHz, 155.5-158.5 GHz and 217-226 GHz, the use of this allocation is limited to space-based radio astronomy only. (WRC-2000)
- **5.562C** Use of the band 116-122.25 GHz by the inter-satellite service is limited to satellites in the geostationary-satellite orbit. The single-entry power flux-density produced by a station in the inter-satellite service, for all conditions and for all methods of modulation, at all altitudes from 0 km to 1 000 km above the Earth's surface and in the vicinity of all geostationary orbital positions occupied by passive sensors, shall not exceed $-148 \text{ dB } (\text{W}/(\text{m}^2 \cdot \text{MHz}))$ for all angles of arrival. (WRC-2000)
- **5.562D** Additional allocation: In Korea (Rep. of), the frequency bands 128-130 GHz, 171-171.6 GHz, 172.2-172.8 GHz and 173.3-174 GHz are also allocated to the radio astronomy service on a primary basis. Radio astronomy stations in Korea (Rep. of) operating in the frequency bands referred to in this footnote shall not claim protection from, or constrain the use and development of, services in other countries operating in accordance with the Radio Regulations. (WRC-15)
- **5.562E** The allocation to the Earth exploration-satellite service (active) is limited to the band 133.5-134 GHz. (WRC-2000)
- **5.562F** In the band 155.5-158.5 GHz, the allocation to the Earth exploration-satellite (passive) and space research (passive) services shall terminate on 1 January 2018. (WRC-2000)
- 5.562G The date of entry into force of the allocation to the fixed and mobile services in the band 155.5-158.5 GHz shall be 1 January 2018. (WRC-2000)



5.562H Use of the bands 174.8-182 GHz and 185-190 GHz by the inter-satellite service is limited to satellites in the geostationary-satellite orbit. The single-entry power flux-density produced by a station in the inter-satellite service, for all conditions and for all methods of modulation, at all altitudes from 0 to 1 000 km above the Earth's surface and in the vicinity of all geostationary orbital positions occupied by passive sensors, shall not exceed \Box 144 dB(W/(m² · MHz)) for all angles of arrival. (WRC-2000)

5.563 (SUP - WRC-03)

5.563A In the bands 200-209 GHz, 235-238 GHz, 250-252 GHz and 265-275 GHz, ground-based passive atmospheric sensing is carried out to monitor atmospheric constituents. (WRC-2000)

5.563B The band 237.9-238 GHz is also allocated to the Earth exploration-satellite service (active) and the space research service (active) for spaceborne cloud radars only. (WRC-2000)

5.564 (SUP - WRC-2000)

5.565 The following frequency bands in the range 275-1 000 GHz are identified for use by administrations for passive service applications:


- radio astronomy service: 275-323 GHz, 327-371 GHz, 388-424 GHz, 426-442 GHz,
 453-510 GHz, 623-711 GHz, 795-909 GHz and 926-945 GHz;
- Earth exploration-satellite service (passive) and space research service (passive): 275-286 GHz, 296-306 GHz, 313-356 GHz, 361-365 GHz, 369-392 GHz, 397-399 GHz, 409-411 GHz, 416-434 GHz, 439-467 GHz, 477-502 GHz, 523-527 GHz, 538-581 GHz, 611-630 GHz, 634-654 GHz, 657-692 GHz, 713-718 GHz, 729-733 GHz, 750-754 GHz, 771-776 GHz, 823-846 GHz, 850-854 GHz, 857-862 GHz, 866-882 GHz, 905-928 GHz, 951-956 GHz, 968-973 GHz and 985-990 GHz.

The use of the range 275-1 000 GHz by the passive services does not preclude use of this range by active services. Administrations wishing to make frequencies in the 275-1 000 GHz range available for active service applications are urged to take all practicable steps to protect these passive services from harmful interference until the date when the Table of Frequency Allocations is established in the abovementioned 275-1 000 GHz frequency range.

All frequencies in the range 1 000-3 000 GHz may be used by both active and passive services. (WRC-12)



USEFUL ABBREVIATION





ACLR Adjacent Channel Leakage Ratio ACP Adjacent Channel Power ACRR Adjacent Channel Rejection Ratio ADS Automatic Dependant Surveillance (Aeronautical) Aer Mob (OR) Aeronautical Radiocommunication Aer Mob (R) Aeronautical Mobile (off route) Aer Nav Aeronautical Radionavigation **AES Aircraft Earth Stations** AF Air Forces AFA Adaptive Frequency Agility AGA Air-Ground-Air AIS "Automatic Identification and Surveillance System" or "Universal shipborne Automatic Identification System" ALD Assistive Listening Devices AM Amplitude Modulation AMS(R)S Aeronautical Mobile-Satellite (Route) Service ASDE Airport Surface Detection Equipment ATIS Automatic Transmitter Identification System ATPC Automatic Transmit Power Control BBDR Broad Band Disaster Relief BC Broadcasting BEM Block Edge Mask BFWA Broadband Fixed Wireless Access BMA Building Material Analysis BSS Broadcasting Satellite Service BTS Base Transceiver Station **BWA Broadband Wireless Access** CB Citizen's Band CDMA Code Division Multiple Access CEPT European Conference of Postal and Telecommunications Administrations CGC Complementary Ground Component **COM** Communication CT Cordless Telephone DA2GC Direct Air-to-Ground Communications CW Continuous Waves DAA Detect and Avoid DAB Digital Audio Broadcasting dB decibel dBd antenna gain in decibels relative to a dipole antenna dBi antenna gain in decibels relative to an isotropic antenna dBm dB relative to the power of 1 mW dBW dB relative to the power of 1 W DC Duty Cycle DEC Decision

DME Distance Measuring Equipment DMO Direct Mode Operation (PMR)

DECT Digital Enhanced Cordless Telecommunications

D-GPS Differential Global Positioning System
DL Down Link (Base station to Mobile station)



DMR Digital Mobile Radio DRM Digital Radio Mondiale DRS Digital Radio System DSC Digital Selective Calling DSRR Digital Short-Range Radio DSSS Direct Sequence Spread Spectrum **DVB** Digital Video Broadcasting DVB-T Digital Video Broadcasting - Terrestrial DVB-H Digital Video Broadcasting - Handheld EAS Electronic Article Surveillance ECA European Common Allocation ECC Electronic Communications Committee ECC/DEC Decision from the ECC ECC/REC Recommendation from the ECC ECO European Communications Office EESS Earth Exploration-Satellite Service EGSM Extended Global System for Mobile Communications EIRP or e.i.r.p. Equivalent Isotropically Radiated Power **ELT Emergency Locator Transmitter EMC** Electromagnetic Compatibility EN European Standard (Telecommunications series) ENG/OB Electronic News Gathering / Outside Broadcasting EPIRBs Emergency Position Indicating Radio Beacon **ERC** European Radiocommunications Committee ERC/DEC Decision from the ERC ERC/REC Recommendation from the ERC ERMES Enhanced Radio Messaging System **ERO** European Radiocommunications Office ERP or e.r.p. Effective Radiated Power ERPEP Effective Radiated Peak Envelope Power ESV Earth Stations on-board Vessels ETSI European Telecommunications Standards Institute **EU European Union** FB Base station (in a mobile radio system) FHSS Frequency Hopping Spread Spectrum FM Frequency Modulation FMCW Frequency Modulated Continuous Wave FOCA Federal Office of Civil Aviation FHSS Frequency Hopping Spread Spectrum FS Fixed Service FSS Fixed-Satellite Service FWA Fixed Wireless Access GALILEO European Global Navigation Satellite System **GBAS** Ground Based Augmentation System GBSAR Ground Based Synthetic Aperture Radar GBR Ground Based Radar GLONASS Global Orbiting Navigation Satellite System (Globalnaya Navigatsionnaya Sputnikovaya Sistema)



GMDSS Global Maritime Distress and Safety System GNSS Global Navigation Satellite System **GNSS** Pseudolites Global Navigation Satellite System Pseudolites **GPR** Ground Probing Radar **GPS** Global Positioning System GSM Global System for Mobile Communications GSM 1800 Global System for Mobile Communications at 1800 MHz GSM 900 Global System for Mobile Communications at 900 MHz GSMOBA Global System for Mobile Communications On Board Aircraft GSMOBV Global System for Mobile Communications On Board Vessels GSM-R Global System for Mobile Communications on Railways GSO ESOMPs Earth Stations On Mobile Platforms (geostationary FSS systems) HAPS High Altitude Platform Station HDFS High Density applications in the Fixed Service **HEST High EIRP Satellite Terminal** HIPERLAN High Performance Radio Local Area Network HRPD High Rate Packet Data IALA International Association Of Lighthouse Authorities ICAO International Civil Aviation Organisation IEEE Institute of Electrical and Electronics Engineers **ILS** Instrument Landing Systems IMT International Mobile Telecommunications IMT-2000 International Mobile Telecommunications-2000 ISM Industrial, Scientific and Medical Applications **ITS** Intelligent Transport Systems ITU International Telecommunication Union JTIDS Joint Tactical Information and Distribution System LAN Local Area Network LBT Listen Before Talk, Listen Before Transmit LEO Low Earth Orbit Links Radio Connections LPD Low Power Device LP GSM Low Power Global System for Mobile Communications LPR Level Probing Radar LRR Long Range Radar LTE Long Term Evolution Mar Mob Maritime Mobile MAC Medium Access Control MFCN Mobile/Fixed Communications Networks MEDS Medical Data Service Systems MIDS Multifunctional Information Distribution System Misc. applic. Miscellaneous applications ML Mobile station (in a mobile radio system) MLS Microwave Landing System mmwFS millimetre wave applications in the Fixed Service MP-MP Multipoint to Multipoint MSI Maritime Safety Information



MSS Mobile-Satellite Service

MWS Multimedia Wireless System

NAVTEX Narrow-band direct-printing telegraphy system for transmission of navigational and meteorological warnings and urgent information to ships

NCU Network Control Unit

NDB Non Directional Radio Beacon

NGSO Non Geostationary Satellite Orbit

NGSO ESOMPs Land and Maritime Earth Stations On Mobile Platforms (ESOMPs) operating with NonGeostationary FSS systems.

NIB Non Interference Basis (in connection with frequency assignment)

NINPB Non Interference Non Protected Basis (in connection with frequency assignment)

NMT Nordic Mobile Telephone

NPB Non Protected Basis (in connection with frequency assignment)

NP2M Narrowband Point to Multipoint system

OB Outside Broadcasting

OBTS On Board Transceiver Station

OFDM Orthogonal Frequency Division Multiplexing

PAMR Public Access Mobile Radio

PLB Personal Locator Beacon

PLC Powerline Communications

P-MP Point to Multipoint

PMR Private (Professional) Mobile Radio

PPDR Public Protection and Disaster Relief

Primary Where a band is indicated as allocated to more than one service and the name of the service is printed in "capitals" (example: FIXED) these are called "primary" services. Within a band, primary services shall have prior choice of frequencies. Where a band is indicated in a footnote of the Table as allocated to a service "on a primary basis" in an area smaller than a Region, or in a particular country, this is a primary service only in that area or country.

P-P Point to Point

ppm parts per million

PRF Pulse Repetition Frequency

PSD Power Spectral Density

R Tags Radio Tags

R&TTE Radio and Telecommunications Terminal Equipment

RA Radio Astronomy

RAS Radio Astronomy Service

RBW Resolution Bandwidth

REC Recommendation

RF Radio frequency

RFID Radio Frequency Identification

RLAN Radio Local Area Networks

RNSS Radionavigation Satellite Service

RR Radio Regulations

RSBN Radiolocation Systems for Short Range Navigation

RSU Road Site Units

RTE Radar Target Enhancer

RTPC Remote Transmit Power Control

RTTT Road Transport and Traffic Telematics



RX Receiver (Receiving frequency)

SAB Service Ancillary to Broadcasting

SAR Search and Rescue

SARSAT Search and Rescue Satellite

SDL Supplementary Down Link

S-DAB Satellite Digital Audio Broadcasting

Secondary "Where a band is indicated as allocated to more than one service and the name of the service is printed in "normal characters" (example: Fixed) these are called "secondary services".

Stations of a secondary service:

- shall not cause harmful interference to stations of primary services to which the-frequencies are already assigned or to which stations may be assigned at a later date.
- cannot claim protection from harmful interference from stations of a primary service to which frequencies are already assigned or may be assigned at a later date.
- can claim protection, however from harmful interference from stations of the same or other secondary service(s) to which frequencies may be assigned at a later date.

Where a band is indicated in a footnote of the table as allocated to a service "on a secondary basis "in an area smaller than a Region, or in a particular country, this is a secondary service."

SF-CW Radar Stepped Frequency CW Radar

SIT/SUT Satellite Interactive Terminal / Satellite User Terminal

SNG Satellite News Gathering

SOLAS Safety of Life at Sea

SPA Self Provided Applications

S-PCS Satellite Personal Communication System

SRD(s) Short Range Device(s)

SRR Short Range Radars

SS Spread Spectrum

SSR Secondary Surveillance Radar

TACAN Tactical Air Navigation

TACS Total Access Communications System

TAPS TETRA Advanced Packet Service

T-DAB Terrestrial Digital Audio Broadcasting

TETRA Trans European Trunked Radio System, Terrestrial Trunked Radio

TETRAPOL Digital PMR technology

TLPR Tank Level Probing Radar

TRA-ECS Terrestrial radio applications capable of providing electronic communications services

TTT Transport and Traffic Telematics

TV Television

TX Transmitter (Transmitting frequency)

UAV Unmanned Aerial Vehicle

UL Up Link (Mobile station to Base station)

UMTS Universal Mobile Telecommunication System

UNO United Nations Organisation

UWB Ultra Wide Band

VBW Video BandWidth

VLBI Very Long Baseline Interferometry

VOR VHF Omnidirectional Radio Range



v-BS Vessel Base Station
v-MS Vessel Mobile Station
VSAT Very Small Aperture Terminal
VSWR Voltage Standing Wave Ratio
VTS Vessel Traffic System (radar)
WAS Wireless Access Systems
WAS/RLAN Wireless Access Systems including Radio Local Area Networks
WB Wide Band
WIA Wireless Industrial Applications
WiMAX Worldwide Interoperability for Microwave Access
WLAM Wideband Low Activity Mode

WLAN Wireless Local Area Networks

WPR Wall Probing Radar
WRC World Radiocommunication Conference

WTO World Trade Organization





